

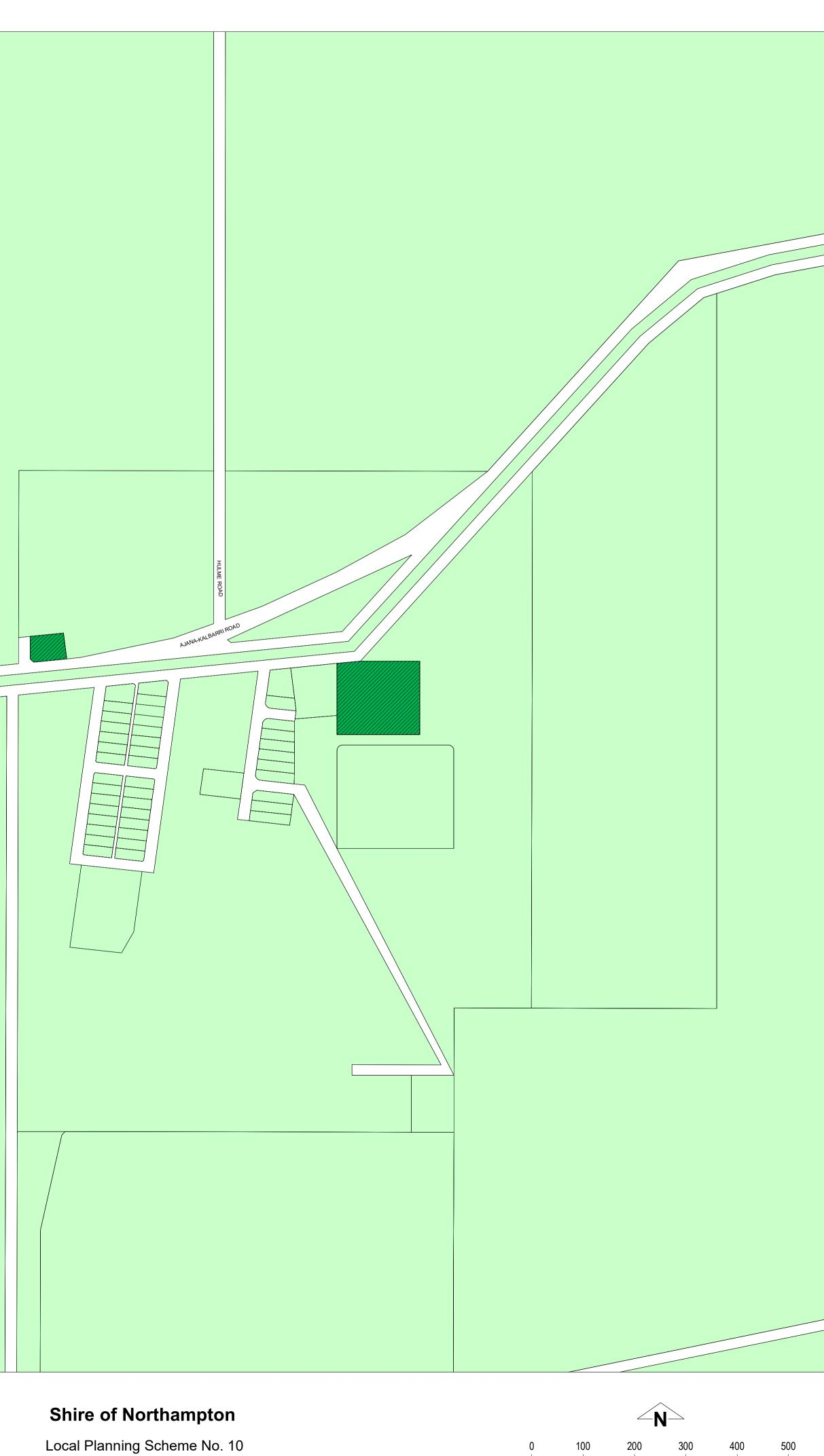
Whilst all care has been taken to accurately portray the Department of **Planning**, taken for any omission or errors in this documentation.

AJANA-KALBARRI ROAD

Consultation with the respective Local Government should be made to view a legal version of the Scheme. Please advise the Department of Planning, Lands and Heritage of any omissions or errors in the document at Spatialdata@dplh.wa.gov.au

Produced by GeoSpatial Research and Modelling, Department of Planning, Lands and Heritage.

Base Information Supplied by the Western Australian Land Information Authority, SLIP 1096-2018-1



(District Scheme)

Meters


LEGEND

LOCAL SCHEME RESERVES




/ E S//	Emerger
<u>GS</u>	Governm
	Heritage
/ <u>X</u> \$///	Infrastruc
M	Medical

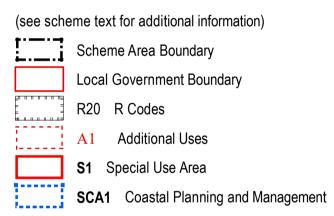
LOCAL SCHEME ZONES



Caravan, Camping and Cabin



OTHER CATEGORIES



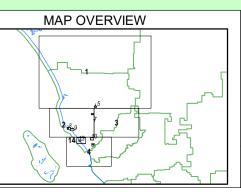
***** **MAAAA** ----

No Zone

VERSION No 1

Shire of Northampton

Local Planning Scheme No. 10 (District Scheme)



Authorised: T.Servaas Plot Date: 03 March 2020

G.Gazette: Friday, 6 January 2012

Local Planning Scheme Map No. 6 of 14 MAP: Ajaana Townsite

ency Services nment Services

ructure Services al Services

SCA6 Horrocks Development Area

SCA2 Moresby Range Landscape Protection

SCA3 Public Drinking Water Source Protection

SCA4 Town Centre Conservation

SCA5 Wastewater Treatment Plant - Buffer

Waterbodies