

This Activity Centre plan is prepared under the provisions of the City of Melville Town Planning Scheme No.6

IT IS CERTIFIED THAT THIS ACTIVITY CENTRE PLAN WAS APPROVED BY RESOLUTION OF THE WESTERN AUSTRALIAN PLANNING COMMISSION ON: 18 April 2016

Signed for and on behalf of the Western Australian Planning Co.	mmission
Migal.	_
an officer of the Commission duly authorised by the Commission	on pursuant to
Section 16 of the Planning and Development Act 2005 for that presence of:	ourpose, in the
- Aanpalin	_Witness
2014/16.	_Date

Date of Expiry: 18 April 2026

24,000

Population in

2051

12,000

Dwellings

in 2051

Canning Bridge Activity Centre Plan Key Information

Population

8.000

Population in

2031

Dwellings



Current

dwellings

Dwellings

in 2031

3,800

Current

population

1,700 Current employment





7,900 Employment in 2051

Version Cor	itrol			A	
Amendment No.	Summary of Amendment	Amendment Type	Date of approval by City of Melville	Date of approval by City of South Perth	Date of endorsement by WAPC
1	Updates from H4 review	Minor	11 December 2016	24 April 2018	19 June 2018
2	Updates from second H4 review	Minor	19 March 2019	23 April 2019	19 August 2019
3	Q1 and Q2 maximum height bonus in M10	Minor	27 November 2019	24 March 2020	14 July 2020
5	Element 22.1.10 modification	Minor	18 February 2020	24 March 2020	9 June 2020
4	Introduction of Parts 3 and 4 of R-Codes Vol. 2 and other built form changes to Q3, Q4 and Q5	Minor	21 April 2020	25 February 2020	17 May 2021

Disclaimer

This document and the information contained within has been published by the City of Melville and the City of South Perth for the purposes of public information and comment. Any representation, statement, opinion or advice expressed or implied in this publication is made in good faith and on the basis that the local authority, its employees and agents are not liable for any damage or loss whatsoever which may occur as a result of any representation, statement, opinion or advice referred to herein. Professional advice should be obtained before applying the information contained in this document to particular circumstances.

The Canning Bridge Activity Centre Plan was prepared by GHD under the direction of the Canning Bridge Activity Centre Plan Project Working Group.

City of Melville

Street Address 10 Almondbury Road, Booragoon WA 6154

Postal Address Locked Bag 1, Booragoon WA 6954

Tel 1300 635 845 | 9364 0666

Email melinfo@melville.wa.gov.au

www melvillecity.com.au

City of South Perth

Street Address Corner Sandgate Street and South Terrace, South Perth WA 6151

PAR NEW YORK OF THE

Tel 9474 0777

Email enquiries@southperth.wa.gov.au

www southperth.wa.gov.au

which is located at the junction of the Canning Highway and Kwinana Freeway.

retail and entertainment uses against the backdrop of the Swan and Canning Rivers and the adjacent open space. The CBACP area comprises land within both the City of Melville and the City of South Perth and includes a substantial area of the river.

The CBACP establishes a foundation for the future of the area including objectives and goals for its ongoing development, guidelines for the style of built form which is expected, and an implementation framework for orderly improvements to infrastructure and land over time.

This Activity Centre Plan has been prepared by the Western Australian Planning Commission, Department of Planning, City of Melville, City of South Perth, Department of Transport, Public Transport Authority and Main Roads WA as a joint initiative to progress long term planning for the Canning Bridge Activity Centre Plan area.

The following table comprises a summary of key CBACP information:

Executive Summary

The Canning Bridge Activity Centre Plan (CBACP) area is less than 8km from the Perth CBD, with direct road, public transport, walking and cycling access. This Activity Centre Plan has been prepared to provide a guide to development of the CBACP area, an area recognised as an 'activity centre' under the Western Australian Planning Commission's State Planning Policy 4.2: Activity Centres for Perth and Peel. The study area comprised the area generally considered a convenient walkable distance from the Canning Bridge bus and rail interchange

It is proposed that the CBACP area will comprise a mix of residential, civic, office,



2031

Gross dwelling

density per

hectare in 2031



Contents

Executive Summary	2
Canning Bridge Activity Centre Plan Key Information	2

Part One - Implementation Section

1.	Activity Centre Plan Area	5
2.	Activity Centre Plan Content	6
3.	Activity Centre Plan Objectives	6
	3.1 Canning Bridge Activity Centre Plan Guiding Principles	6
	3.2 Canning Bridge Activity Centre Plan Objectives	6
	3.3 Canning Bridge Activity Centre Plan Goals	7
4.	Interpretation and Scheme Relationship	8
	4.1 Implications	8
5.	Operation	10
6.	Land Use and Development	11
	6.1 Interpretations	11
	6.2 Developer Contributions	11
7.	Design Guidelines	12
8.	Interpretations	42

Legend

Mixed Use
Residential
Public Open Space

Canning Bridge Activity Centre Plan Boundary

Public Spaces -----

Kwinana Freeway ← - - - → Canning Highway ← - - - →

Manning Road **←----**Linking Pathways

Pedestrian Crossing
Landmark Building

Transport Hub

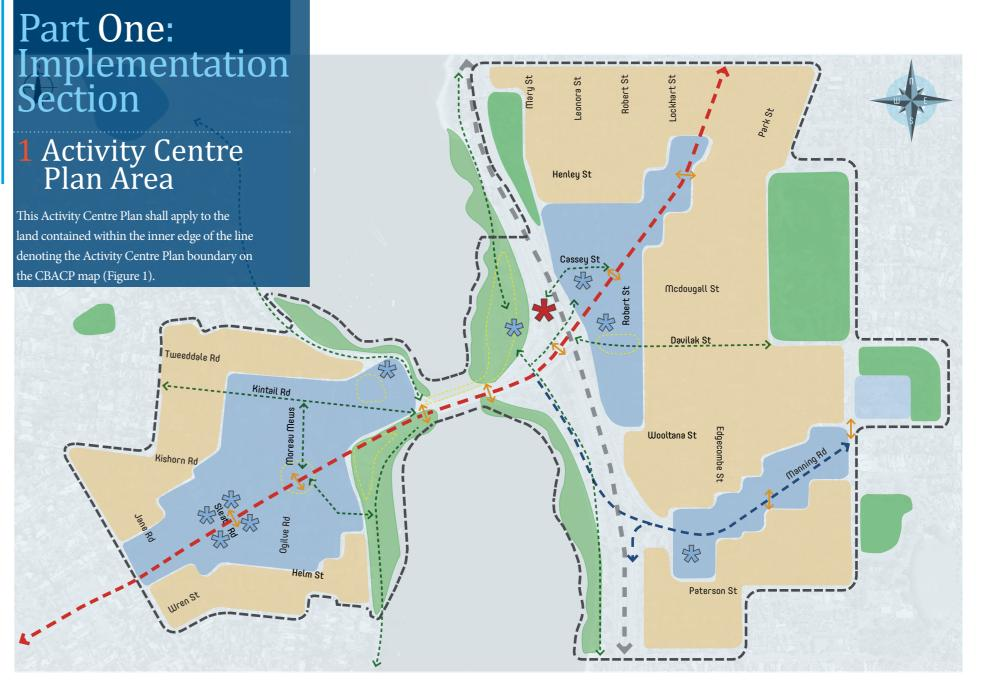


Figure 1 Canning Bridge Activity Centre Plan

2 Activity Centre Plan Content

The Canning Bridge Activity Centre Plan (CBACP) comprises;

Part One – Implementation section and

Part Two – Explanatory section

Appendices – Technical reports, plans, maps and supporting documents.

Part One includes only the Activity Centre Plan map and design guidelines.

Part Two of the CBACP is used as a reference guide that provides the background, design basis and intent of the CBACP to support the implementation of Part One.



Canning Bridge Activity Centre Plan Quarters

3 Activity Centre Plan Objectives

The CBACP has been prepared based on the Guiding Principles, Objectives and Goals identified in this Section.

3.1 Canning Bridge Activity Centre Plan Guiding Principles

The CBACP is guided first and foremost by the Canning Bridge Precinct Vision Statement:

'The Canning Bridge area will evolve to become a unique, vibrant, creative community centred on the integrated transport node of the Canning Bridge rail station. The area will be recognised by its unique location, its integrated mix of office, retail, residential, recreational and cultural uses that create areas of excitement, the promotion of its local heritage and as a pedestrian friendly enclave that integrates with the regional transport networks while enhancing the natural attractions of the Swan and Canning Rivers'

3.2 Canning Bridge Activity Centre Plan Objectives

State Planning Policy 4.2: Activity Centres for Perth and Peel (SPP 4.2) provides a clear indication of the objectives for activity centres. Those policy objectives have been adapted for the CBACP and are underpinned by specific goals which set the benchmark for the CBACP area.

The CBACP area objectives are:

- 1. Meet district levels of community need and enable employment, goods and services to be accessed efficiently and equitably by the community.
- 2. Support the activity centre hierarchy as part of a long-term and integrated approach to the development of economic and social infrastructure.

- 3. Support a wide range of retail and commercial premises and promote a competitive retail and commercial market.
- 4. Increase the range of employment within the CBACP area and contribute to the achievement of sub-regional employment self-sufficiency targets
- 5. Increase the density and diversity of housing in and around the CBACP to improve land efficiency, housing variety and affordability and support the facilities in the area.
- 6. Ensure the CBACP area provides sufficient development intensity and land use mix to support and increase high frequency public transport.
- 7. Maximise access to and through the CBACP area by walking, cycling and public transport while reducing private car trips.
- 8. Plan development in the CBACP area around a legible street network and quality public spaces.
- 9. Concentrate activities, particularly those that generate steady pedestrian activation, within the CBACP area.

3.3 Canning Bridge Activity Centre Plan Goals

The following goals communicate the expectations for the CBACP area. They support the Guiding Principles and Objectives of the CBACP by providing a basis for assessing the success of the CBACP over time and present the broad intent for the CBACP area.

Consultation

G1 The community continues to be involved in implementation for the CBACP area, through online information and local news. Specific planning applications will be communicated to affected landowners, and the City of Melville and the City of South Perth will have a combined Design Advisory

Group which will include representatives from each Council that consider the quality and contribution of all new development.

Place activation

- **G2** The local character, function and strength of each unique 'Quarter' (see Section 7) will be built upon in the implementation of the CBACP. Local events, such as fresh produce and hawkers markets and concerts, will be encouraged and enabled and the CBACP area will be known as a place to work, live and visit.
- **G3** Q6 will be a vibrant hub for passengers moving freely and safely between transport types and enjoying the adjacent parklands and river front. The journey to and from Q6 will be comfortable and memorable.

Built Form

- **G4** The CBACP area will be a demonstration of quality architecture with a strong focus on built form and public space interaction, providing multiple accommodation, commercial and employment opportunities.
- **G5** The CBACP area will be welcoming to all members of the community and will provide a range of accommodation and recreation options for the variety of cultures, socio-economic groups and age groups which live, work and play in the area.

Innovation

G6 Developers will be encouraged to provide innovative spaces and places that will benefit the whole community, including areas to access views, Civic uses, open space, recreation and entertainment.

Accessibility

G7 The CBACP area will be developed with consideration of safe, efficient, and universal access to, through and within the diverse activities and facilities of the area.

Sustainability

G8 The CBACP area will be a model for the development of greener buildings, more efficient transport usage, and more sustainable lifestyle options. The local residential community will be encouraged to work in the area or travel via public transport to work and public open spaces will be encouraged horizontally and vertically throughout.

Crime Prevention

G9 The CBACP area will be active and vibrant and the community who frequent it will feel safe and secure.

Design of buildings, spaces and services will contribute to its safe enjoyment at all times of the day and night.

Environment

G10 Development of CBACP area responds to its excellent natural attributes, making best use of the river and its adjacent areas for community enjoyment and ongoing education about the local environment.

Staging and implementation

- G11 Staging of development is considerate of the community impacts of development over time, including transition from lower to higher density development and provision of necessary community infrastructure.
- G12 The CBACP area develops sensitively and carefully over time to ensure that the benefits of development are realised by all members of community.

4 Interpretation and Scheme Relationship

The current statutory framework in place for the CBACP area comprises the City of Melville Community Planning Scheme No. 5 (CPS5) and the City of South Perth Town Planning Scheme No 6 (TPS6). In addition, the CBACP is within the Metropolitan Region Scheme. All policies of the City of Melville, City of South Perth and Western Australian Planning Commission apply to this Activity Centre Plan.

This CBACP has been prepared in accordance with the *State Planning Policy 4.2 Activity Centres for Perth and Peel* (2010) and the WAPC's *Activity Centre Plan Preparation Guidelines* (2012).

The definitions of terms and expressions used in this document shall have the same meaning as set out in Section 8 - Interpretations.

4.1 Implications

The CBACP has implications for the Metropolitan Region Scheme and the local planning schemes for the City of Melville and the City of South Perth, as outlined in Figure 2

	Stages	Status	Approval Authority
studies sses	MRS Amendment	Not yet commenced	Western Australian Planning Commission;
			Minister for Planning
oce	Developer	Not yet commenced	Cities of Melville and South Perth;
Planni pr	contribution scheme		Western Australian Planning Commission;
Pla			Minister for Planning
	TPS amendments	Not yet commenced	Cities of Melville and South Perth;
ent			Western Australian Planning Commission;
Developme Control			Minister for Planning
	Development		Cities of Melville and South Perth;
	applications and		Development Assessment Panels
	subdivisions		

Figure 2 Statutory Implementation Pathway

This Activity Centre Plan shall come into operation when it is endorsed by each of the Councils of the City of Melville and the City of South Perth, and the Western Australian Planning Commission (WAPC). Implementation of the CBACP shall be via a range of Metropolitan Region Scheme and Local Planning Scheme Amendments, along with various infrastructure projects.

4.1.1 Amendments to the Metropolitan Region Scheme

In order to accommodate multi-modal transport along Canning Highway through the CBACP area, road widening will be required, and to progress the road widening, the Metropolitan Region Scheme (MRS) will require amendment. The MRS is a State Government managed document and the WAPC is responsible for all amendments to the MRS, which require WAPC endorsement and also need Parliamentary approval. The local government may formally request the amendment; however it does not manage the amendment process. The amendment will require detailed consideration by Main Roads Western Australia (MRWA), Department of Transport (DoT) and the Public Transport Authority (PTA).

4.1.2 Amendments to the local planning schemes

City of Melville Community Planning Scheme No. 5

Community Planning Scheme No. 5 (CPS5) zones the majority of the Q1 and Q2 quarters as District Centre and Residential (Canning Bridge Frame) at a density of R50.

CPS5 includes provisions related to encouraged land uses, maximum plot ratio, and car parking, however allows discretion in relation to development requirements prescribed. CPS5 does not include provisions for the adoption of a Activity Centre Plan to provide guidance for land use. A current Scheme Amendment is in progress to incorporate Activity Centre Plan provisions, to

enable the Activity Centre Plan and associated design guidelines to provide a statutory basis for the exercise of discretion under CPS5. Until such time as CPS5 is amended to include Activity Centre Plan provisions, the CBACP (once endorsed) will be considered a policy of Council.

Additional review of the proposed Scheme Amendment may result in the need to permit additional uses within CPS5. Uses not listed in CPS5, such as small bars, should be included in the zoning table to facilitate this form of development in appropriate locations and ensure that the CBACP and CPS5 are aligned.

City of South Perth Town Planning Scheme No 6

TPS6 zones the majority of the Q3, Q4 and Q5 Quarters for low to medium density development, with the exception of small pockets – such as the Mount Henry Tavern site – identified for "Highway Commercial" to a density of R80. TPS6 sets development requirements and does not provide discretion for built form within the CBACP area.

The scheme does not include provisions for the adoption of a Activity Centre Plan to provide guidance for land use. Current operation of TPS6, therefore, does not enable development of the area in accordance with the CBACP. As such, a Scheme Amendment is required to TPS6 to include the introduction of Activity Centre Plan provisions. Until such time as TPS6 is amended to include Activity Centre Plan provisions, the CBACP (once endorsed) will be considered a policy of Council.

4.1.3 Special Consideration Areas

Canning Highway

It is very important to note that a detailed planning design is currently being undertaken for the section of Canning Highway between Glenelg Road and Henley Street which runs through the CBACP area. In the interim, and so that new development does not restrict the implementation of the planned widening

and broader use of Canning Highway, it is recommended that a Planning Control Area be placed over the Canning Highway corridor, effectively requiring a greater setback than that which is currently required by the MRS for Canning Highway. The Planning Control Area would be made redundant at such time as the full MRS amendment is gazetted.

Cassey Street

The future bus station is located on a raised structure in Q6. Long term connectivity (for public transport only) of the bus station is being designed currently, with a view to providing a Freeway overpass for bus movements which will join into Cassey Street. The levels and grades have not yet been determined, but it is expected that there will be a difference in level between the overpass as it ties in to Cassey Street and the existing road.

It is recommended that a Development Control Area be established for those lots which are immediately adjacent to Cassey Street and all lots between Cassey Street and Canning Highway to the south. Once the detailed design of this future overpass is complete, a detailed design for this precinct will be required.

In principle, development of those lots which abut Cassey Street would be well served by providing parking facilities at the existing ground level and having first floor development addressing a new overpass/busway. The overpass could be designed to complement adjacent buildings.

5 Operation

Upon endorsement the CBACP will be considered as a policy of the relevant local authority. The Council shall have due regard to the Design Guidelines (Requirements) in Section 7 when making decisions on development applications within the CBACP area. Upon finalisation of the necessary Scheme Amendments, provisions relating to the Activity Centre plan will be reflected in LPS6 and TPS6.

6 Land Use and Development

Land use and development shall be in accordance with the guiding principles, objectives and goals set out in the CBACP and more specifically in the Guidelines set out in Section 7.

To ensure that the development within the CBACP area is of a high quality and standard, it is recommended that a Design Advisory Group be formed to provide professional advice on the design aspects of the building. It will be mandatory that development applications for all new development in the Mixed Use Zones and major alterations and additions be considered by the Design Advisory Group. Residential development, minor alterations and additions and change of use applications may not require consideration by the Design Advisory Group where the proposal is in line with the Requirements and/or Desired Outcomes of the Guidelines.

Terms of Reference will be prepared to guide the role and function of the Group, including the delegation levels for development in the various Zones. All applications considered by the Design Advisory Group will require the submission of a development application to the relevant local government for assessment and approval. It should be noted that the Design Advisory Group is not a decision maker as defined by the CBACP.

It should be noted that many applications will be approved by a Development Assessment Panel (DAP) due to the scale of the developments proposed in the CBACP area. As the local government still undertakes the preliminary assessment and consultation of DAP applications, consideration by the Design Advisory Group will still be required.

It should be noted that existing approvals which may have been granted up to and including the date that the CBACP is endorsed shall be considered acceptable, notwithstanding that they may no longer be considered a preferred land use or development under the CBACP Design Guidelines.

6.1 Interpretations

Where a term or expression is used that is not included in the CPS5 or TPS6 or State Planning Policy 7.3 Residential Design Codes, the interpretation of that term or expression shall be as defined in Section 8.

6.2 Developer Contributions

Roles and responsibilities for provision of infrastructure – including transport, services, and community infrastructure – is complex within infill redevelopment projects such as the CBACP area. Development within the CBACP requires upgrading of both local and regional infrastructure; the demand for these infrastructure upgrades will result from both development within and external to the CBACP area.

The potential to 'levy' major development proposals within the CBACP area in order to build up a fund for public infrastructure can be implemented through a Development Contribution Plan (DCP) – through local planning schemes. This tool can coordinate the sharing of the cost of common infrastructure between developing landowners across the CBACP area. Infrastructure would include local transport infrastructure and local services infrastructure along with public realm and public open space investment (community infrastructure items).

It is intended to prepare a DCP under both CPS5 and TPS 6. Future development applications may be required to pay a contribution upon such time as the relevant DCPs are prepared and/or have been seriously entertained.

Alternatively, special area rates could be applied to land within the CBACP area, relative to the development rights of specific lots. This would then be applied to include both current and future owners and users who would benefit from the infrastructure. This would have the effect of levying lots at a similarly equitible rate to a DCP as well as providing greater certainty of the availability of capital funding for infrastructure development.

7 Design Guidelines

This Section of the CBACP is to be read in the context of *Part 2 – Explanatory Section*, which provides the background, guiding principles, objectives and goals behind many of the requirements located herein.

In addition, this Section of the CBACP can be read and should be made available to the community as a separate document by each of the Councils.

Introduction

The concept of design guidelines for the Canning Bridge Activity Centre Plan (CBACP) was first introduced in the preparation of the Canning Bridge Precinct Vision. Both the City of Melville and the City of South Perth, as well as the broader community, have high expectations for the built form and amenity of the CBACP area as it develops over time. These Design Guidelines (the Guidelines) provide the framework for the quality expected within the centre.

COMMUNITY CENTRE

The Guidelines apply to the entirety of the area within the CBACP boundary, being the Mixed Use and Residential areas, as illustrated in Figure 1 Canning Bridge Activity Centre Plan and Figure 2 Canning Bridge Activity Centre Plan Land Use, Built Form and Zones.

The Guidelines have been developed to support the City of Melville and the City of South Perth to encourage the development of a vibrant community.

Development proposed within the area shall be considered against the Objectives, Desired Outcomes and Requirements within this document, and in accordance with the process identified in Division One of this document.

Where applicable, the definitions of terms and expressions used in this document are included in the Interpretations section of these Guidelines.

Vision Statement

'The Canning Bridge area will evolve to become a unique, vibrant, creative community centred on the integrated transport node of the Canning Bridge rail station. The area will be recognised by its unique location, its integrated mix of office, retail, residential, recreational and cultural uses that create areas of excitement, the promotion of its local heritage and as a pedestrian friendly enclave that integrates with the regional transport networks while enhancing the natural attractions of the Swan and Canning Rivers'

Figure 1 Canning Bridge Activity Centre Plan

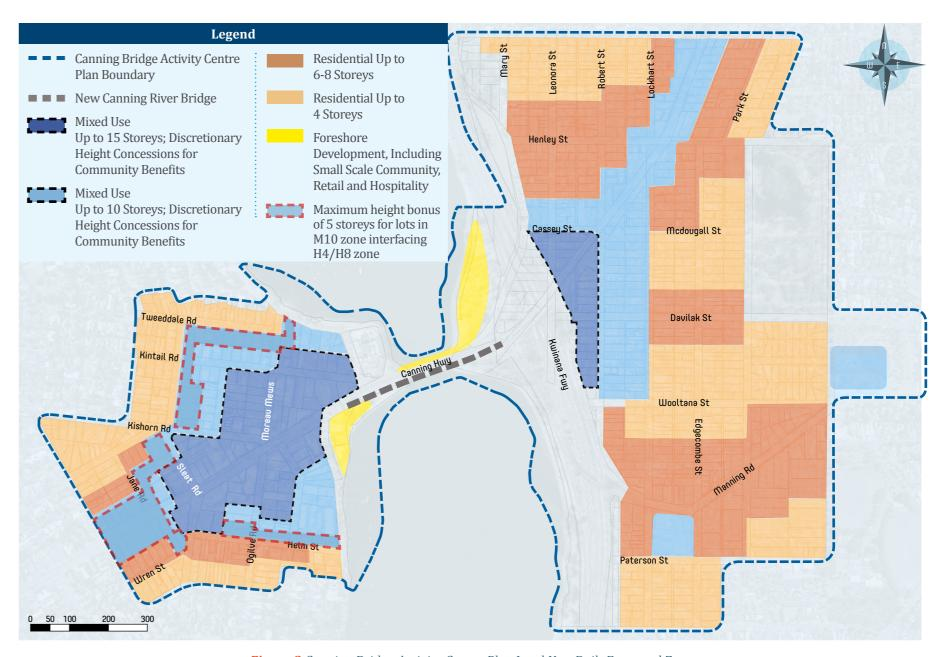


Figure 2 Canning Bridge Activity Centre Plan Land Use, Built Form and Zones

OperationThe CBACP De

- Division One

The CBACP Design Guidelines (the Guidelines) apply to all the land which is identified within the CBACP boundary.

Upon endorsement the CBACP will be considered as a policy of the relevant local authority. The Council shall have due regard to the Guidelines when making decisions on development applications within the CBACP area.

Canning Bridge Activity Centre Plan Design Guidelines

These Guidelines will be made available at the offices of the relevant Local Government at all times and shall be made public on the relevant Local Government websites.

Structure

Division One of these Guidelines provides the basis upon which these Guidelines form part of the statutory framework of the City of Melville Community Planning Scheme No. 5 and the City of South Perth Town Planning Scheme No 6. Division Two comprises the design provisions being the criteria for assessing design within the centre.

Purpose

The Guidelines have been developed to support the City of Melville and the City of South Perth to encourage the development of a vibrant community in accordance with the Vision Statement for the CBACP area.

The Guidelines seek to enable the following:

- a) The local character, function and strength of each unique 'Quarter' (see Figure 3) will be celebrated in the implementation of the CBACP.
- b) The CBACP area will be a demonstration of quality architecture with a strong focus on built form and public space interaction, providing a variety of accommodation, commercial and employment opportunities.
- c) The CBACP area will be welcoming to all members of the community and will provide a range of accommodation and recreation options for the variety of cultures, socio-economic groups and age groups which live work and play in the area.
- d) Developers will be encouraged to provide innovative spaces and places that will benefit the whole community, including areas to access views, Civic uses, open space, recreation and entertainment.
- e) The CBACP area will provide for safe, efficient, and universal access to, through and within the diverse activities and facilities of the CBACP area.
- f) Design will be encouraged to be responsive to the size and geometry of the various development sites and to the strategic expectations of the adjacent street and pedestrian networks.

Figure 3

The Canning Bridge Activity Centre Plan Quarters



Approval

The process for seeking a planning approval within the CBACP area is illustrated in the process flowchart in Figure 4.

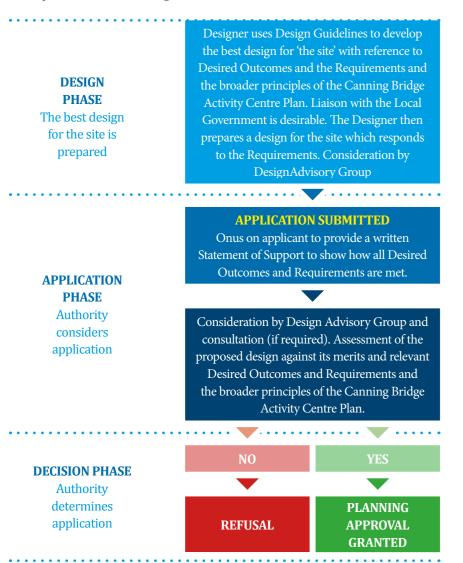


Figure 4 Planning Approval Process

Related Documents

State Planning Policy 7.3 - Residential Design Codes

The purpose of State Planning Policy 7.3 (Residential Design Codes, or the R-Codes) is to provide a comprehensive basis for the control of residential development throughout Western Australia. The R-Codes are intended to cover all requirements for planning control purposes and to minimise the need for councils to introduce separate planning policies or variations to these matters.

As enabled by the R-Codes, the CBACP Design Guidelines have been established as an alternative to the requirements of the R-Codes within the CBACP area. The R-Codes do not apply in part or in whole to the CBACP area except where specifically referred to either below or in the Requirements of the Plan.

Within Q3, Q4 or Q5, the provisions of Parts 3 & 4 (only) and Elements 2.6 and 2.7 of the State Planning Policy 7.3 Residential Design Codes Volume 2 - Apartments (R-Codes Vol. 2) shall apply to residential development. Where the CBACP provides a more specific design outcome/requirement than the R-Codes, the provisions of the CBACP shall prevail.

The following elements are not augmented by the Elements of the CBACP and therefore are to apply in full;

- 3.1 Site Analysis and Design Response; and,
- 4.2 Natural Ventilation, 4.3 Size and Layout of Dwellings, 4.11 Roof Design, 4.13 Adaptive Reuse, and 4.18 Utilities.

Other Legislation

Nothing in these Guidelines excludes or infers any limitation on any other Legislation or Act which may apply to development of land including the Heritage Act 2018.

Canning Bridge Activity Centre Design Guidelines – Division Two

The CBACP presents a Vision for the area which is significantly different from the existing built form of the area. This change is proposed to occur over a 40 year period, however, it is considered critical to the successful growth of the area that design be exemplary and seek to reflect best practice technology and treatments to create a truly world class place – a place which matches its truly world class physical location.

Division Two is structured around 5 components of design consideration and 1 additional component, being:

- Land Use;
- Site Planning and Built Form;
- Public Spaces;
- Parking and Servicing;
- Safety and Security; and
- Bonus Provisions.

Each Requirement within the Guidelines represents the quantitative criteria against which a development will be designed and assessed. Each Requirement is complemented by a Desired Outcome which represents the qualitative principles against which the decision maker exercises its judgment to determine the proposal.

The Requirements are each numbered, and the Desired Outcomes are each given a related 'DO' number. When providing a written Statement of Support for development applications, applicants are encouraged to refer to the relevant Requirement and/or Desired Outcome when providing design commentary. The Desired Outcomes are based upon the Guiding Principles, Objectives and Goals of the CBACP.

There are 5 Zones considered within the CBACP area as per Figure 2 Canning Bridge Activity Centre Plan Land Use, Built Form and Zones. These are identified for the purposes of these Guidelines as follows:

Land Use, Built Form and Zones Plan Legend	Maximum Height applied in metres	Guidelines Naming Reference
Mixed Use up to 15 stories	Maximum Mixed Use up to 48 metres in height	M15
Mixed Use up to 10 stories	Maximum Mixed Use up to 32 metres in height	M10
Residential 6-8 stories	Maximum Residential Use up to 26 metres in height	Н8
Residential up to 4 stories	Maximum Residential up to 16 metres in height	H4
Civic	To be determined on a case by case basis	Civic

It should be noted that the graphics used are not designed to reflect the exact built form being proposed. It is intended that developers and architects will design buildings to respond to the many unique and individual sites within the centre.

Furthermore, the CBACP area comprises 6 quarters. Each quarter is unique in its existing attributes, and the future vision of each quarter is to be a distinctive part of the larger CBACP area. For that reason, land use provisions are quite specific to these quarters. The quarters are identified in these Guidelines as follows:

Quarter Name	Quarter area	Guidelines Naming Reference
Kintail Quarter	Within the CBACP area, north of Canning Highway in the City of Melville	Q1
Ogilvie Quarter	Within the CBACP area, south of Canning Highway and in the City of Melville	Q2
Cassey Quarter	Within the CBACP area, north of Canning Highway in the City of South Perth	Q3
Davilak Quarter	Within the CBACP area, south of Canning Highway and north of Manning Road in the City of South Perth	Q4
Mt Henry Quarter	Within the CBACP area, south of Manning Road in the City of South Perth	Q5
Station Quarter	Within the CBACP area and on the River foreshore in the City of South Perth	Q6

Element 1 - Land Use

Objective - To reinforce the CBACP as a vibrant and high use area, where employment and accommodation options are plentiful and varied.

The character of each of the Quarters is discussed within the CBACP – Part Two. Building on this, the Guidelines provide preferred land uses which respond to the expected development of the Mixed Use areas, although other uses are not precluded.

This section applies to the relevant Quarters as shown in Figure 3 and indicated in the relevant Requirement of Table 1.

Table 1 Land Use

Element	Desired Outcomes	Requi	rements
1.	DO 1.1	Prefer	red Land Uses
Land Use	Q1 will be the premier retail and	1.1	Q1 – Ground Floor Uses
	entertainment destination within the	1.1.1	M15 Zone - Restaurant, Small Bar, Cinema/Theatre, Hotel, Shop, Fast Food Outlet, Retail, Educational
	CBACP area. Retail, entertainment and food		Establishment, Civic Uses
	and beverage outlets are encouraged at	1.1.2	M10 Zone - Restaurant, Small Bar, Office, Shop, Tourist Accommodation, Reception Centre, Retail,
	the ground floor, visually interacting with		Educational Establishment, Civic Uses
	pedestrians, cyclists and vehicle passers-by.	1.1.3	H4 and H8 Zone - Multiple Dwelling, Grouped Dwelling, Aged or Dependant Person's Dwelling, Single
	Office spaces are strongly encouraged on all		Bedroom Dwelling, Residential Building, Recreation - Private, Recreation - Public, Home Occupation,
	levels above the ground floor in M15, and		Home Office
	from the ground floor up in M10.	1.2	Q1 – Uses for all Storeys other than Ground Floor
	Residential opportunities in the M15 and	1.2.1	M15 Zone - Restaurant, Small Bar, Cinema/Theatre, Hotel, Office, Shop, Tourist Accommodation,
	M10 area will be in apartment style and are		Retail, Multiple Dwelling, Aged or Dependant Person's Dwelling, Single Bedroom Dwelling, Residential
	encouraged in all buildings above the third		Building, Educational Establishment, Civic Uses, Consulting Rooms, Public Parking, Child Care Premises,
	floor.		Convenience Store, Home Occupation, Home Office, Medical Centre, Public Amusement, Recreation -
	Uses within the Residential zone will		Private
	remain as residential only to establish an	1.2.2	M10 Zone - Restaurant, Small Bar, Hotel, Mixed Development, Office, Shop, Tourist Accommodation,
	appropriate buffer between the centre and		Reception Centre, Retail, Multiple Dwelling, Aged or Dependant Person's Dwelling, Single Bedroom
	the surrounding suburb.		Dwelling, Residential Building, Educational Establishment, Civic Uses, Consulting Rooms, Public Parking,
			Convenience Store, Home Occupation, Home Office
		1.2.3	H4 and H8 Zone - Multiple Dwelling, Grouped Dwelling, Aged or Dependant Person's Dwelling, Single
			Bedroom Dwelling, Residential Building, Recreation - Private, Recreation - Public, Home Occupation,
			Home Office
		1.3	Q1 – Single Dwellings. Single dwellings whilst not preferred land uses may be considered by the decision
			maker, subject to development being to a minimum height of 2 storeys and the applicant satisfactorily
			demonstrating the ability of the dwelling to be converted to a more intensive development at a later date.

Element Desired Outcomes

Element	Desired Outcomes	Kequireiii	iciio
1.	DO 1.2	Preferr	ed Land Uses
Land Use	As the 'business' Quarter of the CBACP	1.4.	Q2 – Ground Floor Uses
	area, Q2's excellent connectivity will attract	1.4.1	M15 Zone - Restaurant, Small Bar, Hotel, Shop, Office, Fast Food Outlet, Tourist Accommodation,
	businesses seeking to take advantage of		Reception Centre, Civic Uses
	the natural amenity of the Quarter and the	1.4.2	M10 Zone - Restaurant, Hotel, Shop, Mixed Development, Office, Take-Away Food Outlet, Tourist
	surrounding residential population for their		Accommodation, Reception Centre, Convenience Store
	workforce.	1.4.3	H4 and H8 Zone - Multiple Dwelling, Grouped Dwelling, Aged or Dependant Person's Dwelling, Single
	Offices are strongly encouraged here with		Bedroom Dwelling, Residential Building, Recreation - Private, Recreation - Public, Home Occupation,
	small scale cafes and services such as deli's		Home Office
	encouraged to support the office workforce		
	and the residential population.	1.5	Q2 – Uses for all Storeys other than Ground Floor
	Offices will be encouraged at all levels in M10	1.5.1	M15 Zone - Restaurant, Small Bar, Hotel, Shop, Office, Fast Food Outlet, Tourist Accommodation,
	and M15, although more active frontages		Reception Centre, Multiple Dwelling, Aged or Dependant Person's Dwelling, Single Bedroom Dwelling,
	with cafes, restaurants or conferencing		Residential Building, Civic Uses, Consulting Rooms, Medical Centre, Child Care Premises, Convenience
	venues will be encouraged in the M15 zone at		Store, Educational Establishment, Home Occupation , Home Office, Public Amusement, Recreation -
	ground floor levels.		Private
	Uses within the Residential zone will	1.5.2	M10 Zone - Restaurant, Small Bar, Hotel, Shop, Office, Fast Food Outlet, Tourist Accommodation,
	remain as residential only to establish an		Reception Centre, Multiple Dwelling, Aged or Dependant Person's Dwelling, Single Bedroom Dwelling,
	appropriate buffer between the centre and		Residential Building, Consulting Rooms, Home Occupation, Home Office
	the surrounding suburb.	1.5.3	H4 and H8 Zone - Multiple Dwelling, Grouped Dwelling, Aged or Dependant Person's Dwelling, Single
			Bedroom Dwelling, Residential Building, Recreation - Private, Recreation - Public, Home Occupation,
			Home Office
		1.6	Q2 – Single Dwellings. Single dwellings whilst not preferred land uses may be considered by the decision
			maker, subject to development being to a minimum height of 2 storeys and the applicant satisfactorily
			demonstrating the ability of the dwelling to be converted or staged to a more intensive development at a
			later date.

(cont.)	D 1 10	ъ .	
Element	Desired Outcomes	Requireme	
1.	DO 1.3		ed Land Uses
Land Use	Within Q3, both residential and office	1.7	Q3 – Ground Floor Uses
	development will be encouraged in the M10	1.7.1	M15 Zone - Restaurant, Small Bar, Hotel, Shop, Fast Food Outlet, Tourist Accommodation, Educational
	and M15 areas, although more focus on		Establishment, Civic Uses
	restaurant and incidental retail opportunities	1.7.2	M10 Zone - Restaurant, Hotel, Shop, Fast Food Outlet, Consulting Rooms, Convenience Store
	will be encouraged for the development of		
	the ground floor in buildings along Cassey	1.8	Q3- Uses for all Storeys other than Ground Floor
	Street. This is particularly the case as Q3 is a	1.8.1	M15 Zone - Restaurant, Small Bar, Hotel, Shop, Office, Fast Food Outlet, Tourist Accommodation, Multiple
	key linkage through to Q6.		Dwelling, Aged or Dependant Person's Dwelling, Single Bedroom Dwelling, Residential Building,
	Uses within the Residential zone will		Educational Establishment, Civic Uses, Consulting Rooms, Medical Centre, Public Parking, Home
	remain as residential only to establish an		Occupation, Home Office, Recreation - Private
	appropriate buffer between the centre and	1.8.2	M10 Zone - Restaurant, Small Bar, Hotel, Shop, Office, Fast Food Outlet, Multiple Dwelling, Aged
	the surrounding suburb, although some		or Dependant Person's Dwelling, Single Bedroom Dwelling, Residential Building, Educational
	appropriate scale non-residential uses may		Establishment, Consulting Rooms, Medical Centre, Home Occupation, Home Office, Recreation – Private,
	be considered along the edges of Olives		Convenience Store,
	Reserve.	1.8.3	H4 and H8 Zone - Corner Store, Multiple Dwelling, Grouped Dwelling, Single House, Aged or Dependant
			Person's Dwelling, Single Bedroom Dwelling, Recreation - Private, Recreation – Public, Residential
			Building, Home Occupation, Home Office
			bullating, frome occupation, frome office

Element Desired Outcomes DO 1.4 **Preferred Land Uses** Land Use Q4 is a rejuvenated residential area with a Q4 – Ground Floor Uses vibrant local main street of local shops and 1.9.1 M15 Zone - Restaurant, Small Bar, Hotel, Shop, Fast Food Outlet, Tourist Accommodation, Educational employment. Establishment, Civic Uses Both residential and office development 1.9.2 M10 Zone - Restaurant, Shop, Fast Food Outlet, Consulting Rooms, Convenience Store Q4 – Uses for all Storeys other than Ground Floor will be encouraged in the M10 and M15 areas, although more focus on cafe and retail 1.10.1 M15 Zone - Restaurant, Small Bar, Hotel, Shop, Fast Food Outlet, Tourist Accommodation, Multiple Dwelling, Aged or Dependant Person's Dwelling, Single Bedroom Dwelling, Residential Building, opportunities will be encouraged for the development of the ground floor in buildings Educational Establishment, Civic Uses, Consulting Rooms, Medical Centre, Public Parking, Home along Davilak Street between the Freeway Occupation, Home Office, Recreation - Private and Edgecombe Street. 1.10.2 M10 Zone - Restaurant, Small Bar, Hotel, Shop, Office, Multiple Dwelling, Aged or Dependant Person's Dwelling, Single Bedroom Dwelling, Residential Building, Educational Establishment, Consulting Rooms, Uses within the Residential zone will remain as residential only to establish an Medical Centre, Home Occupation, Home Office, Recreation - Private appropriate buffer between the centre and 1.10.3 H4 and H8 Zone - Multiple Dwelling, Grouped Dwelling, Single House, Aged or Dependant Person's the surrounding suburb, although some Dwelling, Single Bedroom Dwelling, Corner Store, Recreation - Private, Recreation - Public, Residential appropriate scale non-residential uses may Building, Home Occupation, Home Office be considered along the residential edges of Davilak Street. Element Desired Outcomes Preferred Land Uses DO 1.5 Q5 will be characterised by quiet residential 1.11 Q5 – Ground Floor Uses 1.11.1 M10 Zone - Restaurant, Hotel, Local Shop, Mixed Development, Office streets. The residential nature of the area Q5 – Uses for all Storeys other than Ground Floor will dominate the land uses, although the 1.12 Mt Henry Tavern site is a notable exception. 1.12.1 M10 Zone - Restaurant, Small Bar, Hotel, Shop, Office, Multiple Dwelling, Aged or Dependant Person's Ground floor development which interfaces Dwelling, Single Bedroom Dwelling, Residential Building, Home Occupation, Home Office, Recreation with the street will be encouraged at that site. Private 1.12.2 H4 and H8 Zone - Multiple Dwelling, Grouped Dwelling, Single House, Aged or Dependant Person's Dwelling, Single Bedroom Dwelling, Corner Store, Recreation - Private, Recreation - Public, Residential Building, Home Occupation, Home Office

Element	Desired Outcomes	Requirements
1.	DO 1.6	Preferred Land Uses
Land Use	Q6 will comprise a number of civic and	1.13 Q6 – Ground Floor Uses
	recreational alternatives. Interfaces with	1.13.1 All areas - Restaurant, Civic Uses
	public transport interchange, nearby	1.14 Q6 – Uses for all Storeys other than Ground Floor
	commercial development and adjacent	1.14.1 All areas - Restaurant, Office, Educational Establishment, Civic Uses
	properties will all be considered in the	
	development of this land (it is noted that	
	much of this development will be undertaken	
	by Government entities. High quality design	
	and thoughtful interface is still expected).	
	Uses which can establish a primary Civic use	
	will be supported.	
	Win be supported.	
Element	Desired Outcomes	Requirements
	D0 1.7	1.15 Dwelling Diversity
	All Quarters will comprise a mix and variety	All development that contains ten (10) or more dwellings shall provide a minimum of 20% and
	of development.	a maximum of 50% of the dwellings as one (1) bedroom or studio dwellings, and shall provide a
	Housing should be diverse and affordable,	minimum of 40% of the dwellings as two (2) bedroom dwellings. In Q3, Q4 and Q5, development be
	with a mix of options in all areas.	designed in accordance with Residential Design Codes Vol. 2 Element 4.8 and 4.9 in respect to dwelling
	Innovative land uses which support the	
	Desired Outcome of each Quarter will be	mix and universal design.
	-	1.16 Uses Not Listed
	encouraged.	Any use not listed in the relevant Clause pertaining to the relevant Quarter is not permitted unless the
		Council is satisfied that the use is consistent with the relevant Desired Outcomes for that Quarter.
		1.17 Mixed Use
		In Q3, Q4 and Q5, where mixed use development is proposed, buildings be designed in accordance with
		Residential Design Codes Vol. 2 Element 4.14

Element 2 - Site Planning and Built Form

Objective - To reinforce the unique identity of the CBACP area by creating distinct street character, to form urban landmarks and urban vistas to key locations inside and outside the CBACP area

The character of a street resides in the buildings along the street and, more importantly; in their relationship to each other, the spaces and features provided by roof form and height and in streetscape elements such as trees, fences, signs, poles, wires, kerbs, pavements and their colours and textures.

It is desirable to ensure that the setback to buildings contributes to a distinct street character and that the form of multi-level development is sensitive to pedestrian scale. Additionally, new buildings that are setback from the street boundary could adversely affect the vibrancy and activity required to support a well-functioning area, so limiting setbacks is also desirable. Activation of all street frontages remains key, regardless of the level change, and there is an opportunity to take advantage of any ground level change to create innovative design and attractive spaces.

It will also be critical to ensure that building heights are consistent with the desired scale and built form of the CBACP area and provide good wayfinding and identification of the more densely developed Mixed Use areas. Facilitating 'Landmark' (iconic) development at key site locations and ensuring that built form takes full advantage of the development opportunity available is also important.

This section applies to all Quarters of the CBACP area. Where Requirements apply to a specific Zone indicated in Figure 2 Canning Bridge Activity Centre Plan Land Use, Built Form and Zones the Requirements of Table 2 Site Planning and Built Form

refer to that Zone.

Animating streetscapes with surprising spaces which add to the vibrancy of the street

Table 2 Site Planning and Built Form

Element Desired Outcomes

Site planning should create

DO 2

attractive streetscapes which respond to human scale. Site planning should encourage a consistent frontage with variation in front setbacks to mark decision points (to support wayfinding), entrances and to allow for enjoyable and surprising spaces (see Figure 5). Site planning should encourage the development of adequate sites for certain building types and heights to ensure street frontages are appealing and not overly interrupted. Site planning should avoid buildings which do not relate to the street, create excessively bulky single elements or comprise of overly repetitive elements both within the development site and as it relates to the surrounding development (see Figure 6 and Figure 7 and Figure 8).

Requirements

- 2.1 All development in M15 and M10 Zones shall provide a continuous urban edge to the street as per Figure 8. Any pedestrian or vehicular access points shall be designed to integrate with the development and not disrupt the street rhythm.
- 2.2 Development of any site for the purposes of a building which is greater than 32 metres in height (approximately 10 storeys), shall only be permitted where the land area comprises a minimum of 1800m2. Amalgamation of adjacent parcels will be encouraged as an appropriate outcome to achieve this scale of development.
- 2.3 Development of any site for the purposes of a building which is greater than 20 metres in height (approximately 6 storeys), shall only be permitted where the land area comprises a minimum of 1200m2. Amalgamation of adjacent parcels will be encouraged as an appropriate outcome to achieve this scale of development.
- 2.4 All development within the M15 or M10 Zones shall extend across the full street frontage/s of the lot for that part of the development which is part of the podium element (see Figure 7).
- 2.5 Development is encouraged which comprises active uses at podium levels or roof top spaces such as food and beverage outlets and open spaces which are accessible to the public.
- 2.6 Building depth in Q3, Q4 and Q5 designed in accordance with Residential Design Codes Vol. 2 Element 2.6.

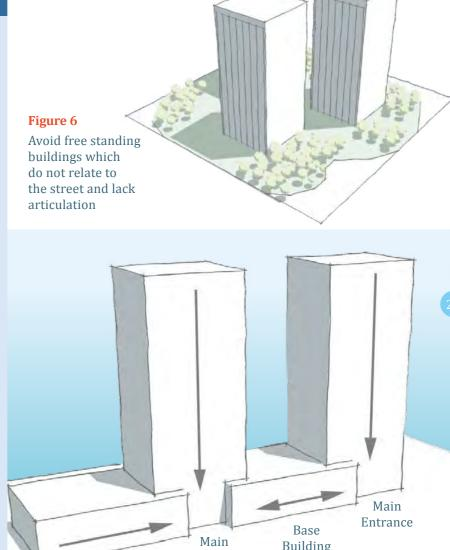
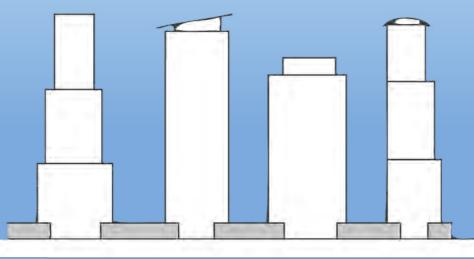


Figure 7

Creating a consistency of street frontage with entrances and street corners articulated at ground level

Entrance



Provide visual interest

Table 2 continues on next page

DO 3

To ensure that building heights are consistent with the desired scale and built form of the centre and to ensure that the interface between Zones is appropriately managed and the amenity of property both within and adjacent to the CBACP is adequately considered. Applicants are encouraged to provide variation in scale, bulk and form along the streetscape as per Figure 8.

Where an applicant proposes heights greater than those identified in these requirements the applicant may choose to have the development assessed against the Requirements of Element 21 and Element 22 of these Guidelines. NB: Building Height is defined in

the Interpretation Section of these

Guidelines.

- 3.1 Maximum building heights shall be in accordance with Figure 2 Canning Bridge Activity Centre Plan Land Use, Built Form and Zones Land Use, Built Form and Zones Plan, noting the minimum site area requirements of Clause 2.2 and 2.3.
- 3.2 For buildings in the M15 Zone, notwithstanding the 15 storey height limit, no building shall exceed 48 metres above NGL. For buildings in the M10 Zone, notwithstanding the 10 storey height limit, no building shall exceed 32 metres above NGL.
- 3.3 Podiums which are developed in the M15 and M10 Zones shall be a minimum of 7 metres above NGL and shall not exceed 13.5 metres above NGL.
- 3.4 Nothing in Clause 3.2 precludes the consideration of a bonus height allowance as provided for in Element 21 and Element 22.
- 3.5 For buildings in the H8 Zone, notwithstanding the 8 storey height limit, no building shall exceed 26 metres above NGL. For buildings in the H4 Zone, notwithstanding the 4 storey height limit, no building shall exceed 16 metres above NGL. Notwithstanding the above, buildings in the H4 zone in Q3, Q4 or Q5, may be developed up to a maximum of 6 storeys (building height of 20 metres above NGL) where the site area comprises a minimum of 1,200 square metres.
- 3.6 Where the street has a change in NGL which would impact the height of one part of the building based on the NGL and maximum height at another part of the building, design shall respond to the fall of the land providing grade changes and varying building heights relevant to the overall building height at each point.
- 3.7 Notwithstanding Clause 3.5, any H8 Zoned development which is immediately adjoining to the property boundary of a H4 Zoned site shall be designed to reduce impact to the adjoining property by being limited to a building height of 20 metres for that part of the development within 5 metres of the property boundary. The setback of the building can comprise balconies and terraces with open roofed structures.
- 3.8 Notwithstanding Clause 3.5, any H8 Zoned development which is immediately across the road from a H4 Zoned site shall be designed to reduce undue impact on the residential street by being limited to a building height of 20 metres for that part of the development within 5 metres of the street boundary. The setback of the building can comprise balconies and terraces with open roofed structures.

ement Desired Outcomes

DO 4

Setbacks to buildings contributes to a

distinct street character and that the form of multi-level development is sensitive to pedestrian scale. Podiums will provide an opportunity for creating a diversity of scale and form at lower levels, whilst taller elements are encouraged with setbacks comprising rooftop terraces and gardens at varying levels throughout development. Alternative means to reduce bulk and scale such as green walls and façade articulation are also encouraged. New buildings that are setback from the street boundary should not adversely affect the vibrancy and activity required to support the expected outcomes of the CBACP by creating unnecessary breaks in active frontages as per

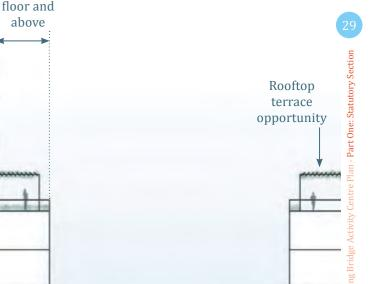
Figure 7.

To ensure that the setback

- 4.1 All development in M15 and M10 Zones shall address the street with a minimum of 2 storeys of podium level development in accordance with the height Requirements of Clause 3.3. All development including and above the fourth floor of the development is to be setback from the primary and secondary streets a minimum of 5 metres from the property boundary as per Figure 9.
- 2 All development in M15 Zones shall have a minimum Nil and maximum 2 metre setback to street boundaries unless the development is identified as being on a street which is a 'Linking Pathway' as shown in Figure 1 Canning Bridge Activity Centre Plan.
- 4.3 Except where the development is identified as being on a street which is a 'Linking Pathway' as shown in Figure 1 Canning Bridge Activity Centre Plan (see Element 6), all development in the M10 Zone in Q1 and Q2 shall have a minimum 1.5 metre and maximum 3 metre setback to street boundaries and all development in the M10 Zone in Q3, Q4 and Q5 shall have a minimum of 3 metre and maximum 5 metre setback to street boundaries.
- 4.4 Notwithstanding anything in Clause 4.2 and 4.3, all development in the M15 and M10 Zones in Q3, Q4 and Q5 adjacent to Canning Highway shall comprise a minimum 3 metre depth colonnade fronting Canning Highway at nil setback.
- 4.5 All development within H8 Zones in Q1 and Q2 shall have a minimum 2 metre and maximum 4 metre setback to street boundaries. All development within H8 Zones in Q3, Q4 and Q5 shall have a minimum 4 metre and maximum 6 metre front setback.
- 4.6 All development within H4 Zones in Q1 and Q2 shall have a minimum 3 metre setback to street boundaries. All development within H4 Zones in Q3, Q4 and Q5 shall have a minimum 4 metre and maximum 6 metre setback.
- 4.7 Development that proposes a variation to this setback by way of public spaces and plazas will be considered on its merit, where the development of appropriate public spaces/plazas is considered to contribute to the quality of the centre at that location. Figure 5 provides some illustration of how this may be achieved.
- 4.8 All development within the Q6 areas shall be assessed on its merit.
- 4.9 Where a street setback is required, the setback area shall be activated and/or landscaped.
- 410Within H4 Zones (in Q1 and Q2) any structure located at roof level shall be setback a distance of 6 metres from the building edge at the front boundary.

Figure 9

Creating an intimate public realm without being imposing at the pedestrian scale



5m setback

for 4th

Table 2 continues on next page

podium levels to

encourage activity

whilst providing

interest. To allow

opportunities for

tower elements

to access sunlight,

ventilation and view

corridors throughout

between multi-level

the area from and

developments.

To ensure that

development

opportunities

throughout the

precinct are

maximised.

of the precinct

by minimising

overlooking and

overshadowing

of adjacent and

adjoining properties

through appropriate

setback provisions of

design response,

supported by the

this Element.

Developers should

consider the amenity

ement Desired Outcomes DO 5 5.1 Any new podium level development in the M15 Zone in all quarters or M10 Zone of Q1 and Q2 shall be To provide a continuity of frontage at ground and

- built up to side boundaries, any adjoining right-of-way and may be built up to the rear boundary. Any new podium level development in the M10 Zone of Q3, Q4 and Q5 shall achieve an average side and rear setback of 4 metres unless the site has frontage to Canning Highway, in which case side and rear setbacks may be reduced to nil. Setbacks of podiums on sites without frontage to Canning Highway (in Q3, Q4 and Q5) shall give regard to how the podium structure contributes to the interface between development, improves access to sunlight, ventilation and the retention of mature trees in accordance with the Desired Outcome and as per Clause 11.5
- 5.2 Notwithstanding Clause 5.1, where a pedestrian pathway has been identified within any development site, the development shall be required to address the pedestrian access way through active frontages and glazing as per Clause 9.2.
- 5.3 In Q1 and Q2, tower elements for development in the M15 or M10 Zone shall be setback a minimum of 4 metres from side or rear boundaries so as to provide a minimum 8 metre separation between tower elements on adjoining lots as per Figure 10. In Q3, Q4 and Q5, tower elements for development in the M15 or M10 Zone shall be setback a minimum of 4 metres from side or rear boundaries and building separation distances to adjoining lot boundaries in accordance with Residential Design Codes Vol.2 Element 2.7 - Building separation.
- 5.4 Notwithstanding Clause 5.3, two or more towers within a single development site in the M15 or M10 Zone in Q1 and Q2 shall be setback a minimum of 8 metres from one another. In Q3, Q4 and Q5, two or more towers within a single development site in the M15 or M10 Zone shall be setback from one another in accordance with Residential Design Codes Vol.2 Element 2.7 - Building Separation.
- 5.5 Open sided balconies and roof terraces which are not within the structure of the building façade and do not add to the overall bulk of the building are allowed to extend into the side setback of development proposed in the M15 or M10 Zones in Q1 and Q2.
- 5.6 Side and rear setbacks for all development within the H8 and H4 Zones shall be 3 metres for any lot which is less than or equal to 14 metres in width or shall be 3.5 metres for any lot which is greater than 14 metres in width but less than 16 metres in width or 4 metres for any lot which is equal to or greater than 16 metres in width. Setbacks do not apply to any eaves and sun shading devices.
- 5.7 Building separation distances in the H8 and H4 zones in Q3, Q4 & Q5 shall be in accordance with Residential Design Codes Vol.2 Element 2.7 - Building separation. For buildings up to 4 storeys (16m) in height, buildings shall be separated from adjoining boundaries in accordance with Clause 5. 6 of this plan and Residential Design Codes Vol.2 Element 3.5 - Visual Privacy.
- 5.8 Provisions of privacy and solar access and overshadowing do not apply within Q1 and Q2. In Q3, Q4 and Q5, development designed in accordance with Residential Design Codes Vol.2 Element 3.2 and 4.1 in respect to solar access, and 3.5 in respect to visual privacy.
- 5.9 Development of any third or fourth storey on any site (in Q1 and Q2) adjoining residential zoned land outside of the Canning Bridge Activity Centre Plan shall be setback a minimum of 8 metres from that common boundary.
- 5.10Within H4 Zones (in Q1 and Q2) any structure located at roof level shall be setback a distance of 2.5 metres from the building edge at the side and rear boundaries.

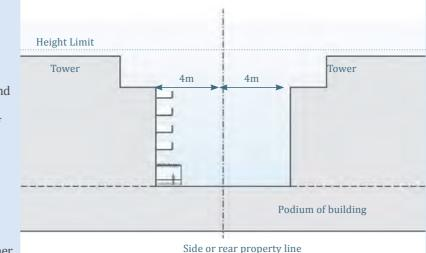


Figure 10

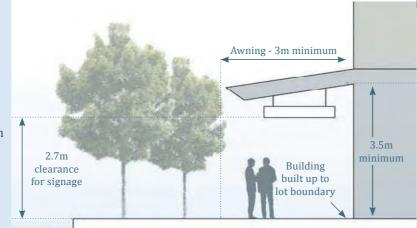


Figure 11

	Desired Outcomes	K
	'Linking Pathways' are shown in Figure 1 Canning	6
5	Bridge Activity Centre Plan, being those parts of Kintail	
ıys	Road, Moreau Mews, Kishorn Road, Cassey Street,	
	Robert Street and Davilak Street as defined on the plan,	
	which are not Zoned for Residential purposes.	6
	These pathways are a very important part of the	
	centre's public realm and will establish the living streets	6
	of the vibrant centre – connecting pedestrian routes and	
	people across the centre regardless of origin Quarter.	6

D0 6

More engaging frontages are required on Linking Pathways than on other streets, more interaction between the street and the development is expected, and no blank facades will be supported. Small sections of foyer may be accepted depending on architectural quality and community benefit considerations. Awnings and colonnades should provide additional interest and diversity in building form and innovative awning styles are encouraged.

- 6.1 Notwithstanding Clause 4.2 and 4.3, all streets identified as 'Linking Pathways' in Figure 1 Canning Bridge Activity Centre Plan, being those parts of Kintail Road, Moreau Mews, Kishorn Road, Cassey Street, Robert Street and Davilak Street which are not in Residential Zones, shall have a setback to the street frontage of Nil.
- 5.2 Linking Pathways within the M15 and M10 Zones are to be provided with permanent weather protection over the footpath within the street verge as per Figure 11.
- 6.3 Awnings are to be a minimum of 3 metres in depth and no structural columns are permitted. Greater depth will be supported where feasible in relation to the adjoining streetscapes.
- 5.4 Awnings shall be a minimum of 3.5 metres in height from the footpath to the awning.
- 6.5 Trading within these covered areas shall allow for continuous pedestrian movement, however, café seating and on street trade displays will be encouraged within a trading boundary.
- 6.6 Sections of the frontage which are recessed or setback as per Clause 4.6 shall provide alternative opportunities for pedestrian shade and shelter such as planting of mature trees or provision of regular shelter structures or colonnades.

lement Desired Outcomes

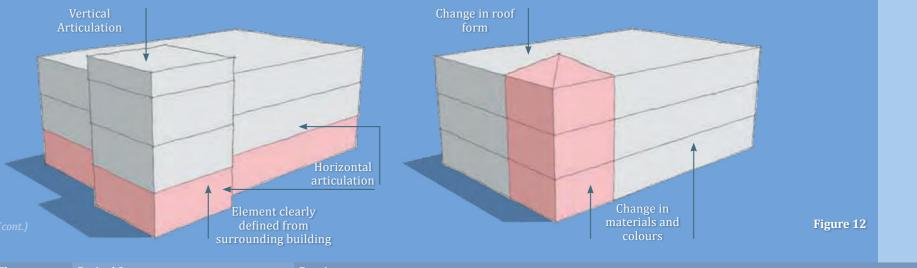
DO 7

Canning Highway will continue to be a busy and Highway congested road network. Design should address the highway without being overly imposing. Design should consider adjacent treatments such as bus stops and provide enjoyable spaces for commuters to stop and wait.

- 7.1 Canning Highway shall be provided with regular permanent weather protection over the footpath within the street verge as per Figure 11.
- 7.2 Awnings are to provide a minimum of 3 metres in depth and no structural columns are permitted. Greater depth will be supported where feasible in relation to the adjacent streetscapes.
- 7.3 Awnings shall be a minimum of 3.5 metres in height from the natural ground level to the awning.
- 7.4 Café seating is not encouraged along the road verge, however, trade displays are acceptable within a trading boundary approved as part of a development application.
- 7.5 Sections of the frontage which are recessed or setback as per Clause 4.6 are encouraged to provide an interesting façade to Canning Highway and shall provide alternative opportunities for pedestrian movement, shade and shelter such as planting of mature trees or provision of regular shelter structures or colonnades.
- 7.6 Notwithstanding Clause 7.1, developers proposing built form adjacent to bus stops shall engage with the Public Transport Authority to ensure that awnings or colonnades do not impede appropriate and accessible movement to bus stops. Built form which integrates bus stop facilities is highly desirable.

Table 2 continues on next pa

(cont.)		
Element	Desired Outcomes	Requirements
8. Landmark Buildings	D0 8	 8.1 Landmark development shall be required at all quadrants of the intersection of Sleat Road and Canning Highway, and for the sites located at the point at which Canning Highway meets the Freevinterchange in Como as identified on Figure 1 Canning Bridge Activity Centre Plan. 8.2 Landmark development will comprise vertical or horizontal articulation of the building form, or provide a change in materials and colour, so as to clearly identify the building as a key landmark in the development of the centre as per Figure 12. 8.3 Notwithstanding the Requirements of Clause 3.2 and 3.3 variations to the height of podiums of up to two storeys and variations to setbacks will be considered on a case by case basis for landmark buildings.
Element	Desired Outcomes	Requirements
9. Facades	Do 9 Development of the centre should respond sensitively to the site and support a sense of place. Development should be pleasing to the eye, be interactive, and provide definition between public and private spaces. Maintaining a strong urban edge with the built form and providing a variety of high quality architectural forms and features will attract people to the centre and establish a sense of place. Continuous frontages are required in all M15 and M10 Zones with large amounts of clear glazing that will promote visual interest. Shopfronts at ground floor level should provide for attractive window displays and restrained signage. Activities at ground level shall aim to provide interest for pedestrians. Such activities include retailing, cafes and restaurants that encourage and are associated with activity in non-business hours.	 9.1 In Q1 and Q2, developments shall be sympathetic to the surrounding environment in composition proportion, materials, colours and finishes. This includes responding to (not replicating) vertical a horizontal fenestration of adjoining developments and providing responses to elements within the street verge such as bus stops, parking and service infrastructure or service entrances. In Q3, Q4 at Q5, development designed in accordance with Residential Design Codes Vol.2 Element 4.10. 9.2 Proposed development shall incorporate substantial areas of glazing on street frontages. Glazing shall comprise no less that 50% of any façade at pedestrian/ground level and where opaque signal is proposed on glazing, unimpeded clear glazing shall still comprise greater than 50% of the fronts. 9.3 Semi active frontages are required in all Residential Zones with a minimum of 35% of the frontage incorporating windows or doorways with passive visual surveillance of the adjacent street at ground level in Q1 and Q2, balconies shall be incorporated into the design of developments above ground level in Q1 and Q2, balconies shall have a minimum 2.4 metre depth and a minimum area of 10m2, to encourage use. In Q3, Q4 and Q5, private open space and balconies designed in accordance with Residential Design Codes Vol.2 Element 4.4. 9.5 Developments shall be designed so as to discourage vandalism by use of materials such as sacrific paint or architectural features to discourage inappropriate activity. 9.6 Pedestrian links within development sites shall be of a design that incorporates visual interest and activity including retail and food and beverage activities or civic or community spaces. 9.7 In Q1 and Q2, the internal floor level of any development shall, where possible, have a finished floor level no greater than 500 mm below or above the adjoining footpath or verge level to ensure interaction between pedestrians and the adjoining buildings. Development which fronts a street with diffe



	1
(cont.)	Element cle defined fr surrounding b
Element	Desired Outcomes
10.	DO 10
Open	To encourage intensity of development
Space and	whilst also catering for the enjoyment,
Landscaping	comfort and sense of security of centre
	users, The majority of M15 and M10
	development sites will have significant
	site coverage at ground level,
	particularly at the street frontage, to
	maintain a continuous and interesting
	frontage as per Elements 2 – 8 of these Guidelines.
	However, open space at ground levels
	in the form of active plazas, public or
	private open space at podium levels
	which are visible from the streetscape,
	terraced areas and balconies and
	rooftop gardens is encouraged. Ground
	floor or podium level open space
	should comprise trees and other
	vegetation to contribute to the overall

leafy nature of the CBACP area.

In particular, the Guidelines encourage

the development of areas that provide

opportunities for communal meeting

and interaction within the CBACP area.

- 10.1 Development may cover 100% of the site area for all development in M15 and M10 Zones subject to the setback Requirements of Element 4.
- 10.2 Notwithstanding Clause 10.1, where setbacks or open space is proposed for M15 and M10 Zone development, landscaped spaces shall be provided. Landscaping is also encouraged at podium level or within large scale balconies or on roofs.
- 10.3 Notwithstanding Clause 10.1, all development in the M15 and M10 Zone shall provide a minimum area of landscaping equal to 75% of the overall site area. This can be achieved via landscaped rooftop terraces or gardens, green walls, podiums and communal open space areas and does not have to comprise only of vegetated area. Balconies with an area of 12m2 or greater shall be included in this area calculation.
- 10.4 Development in the H8 Zone shall be provided with a minimum provision of 30% open space which shall be provided in shared common space at ground levels and/ or shared common space on areas such as the roof. For development in the H8 zone in Q3, Q4 and Q5, the open space provision include deep soil and tree provision as per Residential Design Codes Vol.2 Design Element 3.3 and the required open space area in addition to the deep soil zone be landscaped in accordance with Residential Design Codes Vol.2 Element 4.12.
- 10.5 Development in the H4 Zone shall be provided with a minimum provision of 40% open space which shall be provided in shared common space at ground levels and/or shared common space on areas such as the roof. For development in the H4 zone in Q3, Q4 and Q5, the open space provision include deep soil zones as per State Residential Design Codes Vol.2 Element 3.3 and the required open space area in addition to the deep soil zone be landscaped in accordance with Residential Design Codes Vol.2 Element 4.12.
- 10.6 Where development is not proposed to all boundaries of a site, landscaping design shall be incorporated providing that such landscaping maintains openness and visibility into the development site. Landscaping in the form of hard and soft landscaping can be utilised. Water sensitive design shall be implemented for all landscaped areas. In Q3, Q4 and Q5, development designed in accordance with Residential Design Codes Vol.2 Element 4.12.
- 10.7 In Q1 and Q2, landscaping and/or low fencing below 1.2 metres on property boundaries, where buildings are setback from the boundary, shall reinforce the separation between public and private realm. In Q3, Q4 and Q5, development designed in accordance with Residential Design Codes Vol.2 Element 3.6.
- 10.8 In Q3, Q4 and Q5, where communal open space is provided, the design be in accordance with Residential Design Codes Vol.2 Element 3.4.

ground construction

DO 11

Sustainability To encourage the use of sustainable forms of transport including cycling and walking and provide end-of-trip facilities including showers and change rooms. Applicants are encouraged to propose innovative sustainability measure such as exclusive bays for carpooling organisations and car-sharing schemes which may be managed by the strata company or an external provider.

> All developments should follow ecologically sustainable design principles to develop a world class showcase of environmentally sound development techniques. Principles which should be applied include:

- Minimise operational and maintenance costs of the development;
- Innovative and integrated water resource management;
- Reduction in the use of fossil fuel energy by using renewable energy supply sources and employing demand-efficient building techniques and technologies; and
- Biodiversity and habitat enhancement through appropriate and native landscaping.

To achieve the Desired Outcomes development within the Cassey, Davilak and Mt Henry Quarters (that is the Quarters within the City of South Perth) is expected to reflect best practice, with a design rating of 5 Stars under the national rating scheme of the Green Building Council of Australia. Within the Kintail and Ogilvie Quarters (that is the Quarters within the City of Melville) development is expected to achieve a design rating of 4 Stars under the national rating scheme of the Green Building Council of Australia.

RONTAGE BUILD OU' - STAGE TWO -

of building

- 11.1 All non-residential development shall provide end of trip facilities comprising one change room per storey of each storey of the building which comprises non-residential land uses. Change rooms shall comprise lockers, towel drying racks and be located to enable privacy.
- 11.2 All non-residential development shall provide end of trip facilities comprising one shower for every ten bicycle parking bays required under Clause 18.7, with a minimum provision of one shower facility in any one non-residential development.
- 11.3 Where bicycle parking is provided in accordance with Clause 18.7 and consistent with Clause 11.1, a locker must be provided for every bicycle parking bay provided. Lockers shall be well ventilated and be of a sufficient size to allow the storage of cycle attire and equipment.
- 11.4 All non-residential development shall provide bays for the exclusive use of charging electric cars at a rate of one bay in every 25 bays required in accordance with Clause 18.7. Electric charging bays shall be located near to stairwells or elevators to encourage greater use of sustainable transport types.
- 11.5 All new development shall be designed to maximise passive solar principles for heating, cooling, ventilation and energy conservation. East and west facing glazing shall be minimised and shading devices shall be employed to reduce heat loads within buildings and reduce the need for air-conditioning systems. All buildings shall be designed to enable access to natural light and cross ventilation. At a minimum, all new development within the Cassey, Davilak and Mt Henry Quarters (that is the Quarters within the City of South Perth) shall achieve a 5-Star Green Star design rating and within the Kintail and Ogilvie Quarters (that is the quarters within the City of Melville) shall achieve a 4-Star Green Star design rating under Green Building Council of Australia. In Q3, Q4 and Q5, new development excludes development which would otherwise be exempted from assessment under the City of South Perth environmentally sustainable buildings policy. In the M10 and M15 areas, as evidence in support of compliance with the required rating. Applicants shall submit as part of their development application either a Green Star Design Review certificate or a qualified consultant's report supporting the developments achievment of the required level of performance. Under either approach any development approval granted will be conditional upon submission of a Green Star certificate, prior to commencement of the development, which confirms achievement of the required rating.

GROUND LEVEL BUILD OUT - STAGE ONE -GROUND LEVEL BUILD OF - STAGE TWO

the CBACP area.

Desired Outcomes

to enable long term redevelopment at a scale which is envisaged for the

centre including structural treatments that enable taller development at

Similarly, where development does not propose to achieve the preferred

land uses in the first instance, the design of such development should

allow conversion at a later date (i.e. providing taller ceilings to enable

commercial retrofits for interim residential uses).

13.

Adaptability

Element	Desired Outcomes	Requirements
		11.6 In the H4 and H8 areas, as evidence in support of compliance with the required rating, as a minimum applicants shall submit as part of their development application a report from a Green Building Council of Australia qualified consultant demonstrating that the proposal will achieve the required level of performance. In these areas (H4 and H8) any development approval granted will be conditional upon the development being designed and constructed to include the elements identified in the supporting consultants report.
		11.7 Additionally, in Q3, Q4 and Q5, development designed in accordance with Residential Design Codes Vol.2 Element 4.15 and 4.16 in respect to energy efficiency and water management.
Element	Desired Outcomes	Requirements
12.	DO 12	12.1 All new development adjoining Canning Highway or Manning Road or adjacent to the

Kwinana Freeway shall be designed to achieve appropriate acoustic protection from Mixed use and high density environments can be vibrant and exciting noise generated by traffic including utilising double glazing or acoustically protected places, but will also generate a variety of noises which are not common window frames, walls and ceilings. in suburban areas.

- 12.2 All residential development in buildings adjoining Canning Highway or Manning Development, along with meeting the basic requirements of noise Road or adjacent to the Kwinana Freeway shall have a notification applied to the attenuation set out under the relevant Legislation, should consider title and any created strata title pursuant to section 70A of the Transfer of Land additional measures to both inform and protect the future occupants of Act 1893, together with section 165 of the Planning and Development Act 2005 to inform prospective land owners and residents of the likelihood of higher noise levels associated within the inner city environment.
 - 12.3 In addition to 12.1 and 12.2, in Q3, Q4 and Q5, development designed in accordance with Residential Design Codes Vol.2 Element 4.7.

D0 13	13.1 Where a development is proposed to be staged, future development plans shall be
It is recognised that all developers may not be able to achieve the	submitted with the Development Application providing detail of the proposed timing
extent of development envisaged in the centre in the immediate	and engineering certification of the ability of the designs to achieve the proposed
short term. Developers will nevertheless be encouraged to be part of	future development.
the development of the precinct by way of adaptable development.	13.2 Buildings shall be designed to be adaptable to a variety of uses where the initial
Applicants shall propose built form which is designed in such a way as	use is not a preferred use or would not fully achieve the Desired Outcomes of a

Requirements

- use is not a preferred use or would not fully achieve the Desired Outcomes of a particular site. Development plans submitted with the application shall provide details of the adaptability of the development and the proposed and future use of the development.
- 13.3 In the case of Clause 13.2, where a development comprised an interim use and was later converted to the use indicated in the original planning application, no change of use application is required.

Table 2 continues on next page

Figure 13

Adaptable development solutions for staged

Public Spaces

Objective - To provide interesting and interactive public spaces throughout the CBACP area by developing unique spaces and areas of focus

Land developers have an opportunity to contribute to the sense of place by providing interesting artworks, spaces and ensuring adequate lighting is provided.

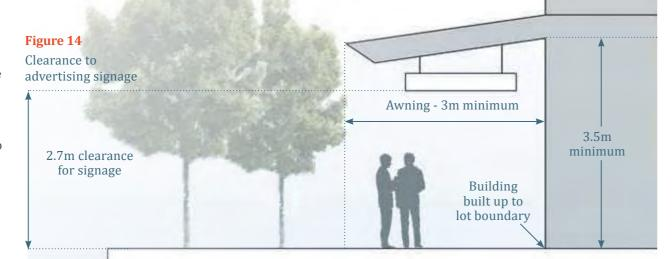


Table 3 Public Spaces

Element	Desired Outcomes	Requirements
14. Street Edges	Uses that promote activity can sometimes also create issues with fluid movement for users. Development within the centre should always consider the restrained use of signage and advertising, particularly portable signage which is placed along pedestrian footpaths. Alfresco areas require approval by Council and should not be approved without consideration of appropriate through movement.	 14.1 Development adjacent to street edges shall ensure that adequate access is provided for pedestrian traffic. Alfresco dining areas shall provide unimpeded through access under awnings/colonnades to protect pedestrians from the elements. In Q3, Q4 and Q5, development designed in accordance with Residential Design Codes Vol.2 Element 3.7. 14.2 Advertising signage shall be restrained and not superfluous to the needs of development. Signs above footpaths shall have a minimum clearance of 2.7 metres to the verge level as per Figure 14.
Element	Desired Outcomes	Requirements
15. Level Changes	The centre shall be an inviting and user friendly place for all members of the community and universal access/accessibility shall be provided for all developments in a variety of ways. Blank facades may affect the vibrancy and activity in an area, or encourage graffiti, and as such design should limit this outcome by considering façade treatments such as wall art, landscaping or furniture.	 15.1 All proposed retaining walls shall be treated with a non-sacrificial anti-graffiti coating to discourage potential graffiti and/or be decorated in such a way as to reduce the effect of blank facades. Landscaping in front of retaining, street furniture and articulation of the wall itself may be utilised as an alternative way of treating blank walls. 15.2 All development shall provide universal access in accordance with relevant codes and standards. Innovative design features for ramps are encouraged to make universal access an integral part of design.
Element	Desired Outcomes	Requirements
16. Fencing	DO 16 Fencing should be designed to be aesthetically pleasing to all users who can see it and should be treated in the same way as blank facades (see Element 14).	16.1 All proposed fencing which is visible from a public place shall be treated in the same way as required in Clause 15.1. Fencing shall be of a high quality on both sides.
		Table 3 continues on next page

(cont.

Element	Desired Outcomes	Requirements
17.	DO 17	17.1 Artwork associated with all proposed development is encouraged.
Public Art	To provide for an exciting and	$17.2 \ \ All \ development \ which is \ greater \ than \ \$1 \ million \ in \ total \ capital \ cost \ of \ development \ shall \ contribute \ 1.0\% \ of \ the \ total$
	enticing public realm which	capital cost of development to a CBACP wide public art fund. The fund is to be used solely for the development of a
	supports the extensive growth of the	strategy and acquisition of public art works to be displayed within the CBACP area. Alternatively the developer may
	CBACP area.	propose to provide on-site public art works which are integrated into the design of the development. Any public art
	To promote cultural vitality within	proposed shall form part of the development application to be considered by the Design Advisory Group.
	the CBACP area.	17.3 Notwithstanding Clause 17.2, the total cost liability for contribution to the public art fund shall be capped at \$500,000.

Figure 15 Parking and Servicing Car parking areas concealed from public view by sleaving with active uses Objectives - To ensure such as food and beverage outlets that adequate vehicle parking and access is provided for multi- storey Street ___ development, to ensure Façade that off-street parking is linked to pedestrian routes and to ensure car parking and servicing activities do not dominate the street. Screening to public realm Commercial uses at grade

(cont.)		
Element	Desired Outcomes	Requirements
18. Parking	Parking is an important element to consider for development, and considerable analysis has been undertaken to respond to this need. Parking should be provided to ensure that the CBACP area can provide for its residents and guests, but should balance this need with a need to discourage private vehicle travel generally. Alternative transport is encouraged by way of providing for bicycle parking and storage, and motorcycle and scooter parking. Basement and multi storey car parks can present long blank walls to the street, or a gap with undesirable views into the basement car park, which should be avoided.	18.1 Basement car parking or parking sleaved by other uses is encouraged within the CBACP area. All parking areas shall be well lit and clearly signed. In the M10 and M15 Zones in Q3, Q4 and Q5, all parking areas other than for visitors or commercial deliveries shall preferably be provided in a basement, or if not, then shall be concealed within the building behind residential or non-residential floor space. In Q3, Q4 and Q5, vehicle access designed in accordance with Residential Design Codes Vol.2 Element 3.8. 18.2 Unbundled or reciprocal or shared car parking is recommended in the M15 Zones. Where reciprocal parking is provided for shared public and private use, signage shall be clear. 18.3 Car parking and motorcycle/scooter parking for residential development shall be provided as follows; Dwelling type

which will reduce the visibility of car parking areas from the street.

18.9 Where at-grade car parking is proposed as an interim measure prior to full development of the CBACP area in accordance with the Requirements of Element 13, the use of landscaping or other methods of screening shall be provided. Also encouraged is the use of shade structures, which may integrate solar panels, shade trees, landscaping, screen panels or innovative screening such as artworks

18.10 Where basement or multi-level car parks are proposed, effective screening techniques such as planting, semi-transparent fences or

screens shall be used with a preference to sleave car parking areas with active land uses as per Figure 15.

Element	Desired Outcomes	Requirements
19. Servicing and Functionality	Servicing of the CBACP area should occur outside of busy periods and as a preference should occur via underground or basement service areas. Individual residential developments should be provided with adequate storage facilities for the storage of bikes and other household items. Services design, such as power and gas, should consider precinct wide safety including appropriate physical separation, venting and ventillation as required.	 19.1 The design of service entrances and delivery docks shall be undertaken in conjunction with adjoining properties where possible. Loading areas at grade which are visible from public areas are not permitted. 19.2 Large entry ways to loading areas will not be permitted along linking pathways as identified in Element 5. 19.3 Developments within the M15, M10 and H8 Zones shall provide for all management of waste wholly within the development site, including the ability for service vehicles to circulate within the development. No on-street waste collection areas are permitted within the M15, M10 and H8 Zones. In Q3, Q4 and Q5, development designed in accordance with Residential Design Codes Vol.2 Element 4.17. 19.4 Applicants within the M15, M10 and H8 Zones shall provide a Movement Summary in their written Statement of Support which provides the design intent behind the development of the site in relation to pedestrian access points, access to parking and cycling, pedestrian and cyclist pathways, loading areas and waste management. 19.5 In Q1 and Q2, all residential developments shall comprise an enclosed, lockable storage area, with a minimum dimension of 1.5m with an internal area of at least 4m2, for each grouped or multiple dwelling(s). In Q3, Q4 and Q5, development designed in accordance with Residential Design Codes Vol.2 Element 4.6.

Safety and Security.

Objective - To ensure a well-integrated urban form that provides a safe environment for all users by maximising visibility and surveillance, increasing and activity and maximising connections between Quarters, and clearly defining private and public

Table 3 continues on next page

Table 3 continues on next page

Bonus Provisions

For properties within the M15 or M10 Zone consideration of greater height than permitted in Element 3 may be approved where:

• relevant Desired Outcomes of all Elements are met or exceeded; and

was by the second of the secon

- exemplary design is proposed in the opinion of the Design Advisory Group; and
- the development includes the provision of a significant benefit to the community.

Notwithstanding, in the M10 zone the maximum bonus height is five additional stories in:

- the quarters of the Davilak and Cassey (those quarters within the City of South Perth); and
- the quarters of Kintail and Ogilvie (those quarters within the City of Melville) for any lot(s) that interfaces (either opposite or adjacent to) the H8 and H4 zones.

Applicants seeking variation of development requirements in accordance with Element 21 and 22 are required to submit a report demonstrating the exemplary nature of the design and, where relevant, the proposed provision of a community benefit which is proportionate to the extent of the bonus being sought and how that community benefit will be guaranteed into the future.

Applicants shall respond to the requirements of Element 21 and Element 22 to be eligible for bonus provisions.

Element	Requirements
21. Development	21.1 Exemplary design is proposed in the opinion of the Design Advisory Group and the relevant Desired Outcomes of all Elements are met or exceeded; and
Bonus based	21.2 For development in the M15 Zone, the site shall have a minimum area of 2,600 m2; or
on Design	21.3 For development in the M10 Zone, the site shall have a minimum area of 2,000 m2.
Considerations	21.4 In addition to Clause 21.1 and Clause 21.2 or 21.3, the applicant proposes the following:
	21.4.1 The proposed development has been designed with regard for solar access for adjacent properties taking into account outdoor living areas,
	major openings to habitable rooms, solar collectors and balconies.
	21.4.2 The proposed development meets or exceeds a 6 Star design rating under the Green Building Council of Australia or other equivalent rating
	system for the Cassey, Davilak, and Mt Henry Quarters (that is the Quarters within the City of South Perth) or 5 Star Green Star design rating
	under the Green Building Council of Australia for the Kintail and Ogilvie Quarters (that is the Quarters within the City of Melville). As evidence
	in support of compliance with the required rating, applicants shall submit as part of their development application either a Green Star Design
	Review certificate or a qualified consultant's report supporting the developments achievement of the required level of performance. Under
	either approach any development approval granted will be conditional upon submission of a Green Star certificate, prior to commencement of
	the development, which confirms achievement of the required rating.
	21.4.3 A traffic statement is submitted showing that the additional floorspace allowed will not unduly impact on the surrounding centre.
	21.4.4 The proposed development includes the provision of infrastructure which supports area wide resource efficiency, such as plant and equipment
	required to reduce the demand for either building or area wide service infrastructure.
	21.4.5 In addition to the requirements of Element 10, proposed development within the Kintail and Ogilvie Quarters (that is the Quarters within the
	City of Melville) demonstrates a mitigation of urban heat island effects through the provision and maintenance of landscaping which includes
	the planting of mature shade trees.

(cont.)

al state to the late of the la

Element	Requirements
22.	22.1 The proposed development, meeting all other requirements, provides a community benefit for the users of the CBACP area in proportion to the
Development	additional development being proposed by achieving at least 4 of the following:
Bonus based	22.1.1 Design comprising high quality active street frontages, furniture and landscaping which contribute to the character of the centre and are kept and
on Community	maintained by agreement with the owners and/or strata company of the building in perpetuity.
Considerations	22.1.2 Provision of landscaped spaces and/or other facilities accessible to the public such as rooftop and/or podium level gardens and/or incidental
	recreation spaces and/or equipment and entertainment facilities such as rooftop cinema.
	22.1.3 Provision of public facilities such as toilets, showers and sheltered bike storage.
	22.1.4 Affordable housing provided as part of an affordable housing scheme and ceded to the Department of Housing or relevant not-for-profit organisation.
	22.1.5 Improvement to pedestrian networks or the ceding, free of cost, of pedestrian linkages which contribute to the overall character and connectivity of the centre.
	22.1.6 Provision of view corridors and/or mid-winter sunlight into adjacent properties, particularly where public spaces are provided.
	22.1.7 Provision of community, communal and/or commercial meeting facilities.
	22.1.8 The development comprises a hotel.
	22.1.9 The development comprises an aged care facility.
	22.1.10 Where the development includes a lot boundary that adjoins Canning Highway and where road widening is required adjoining Canning Highway; the
	applicant proposes to cede land adjoining Canning Highway free of charge to the State of Western Australia for the purposes of road widening. In such case, the area ceded will be included in the total area calculations for the purpose of Clause 2.2 and 2.3 and/or Clause 21.2 and 21.3.
	22.1.11 The provision of car parking for public use beyond the users of the building, where such bays are ceded to the relevant Local Government free of charge or where such bays are unbundled from private ownership and are permanently made available to any user of the CBACP area by deed or
	agreement with the Local Government. In Q1 and Q2, Element 22.2.11 is only applicable where car parking is capped in total in accordance with
	Clause 18.3 and 18.4.
	Clause 18.3 and 18.4.

8 Interpretations

Activation

Means to make active, to cause (a place) to function in a way which encourages diverse human activity by encouraging multiple opportunities to sit and stay, engage with adjacent land uses; to cause a building to be visually and physically open in appearance; to avoid blank walls and high fences and non-permeable structures at street frontage.

Affordable Housing

Means dwellings which households on low-to-moderate incomes can afford, while meeting other essential living costs. It includes public housing, not-for-profit housing, other subsidised housing under the National Rental Affordability Scheme together with private rental and home ownership options for those immediately outside the subsidised social housing system.

Awnings

Means a covering attached to the exterior wall of a building for the purposes of shade and/or shelter and can be composed of fabric or metal or a combination of both, and may also be an integral part of the building construction in the form of a colonnade or similar facade treatment.

Facade

Means one exterior side of a building and can mean the exterior on the front, side and rear of the building.

Fenestration

Refers to the design, construction, or presence of openings in a building. Fenestration includes windows, doors, louvers, vents, wall panels, skylights, storefronts, curtain walls, and slope glazed systems.

Height

1. In metres

In relation to a building, means the distance measured from the mean natural ground level of that part of the land on which the building is erected to the highest point of any part of the building above it but does not include:

- (a) Any lift plant, water tower or similar utility services, not exceeding 3.0 metres in height measured from the finished floor level of the roof deck.; or
- (b) Any architectural feature or decoration, other than a free-standing sign, not used for any form of accommodation, or any open roofed structures which (in Q1 and Q2 is required to be) is open on three sides and does not exceed 3.0 metres in height measured from the finished floor level of the roof deck, which may be developed to provide recreation and open space opportunities for building occupants which may be approved by the decision maker.

2. In storeys

Does not include a basement

Housing Diversity

Means the provision of a variety of lot sizes, dwelling sizes, dwelling types and dwelling facility options which by their variation provide for diverse choices in housing and which, due to the variety, provide multiple pricing options.

Mezzanine

For the purposes of the provisions (relating to Q1 and Q2) of the Canning Bridge Activity Centre Plan, is limited to meaning a habitable space between two storeys that is:

- (a) Accessible only from the apartment space or storey area immediately below;
- (b) Limited in area to no more than one third of the floor space area it is located within;
- (c) Designed in a manner which ensures the mezzanine space is open to the floor area below and;

(d) Of an overall height and design which ensures that the space does not appear as a separate floor in the external elevations of the building.

Place

In Part 7 (Heritage Protection) has the same meaning as it has in the Heritage Act 2018';

Place means an area of land sufficiently identified by survey, description or otherwise as to be readily ascertainable, and includes —

- (a) an area of land situate below low water mark on the sea shore or on the bank of tidal waters, or in the bed of any watercourse, lake or estuary; and
- (b) any works or buildings situated there, their contents relevant to the purposes of this Act and such of their immediate surroundings as may be required for the purposes of the conservation of those works or buildings; and
- (c) as much of the land beneath the place as is required for the purposes of its conservation.

Podium

Means the ground and lower levels of a multistorey building that provide activation and interest at the pedestrian scale, above which all taller development is setback from the street.

Public Parking

Means any land or building or part of a building open to the public generally for the parking of vehicles for which payment of a fee or charge may be required.

Reciprocal parking

Means where parking is provided which allows parking bays to be used for more than one type of parking over any given period and is likely to include different uses such as office and residential that will generate parking demand at different times and where it can be demonstrated that this will result in more efficient use of parking resources. In such a case the parking bay may be identified for

the exclusive use of one user within a defined period of time, similar to residents parking permits which reserve certain bays for exclusive resident use in overnight periods, and be publicly available at other times and can be allocated time limits in the same way as on-street parking. Such parking would need to be accessible to the public and not located behind security doors of any kind.

Retail

Means the sale or hire of goods or services to the public.

Solar collectors

Solar collecting components of the following: thermal heating systems, photovoltaic systems and skylights.

Statement of Support

Means the written document which provides a statement of design intent and provides information to the decision maker regarding the ability of the application to meet the Requirements and/or Desired Outcomes of these Guidelines.

Storey

Has the same meaning as 'Storey' in the National Construction Code Series (Building Code of Australia Class 2 to Class 9 Buildings), and means a space within a building which is situated between one floor level and the floor level next above, or if there is no floor above, the ceiling or roof above, but not-

- (a) A space that contains only -
 - A lift shaft, stairway or meter room: or
 - i) A bathroom, shower room, laundry, water closet, or other *sanitary compartment*; or
 - i) Accommodation intended for not more than 3 vehicles; or
- (iv) A combination of the above; or
- (b) a mezzanine.

(c) any part of a building between two floors that is 50% or more below ground level

Tourist Accommodation

Means any land or building used for human habitation on a temporary basis, with ancillary amenities such as Café / Restaurant, laundry and cleaning services. The term includes motel and serviced apartment and the like, but does not include Hotel, Residential Building or Bed and Breakfast Accommodation.

Tower

Means the upper levels of a multistorey building, which usually comprise of similar building setbacks.

Unbundled parking

Means parking where parking spaces are rented or sold separately, rather than automatically included with the rent or purchase price of a residential or commercial unit. When parking is unbundled, the price of the parking space(s) is separated from the rent or purchase price and allows residents to pay only for the amount of parking that they need. Parking which is surplus to needs can then be used for public parking purposes and can be allocated time limits in the same way as on-street parking. Such parking would need to be accessible to the public and not located behind security doors of any kind.





Contents Part Two – Explanatory Section

1.	Introduction	48
	1.1 The Journey So Far - looking back	49
	1.2 Purpose	49
	1.3 How to read this Activity Centre plan	50
	1.4 Consultation	50
	1.5 Canning Bridge Precinct Vision	52
2.	The Activity Centre Plan in Summary	53
	2.1 Place; Making	54
	2.2 Key Information about this Activity Centre Plan area	55
	2.3 Quarters and their character	56
3.	Centre Context	62
	3.1 Regional Context	62
	3.2 Local Context	66
	3.3 Planning Framework	67
4.	Movement	68
	4.1 Regional Movement Perspectives	68
	4.2 Local Movement Perspectives	70
	4.3 Transport Demand	77

5.	Activity	82
	5.1 Land Use Activity	82
	5.2 Diversity Target	82
	5.3 Retail Sustainability	83
	5.4 Employment Self Sufficiency	83
	5.5 Housing Density	84
6.	Urban Form	84
	6.1 Place Vision	85
	6.2 Urban Form Guidelines	95
	6.3 Performance Bonuses	96
7.	Sustainability and Resource Conservation	96
	7.1 Environment and Heritage Management	96
	7.2 Climate Change and Sea Level Rise	97
	7.3 Services Infrastructure	98
	7.4 Precinct Wide Sustainability	100
8.	Implementation	102
	8.1 Statutory Planning Context and Operation	102
	8.2 Land Use and Development	104
	8.3 Development Staging	104
	8.4 Infrastructure	110
	8.5 Actions	114
	8.6 Developer Contributions	115

able I	larget mode splits for Canning Bridge Activity Centre Plan Area	/0	Figure 8	Local Context	64
able 2	Non-residential Land Use Activities - Existing	82	Figure 9	Social Infrastructure	65
able 3	Non-residential Land Use Activities - Future	82	Figure 10	Broad current regional transport flows	69
able 4	Employment	83	Figure 11	Indicative 2031 regional transport flows within the	
able 5	Employment by Quarter	83		Canning Bridge Activity Centre Plan area 2031	69
able 6	Estimated Dwellings and Residential Population	84	Figure 12	Canning Bridge Activity Centre Plan Area Movement Network Plan	71
able 7	Energy Demand	101	Figure 13	Indicative sketch – Canning Bridge Station Interchange	72
able 8	Infrastructure Upgrade Cost Estimates	101	Figure 14	Indicative cross section – Canning Highway	73
able 9	Development Staging	108	Figure 15	Indicative cross section – Canning River Bridge	73
able 10	Critical transport infrastructure (short term, 0-10 years)	109	Figure 16	Indicative cross section – Manning Road	74
able 11	Critical services infrastructure (short term, 0-10 years)	110	Figure 17	Indicative cross section - Public Transport Boulevards	74
able 12	Critical community infrastructure (short term, 0-10 years)	111	Figure 18	Indicative cross section – Local Connectors	75
able 13	Necessary transport infrastructure (medium term, 11-20 years)	111	Figure 19	Indicative cross section – Local Access ways	75
able 14	Necessary services infrastructure (medium term, 11-20 years)	112	Figure 20	Indicative cross section – Active Pathways	76
able 15	Necessary community infrastructure (medium term, 11-20 years)	112	Figure 21	Trip generation and private vehicle demand - current zoning	
able 16	Supporting transport infrastructure (long term, 21+ years)	113		potential vs implementation of Canning Bridge Activity Centre Plan	76
able 17	Supporting services infrastructure (long term, 21+ years)	113	Figure 22	Current Public Transport Accessibility Level	78
able 18	Supporting community infrastructure (long term, 20+ years)	113	Figure 23	Pedestrian Network Plan	80
able 19	Development Contribution Plan Items	116	Figure 24	Cycle Network Plan	81
igure 1	The Canning Bridge Activity Centre Plan	48	Figure 25	Retail Offer in proximity to the Canning Bridge Activity Centre	
igure 2	Canning Bridge Activity Centre Plan Study Area	48		Plan Area	83
igure 3	Consultation Summary	51	Figure 26	Land Use, Built Form and Zones	88
igure 4	Canning Bridge Activity Centre Plan Study Consultation Summary	52	Figure 27	Wastewater catchments	99
igure 5	Canning Bridge Activity Centre Plan Quarters	53	Figure 28	Statutory Implementation Pathway	102
igure 6		63	Figure 29	Development Staging	105
igure 7	Directions 2031 Regional Context	64	Figure 30	Eastern Quarters	106
igui C /	Directions 2001 (regional context	01	Figure 31	Western Quarters	106

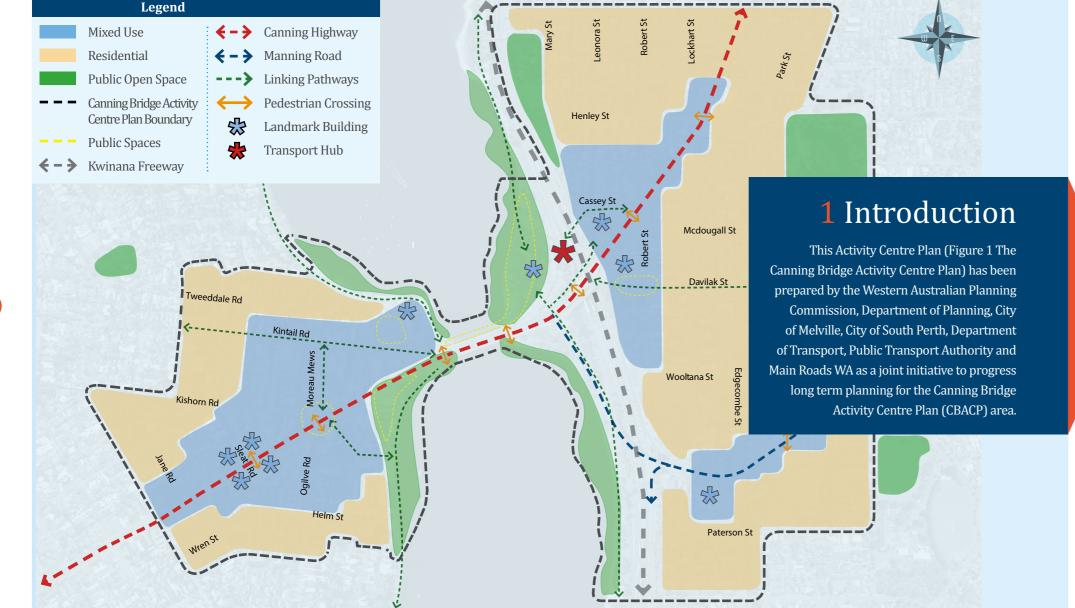


Figure 1 The Canning Bridge Activity Centre Plan

1.1 The Journey So Far - looking back

In August 2010 the Western Australian Planning Commission (WAPC) released *Directions 2031 and Beyond: Metropolitan Planning Beyond the Horizon* to guide development within the Perth Metropolitan Region and to manage the significant population projections for Perth in the period to 2031.

This policy document, based on the identified six key themes of a liveable, prosperous, equitable, accessible, green and responsible city, was developed with significant community and stakeholder input. Also released in 2010 was the WAPCs *State Planning Policy 4.2 : Activity Centres for Perth and Peel* (SPP).

Prior to this, in 2007, the Southern Suburbs railway passenger service from Perth to Mandurah was completed including a new bus/rail interchange at Canning Bridge which emerged as a significant node in the public transport network, servicing the highest frequency bus routes in the metropolitan region and high frequency train services to and from the Perth Central Business District (CBD).

The CBACP area was subsequently identified in the SPP as a District Centre/activity centre where community services, higher density housing, employment and a range of mixed use activities are encouraged to accommodate some of Perth's expected growth in the years to 2031 and beyond.

Within this same time frame, between 2004 and 2008, the Cities of South Perth and Melville independently undertook various consultations with their communities regarding future planning for their broad Local Government areas inclusive of the CBACP area.

In 2008, the Cities joined together with the WAPC/Department of Planning (DoP), to prepare a unified *Canning Bridge Precinct Vision* (Vision) for the CBACP area. The Vision was intended as recognition of the strategic nature of the activity centre and looked to provide a way forward to facilitate transit oriented development with significant growth in population and employment. The Vision was endorsed and released in June 2011.

In accordance with the endorsed Implementation Plan of the Vision, the Cities and the WAPC/DoP, as well as the Transport Portfolio (the Department of Transport – DoT, Public Transport Authority – PTA and Main Roads WA – MRWA), have joined together to deliver an Activity Centre Activity Centre Plan under the SPP.

1.2 Purpose

The purpose of this Activity Centre Plan is to provide a guiding framework for development of the Canning Bridge Activity Centre (as defined under SPP 4.2). The study area is broadly defined as a walkable distance from the Canning Bridge railway station (Figure 2 Canning Bridge Activity Centre Plan Study Area).

The plan has been developed considering the actual capacity of the centre to deliver urban growth and the implications of delivering that growth in a staged and coordinated manner. The Activity Centre Plan is thus intended to provide a framework for orderly improvements to land in the centre over time, in advance of proposals and to ensure that infrastructure is planned and maximised ready for the improvements being proposed.

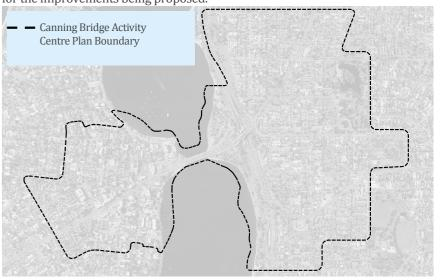


Figure 2 Canning Bridge Activity Centre Plan Study Area

1.3 How to read this Activity Centre Plan

This Activity Centre Plan details the basis for the guiding framework which has been developed for the CBACP area. Part Two of the Activity Centre Plan (this Part) is set out in 8 chapters. It is important to read this Activity Centre Plan with Part One which sets out the statutory planning provisions and Design **Guidelines** which will achieve quality development of the area.

Chapter 1 and 2 of Part Two provide the background and key information about the CBACP. These chapters will provide a broad understanding of the overall Activity Centre Plan and can be read in conjunction with four simple Activity Centre Plan illustrations to give a good understanding of the desired outcomes for the CBACP area. Detailed information can be found in the following Chapters.

Chapters 3 to 7 of Part Two are in a format consistent with the five key topics of activity centre planning as outlined in the SPP: activity; movement; urban form; resource conservation; and implementation.

Chapter 8 includes guidance to local authorities and other agencies on the implementation pathway required to support the delivery of the Activity Centre Plan, including recommended amendments to relevant statutory documents and arrangements for managing, staging and funding development.

The Activity Centre Plan is applicable to all development within the Activity Centre Plan area boundary, and its intent should be considered in decision making both within and surrounding the boundary.

In the preparation of this Activity Centre Plan, significant focus has been placed on establishing a realistic and implementable plan for the CBACP area and, as a result, the CBACP provides a series of solutions which will enable delivery of the built and community aspects of the plan.

1.4 Consultation

Planning for the CBACP area, both directly and as part of broader local government planning activities has been occurring since as early as 2004. Extensive consultation led to the endorsement of the Vision and has been the basis for ongoing and extensive communications as part of the preparation of this Activity Centre Plan (Figure 3 Consultation Summary).

Whilst engagement with the community and agency stakeholders in the preparation of the Vision was substantial, it was recognised that additional engagement was required with the community to obtain a better understanding of some of their expectations for the resultant urban form.

Notwithstanding the extent to which prior engagement has occurred, a number of key concerns continue to be communicated by the community which can be summarised as follows:

- The quantum of expected population growth
- The scale of proposed development, particularly heights and the impact of
- The implications of resident and workforce population growth on traffic
- Community access to open space
- General amenity

These concerns have continued to be a critical consideration in the development of the CBACP, whilst at the same time being balanced against the broader strategic needs/goals for the metropolitan area of Perth. As such a community consultation program was established for the preparation of the CBACP (Figure 4 Canning Bridge Activity Centre Plan Study Consultation Summary) to communicate the current strategic framework, discuss the technical learnings from investigations such as transport analysis and discuss expectations for the future urban form required to meet growth demands.

		The Journey So Far		
City of Melville		Consultation		City of South Pertl
		2004 -2008 Consultation with the community and stakeholders. Included Precinct Planning strategies for Canning Bridge Rail Precinct	+	Strategic Plan
Melville Visions	→	2005 - 2006 Major Community Dialogue with Residents. Focus Groups, Surveys, Community Meetings	+	Community Engagement Project Canning Bridge and South Pertl Rail Station
Community Plan	→	2006 - 2007 Analysis of Community Aspirations. Focus Groups, Community Meetings, Surveys	+	
Community Information Day	→	2008 Information collection and engagement to begin project	+	Community Information Day
Neighbourhood workshops for Local Planning Strategy	→	2008 Major Community engagement workshops to discuss Local Planning Strategy. Information provided on Canning Bridge	+	
		Our Vision Ahead, community planning project with extensive consultation involving public workshops, focus groups, online surveys, survey hand-outs at City of South Perth events and a community conference	+	Our Vision Ahead
Suburb Workshops	→	2009 Workshops with Neighbourhood Champions for Neighbourhood Planning. Information provided on Canning Bridge		
Melville Stakeholder Workshops	→	2008 - 2009 Workshops with Stakeholders within the Canning Bridge Rail Station Precinct	+	South Perth Stakeholder Workshops
Canning Bridge Precinct draft Vision Advertising	→	2010 Opportunity for all interested Residents, Businesses, Landowners and other stakeholders to comment on the draft Vision	+	Canning Bridge Precinct draf Vision Advertisinş
Accept Submissions	→	Comment from Interested Parties Collate, consider and integrate submissions from interested parties	+	Accept Submissions
Canning Bridge Precinct Vision presented to City of South Perth for Endorsement	→	Revise Vision taking into consideration input from submissions and Local Government resolutions	+	Canning Bridge Precinct Vision presented to City of South Perth for Endorsemen
		Final Canning Bridge Precinct Vision presented to Western Australian Planning Commission for Endorsement		
		Project Working Group formed with representation from Department of Planning, Transport Porfolio agencies, City of Melville and City of South Perth to undertake next stage of planning		
		The Canning Bridge Activity Centre Plan Study Process		
Implementation Plan initiated	→	Further studies being undertaken including preparation of Development Guidelines, transport studies, environmental studies, and parking and access studies	+	Implementation Plan initiated

Figure 3 Consultation Summary

1.5 Canning Bridge Precinct Vision

The Vision for the CBACP has been formed through ongoing consultation with the community and stakeholders since 2008.

Through the preparation of the CBACP, this Vision has been reinforced and can now be represented spatially.

The Canning Bridge Precinct Vision Statement is as follows;

The Canning Bridge precinct will evolve to become a unique, vibrant, creative community centered on the integrated transport node of the Canning Bridge rail station. The precinct will be recognised by its unique location, its integrated mix of office, retail, residential, recreational and cultural uses that create areas of excitement, the promotion of its local heritage and as a pedestrian friend; y family enclave that integrates with the regional transport networks and as a pedestrian friendly enclave that integrates with the regional transport networks while enhancing the natural attractions on the Swan and Canning Rivers'



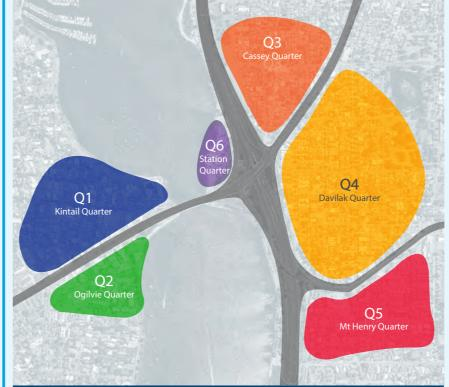


Figure 5 Canning Bridge Activity Centre Plan Quarters

2 The Activity Centre Plan in Summary

The 2011 release of the Canning Bridge Precinct Vision heralded a new outlook for the CBACP area. The Vision established the desire for a unique, vibrant and creative community, building on its natural economic and physical competitiveness. The Vision highlighted the positive contribution that the CBACP could make to the overall population and employment growth challenges which were identified in Directions 2031 and reinforced the expectation that the area could be established as a growth centre well in advance of many of the others identified.

Key elements of a plan for the CBACP area were proposed during the preparation of the Canning Bridge Precinct Vision. During the course of preparing the CBACP, these proposed outcomes were tested.

The key elements included:

• substantial redevelopment opportunities with an increase in residential densities and building heights subject to performance based streetscape and built form design guidelines;

"Meet district levels of community need and enable employment, goods and services to be accessed efficiently and equitably by the community.

- promotion of sustainable building types and uses which support the
- creation of a town square and central community hub in Applecross;
- opportunities for new commercial development adjacent to the freeway in Como in the longer term, including limited development on the foreshore;
- enhancement of streetscapes and foreshore reserves, including increasing the size of the foreshore recreation areas;
- improvement in pedestrian, cyclist and kiss'n'ride connections to a new bus/rail interchange and improvement in general pedestrian accessibility within each local government;
- allowance for a future ferry station integrated with the new bus/rail interchange;
- a new traffic connection resulting from the establishment of a third (replacement) structure over the river:
- a relocated/improved bus station and kiss'n'ride access from both sides of the river utilising a local connection through Como; and
- identification of opportunities for improved traffic movement associated with the Canning Highway/Kwinana Freeway interchange.

Whilst the principles behind each of these key elements has been confirmed, the model of development previously proposed has been amended throughout the CBACP preparation process. The amendments have been based on increased rigour and testing of the desired outcomes, including assessment of natural landforms, natural barriers, safety, growth yields, traffic and transport, infrastructure services, commercial opportunities and community input.

g Bridge Activity Centre Plan - **Part Two: Explanatory Section**

Importantly, three key objectives for preparing the CBACP have not changed and are the rationale for undertaking this plan;

- 1. The CBACP is a long term plan some elements may happen in 10 years, some in 20 years, some in 40 years; but the built outcome from the 'whole' of the plan will likely take over 50 years
- 2. Regardless of the size and scale of the CBACP area, good planning dictates that we have an obligation and responsibility to the community of the future to plan appropriately and with foresight. We must plan for the future or we will fail to deliver for the needs of future communities.
- 3. The CBACP area is designated as an activity centre, and the State and Local governments is committed to this for the sake of managing Perth's growth appropriately for future generations.

"Support a wide range of retail and commercial premises and promote a competitive retail and commercial market."

2.1 Place; Making

As indicated, an important part of preparing this Activity Centre Plan was to test and reconsider the Vision which was established. In doing so, the study team looked critically at the objectives from the SPP. Whilst it was recognised that the SPP provides a strong framework to deliver activity and density within activity centres it was noted that the objectives of the SPP were not sufficient to provide for consideration of character and placemaking in those same activity centres.

Recognising this, the CBACP has been guided by the following placemaking principles:

- 1. Recognition of Place: place activation and place management
- 2. Integration of complimentary (mixed) land uses
- 3. Appropriate and safe access to key activity nodes, recreation areas and the rail station

- 4. Sustainability of place, transport and built form
- 5. Crime prevention through environmental design
- 6. Appropriate built form for the CBACP area
- 7. Optimum and appropriate land use mix and density

2.1.1. Character and Function

high frequency public transport."

Importantly, the preparation of the CBACP began with a workshop to reconsider the current character and function of the area, the recognition of the place that already exists in the study area.

vith spaces."

d

at

enous 'place' the analysi

"Plan development in the

Canning Bridge Activity

Centre Planning area

around a legible street

network and quality public

Whilst the Vision discussed the area as one homogenous 'place' the analysis has since recognised the inherent uniqueness of smaller parts of the centre, guided by the barriers created through transport infrastructure and the Canning River. The CBACP is thus overtly recognising those unique areas, and the entirety of the Activity Centre Planning process has recognised these distinct 'Quarters' (neighbourhoods) (Figure 5).

To the West of the Canning River is Q1 and Q2, which represent more intimate residential streets, bounded by the river, divided by Canning Highway and bordered by Ullapool St in the West.

To the East is Q3, Q4, Q5 and Q6, which are bordered by the river and run North South from Cale St to Gentili Way, and as far East as the lots on Ley St. These eastern suburbs have some elevation over the river, and have an aspect to the West which gives good mid-range views across the river.

The recognition of these Quarters enables contextually appropriate urban

design at a local scale, working towards a cohesive and recognisable whole. The urban design of the Centre Planning area provides

sufficient development intensity and land use mix to support and increase design at a local scale, working towards a cohesive and recognisable whole. The urban design of the Quarters will concentrate upon identifying and reinforcing the existing local character of each of the Quarters, and allowing linkages between these

to create a strong local and district scale wayfinding network

Due to the strong North-South influence and boundary of the river, it is proposed that the urban design will aim to unite in a North South direction, Q1 with Q2 (the Western Quarters), and Q3, Q4 and Q5 (the Eastern Quarters), creating local destinations on a neighbourhood level which allow for increased local identity and community functions across these Quarters. Q6 is the central axis, and the importance of its role in centre sustainability will be celebrated.

A detailed discussion on each of these Quarters can be found in chapter below.

2.2 Key Information about this Activity Centre Plan area

Demographically, the entire centre is characterised as an affluent, multi-cultural community which has succeeded itself over generations of development, with long term residents now existing alongside younger generations of families and single residents. The census data shows a slightly maturing population despite being strongly influenced by Curtin University with substantial student residency

Though each of the Quarters is physically quite distinct, and offers varying services and public open space options, the diversity of housing types and styles is quite consistent across the Quarters, comprising remnant 1960's bungalows and newer, higher density and multiple occupancy housing types, although a preference for single residential housing was communicated during consultation. The preference for single, low scale residential housing dictates

"Increase the range of employment within the Canning Bridge Activity Centre Planning area and contribute to the achievement of sub-regional employment self-sufficiency targets." that quality built form outcomes for the centre will be an important measure of success in the future, for both the community and decision makers alike.

As a district centre the CBACP area performs

exceptionally, with a high office tenancy to retail ratio. This mix results in a very efficient use of the available floorspace with a high ratio of employment to floor space compared to other district centres. Its amount of office floor space is competitive with Secondary Centres in the Activity Centres Hierarchy,

"Increase the density and diversity of housing in and around the Canning Bridge Activity Centre Planning area to improve land efficiency, housing variety and support the facilities in the area."

which represents a significant natural advantage to be built upon for employment growth in the centre. The challenge for the centre will be to encourage employment and service opportunities in all Quarters so that each can operate its required role within the collective.

The CBACP area as a whole is significantly affected by the negative effects of the movement network, with the existing infrastructure supporting regional movements on ageing and sometimes sub-optimal assets. However, recognition of the unique Quarters has allowed the focus to move from 'solving' connectivity challenges to embracing difference. Nevertheless, the movement network is a key challenge for amenity and use of the centre and requires clever and innovative solutions to improve the human experience.

Physically the centre offers an outstanding aspect, although not fully exploited.

All Quarters of the centre have excellent access to river views and fall of the land is such that most land within each of the Quarters will have access to views regardless of nearby development. Designing to take best advantage of this has been a key consideration. The River itself provides for extremely high amenity

"Maximise access to and through the Canning Bridge Activity Centre Planning area by walking, cycling and public transport while reducing private car trips."

in the centre and access, recreation and improvement to the River experience represents an opportunity to create a positive legacy of the development of the centre.

Other background investigations suggest that some challenges to the provision of services will need

to be overcome through careful staging of development and infrastructure cost contributions. Sustainable servicing opportunities should be seriously entertained for the centre which will benefit both private and public interests.

In all, the CBACP represents an excellent opportunity to build on a thriving community and deliver a true transit oriented development in close proximity to a large population and the Perth CBD

2.3 Quarters and their character

2.3.1 O1 - The Kintail Quarter

Of the six Quarters in the CBACP area, Q1's existing urban fabric is the most mixed use, with a well-developed retail and commercial centre which has developed historically along Canning Highway. The commercial centre has day to day retail facilities such as supermarkets, post office and convenience stores, along with hospitality facilities such as several bars and restaurants.

Significant elements of the built form are the heritage listed Raffles Hotel and the Tivoli Theatre, and it contains the only high-rise in the CBACP area; the Raffles apartment development. The residential streets are currently generous in scale, with a good coverage of mature plane trees which contribute to a leafy character.

The community identifies Q1 as a place of social gathering, where retail and commercial activity come together. This area is identified as generally being quite 'urban', with fewer open spaces. For these reasons, maintaining the treed nature of the streets, and encouraging good quality hard landscaped gathering spaces will be very important.

Building upon the existing commercial maturity of the Quarter, and the demand for redevelopment here, Q1 will likely lead the built revitalisation of the CBACP

The Place Vision (defining characteristics | activity | urban form)

Q1 will be the premier retail area within the CBACP area. Comprising the largest retail offering, office space, organised entertainment activities such as theatre,



cinema and restaurants, and providing public spaces which are actively planned for events such as markets and sporting and movie screenings, as well as the majority of Civic uses in the Western Quarters, Q1 will be the driving force behind employment opportunities in the CBACP area.

Residential opportunities in the Mixed Use area will be in apartment style, whilst the surrounding urban area will comprise medium to high density housing. Streets will be well treed, and regardless of the type of road will be landscaped

"Q1 will be the premier retail

area and the driving force behind

employment opportunities in the

CBACP area."

to result in intimate, 'human' spaces which belie the taller buildings nearby.

Serviced for active recreation by the riverfront, the community of this Quarter will seek out opportunities for open space in the nearby Q2 and to the Northwest at Heathcote.

The eastern end of Kintail Road and part of Moreau Mews will form the linking pathway which connects Q1 and Q2 through to the Q6. Built form along this spine will be particularly focused on the pedestrian experience with active frontages, sheltered awnings over paths and colonnades and multiple opportunities for rest and respite. Extension of this comfortable pedestrian journey will be expected through to Q6.



"Q2 will be the 'business'

Ouarter, of the CBACP

area and playground of

the Western Quarters."

2.3.2 Q2 - The Ogilvie Quarter

Q2 has a strip of remnant retail and commercial premises which bound the South side of Canning Highway, with some well-known local restaurants located at the eastern edge. Q2 is characterised by a number of office developments extending south along Kishorn and Ogilvie Road.

Overall, the built form is similar to nearby Q1, with a mix of low rise residential developments which have been historically developed, gradually being superseded with increased density by newer, multi storey, multi occupancy residential and commercial developments.

The scale of the residential streets is generous in nature, but does not have as many well established mature street trees as those of Q1. The street trees themselves are peppermint trees, but large areas of trees have been lost to development, and do not provide a continuous avenue treatment throughout.

Much of the social infrastructure for Q2 can be found on the foreshore, namely the Canning Bridge Senior Citizens Club and the Swan River Rowing Club. The foreshore lineal park is well utilised, and provides a valuable link for cyclists and recreational users, and connects with the Q1 and Q6 foreshore via a pedestrian underpass/pathways beneath and along Canning River Bridge.

Proximity to the river and larger areas of open space are recognised as key attractors, whilst safe access to the northern Q1 Quarter is identified as a key challenge.

The Place Vision (defining characteristics | activity | urban form)

Q2 will continue to attract strong growth in office and residential development out to Helm Street in the South. As the 'business' Quarter of the CBACP area, Q2s excellent connectivity to the Perth CBD and Curtin University, as well as Fremantle to the West, will attract businesses seeking to take advantage of the natural amenity of the Quarter and the surrounding residential population for their workforce.

Excellent internet capability through fibre-to-the-premises broadband will support both large scale and smaller offices, as well as working from home for start-up businesses. Small cafes and restaurants will be located here to service the office workforce during the day and the residential community in the evenings.

Innovative, sensitive and well-designed riverfront areas will characterise this as the playground of the Western Quarters, and more active uses will be encouraged at the Rowing Club and along the foreshore.

areas with reasonable access to views. The residential streets are quite open in nature, whilst the major arterial roads of Manning Road and Canning Highway act as significant barriers to Q3 and Q5 at all times of the day.



Streetscapes will be improved to establish a consistency of trees and street furniture, whilst Q2 will generally be characterised by more open streetscapes. However, the spine of Kishorn Road will be developed to contribute to the pedestrian experience as the extension to the pedestrian journey through Q1. Access through to the river from the mid-point of Kishorn Road via a future laneway will create a more direct connection back to the river for the users of Q2, and developers between Kishorn and Ogilvie Roads will be encouraged to extend this laneway opportunity.

The long term reconstruction of the Canning River Bridge will also enable additional connectivity to the north via an improved active underpass to Canning Highway.

2.3.3 Q3 - The Cassey Quarter

Q3 is located on the East of the Canning River and North of Canning Highway. It is directly adjacent to the North South alignment of the Kwinana Freeway and is separated from the Swan River by the Freeway. A pedestrian overpass over the Freeway connects the northern part of Q3 back to the foreshore near Cale Street, directly linking to the Scout Water Activity Centre (former Como Sea Scout Hall).

This area was historically connected to the Rivers edge, and the local residents

share a strong affinity for reconnection with the waterfront in this area.

Q3 is predominantly residential, with small commercial development located at the junction of Henley St and Canning Highway with neighbourhood scale shopping. Generally low rise, housing stock is indicative of grouped housing styles of the 80's and 90's and the area comprises a significantly higher proportion of semi-detached and apartment style housing than the state average (49% compared to WA Average of 11%).

An exceptional existing asset in Q3 is Olives Reserve, which provides a links to recreational and commuter pedestrian and cycle networks located on the foreshore and has excellent views to the River. Adjacent housing has naturally oriented towards these views and the natural landform affords a large number of lots leading back to Canning Highway

> "O3 will be the centre of riverfrom activity for the Eastern Quarters Excellent visual connections will also encourage high end apartmei



The Place Vision (defining characteristics | activity | urban form)

03 will be the centre of riverfront activity for the Eastern Quarters. Access to the river will be via existing and future pedestrian overpasses and Q3 will be connected through Q6 to a vibrant waterfront playground. Excellent visual connections will also encourage high end apartment development

Connection through to the O6 from O1 will be the triumph of the Ouarter, with excellent links to sustainable transport options encouraging young, innovative, technology savvy professionals to live car free near their workplace and recreation destinations. Working from 'home' in shared office spaces will be encouraged here as broadband connectivity improves and technology based enterprises remove the need to be office based. Student housing will also continue to be in strong demand, so a variety of apartment options will be available.

uses. The high frequency public transport corridor through the CBACP area will deliver a central hub of activity, day and night.

2.3.4 04 - The Davilak Quarter

Q4, located south of Canning Highway and between Q3 and Q5, is a quiet and almost entirely residential area dominated by single and grouped dwelling developments. Commercial activity

is notably absent, with a few commercial uses along Canning Highway at Henley Street and a mixed use development proposed on Manning Road at the corner of Lev Street. None of these activities service the immediate local community's shopping needs.

area, with access to a main street of local Street and Davilak Street. Actively

"Q4 will be a vibrant and rejuvenated



The Q4 has the most extensive parkland area of the CBACP area in McDougall Park, and the streets immediately adjacent have a good aspect to this well utilised and quality public open space. Nearby housing has already been redeveloped in response to this.

The Place Vision (defining characteristics | activity | urban form)

Q4 will be a vibrant and rejuvenated area, with access to a main street of local shops and employment along Robert Street and Davilak Street. Development adjacent to the Freeway will make the best use of the river views whilst providing an excellent local community focus; a new urban piazza to link with the beautifully maintained McDougall Park. Actively programming the McDougall Park space will see regular neighbourhood barbecues, day and night markets and local arts events.

Robert Street and Davilak Street will be characterised by attractive mixed use buildings which provide activity and shelter for pedestrians at the ground level and housing opportunities above. Robert Street will be abuzz with local offices and retail spaces and a small mini market providing walkable daily grocery options for the local residents and commuters through the area.

Housing will cater to multiple users, with student housing and apartments dominating the area closest to the train station and three and four storey townhouses and apartments fringing the park. Access to the rail station and bus interchange will be via improved pedestrian overpasses, and local entertainment and recreation opportunities are just a short distance away in Q1, Q3 or Q6.

2.3.5 Q5 - The Mt Henry Quarter

Q5 represents the smallest and most disconnected part of the CBACP area. Whilst it too is separated by major traffic arteries it is largely serviced by the Manning Hub on Welwyn Avenue to the east and has a vibrant local community which attracts its residents generally eastwards.

A stand-alone tavern development is located at the corner of Manning Road and Lockhart Street with almost half of the site currently vacant. A small commercial area is located near the Ley Street and Manning Road intersection. In conjunction with the planned Manning Hub, this commercial development provides a local shopping service for the community, without the need to traverse busy Manning Road.

There is an excellent linkage to the river foreshore to the south at Gentilli Way, but otherwise the Quarter is very disconnected from Q6 and the broader centre by extensive transport infrastructure. The planned Manning Road Southbound on-ramp will add visually to this disconnection.

The Place Vision (defining characteristics | activity | urban form)

 $\,$ Q5 will be characterised by quiet residential streets. A relatively low density area, dominated by grouped townhouse and medium density apartments, Q5 will identify more closely with its southern neighbours in both character and

style. Higher density development will focus along the heavily trafficked Manning Road and nearer to public transport corridors.


Access to recreation and community activities at McDougall Park will be important, and traffic light phases at the Ley Street and Manning Road intersection will continue to provide accessibility. The Q5 community will enjoy access to both the Q4 main street area and the Manning Hub.

The redeveloped tavern site will provide for boutique local services and employment and will contribute to

improved amenity along Manning Road. This development will be a landmark building, signifying the link to Curtin University and a point of access to the Freeway. The southbound Freeway on-ramp will enable greater access to the Southern Suburbs and employment opportunities at Murdoch, Cockburn and further afield.

"Q5 will be characterised by quiet residential streets. A relatively low density area, dominated by grouped townhouse and medium density apartments, Higher density development will focus along the heavily trafficked Manning Road and nearer to public transport corridors. The redeveloped tavern site will provide for boutique local services and employment and will contribute to improved amenity

along Manning Road."



2.3.6 Q6 - The Station Quarter

The existing composition of Q6 is hard infrastructure, basic and unappealing security treatments, and unplanned open space which is little more than the remnants of the road and foreshore reserves from the development of the Kwinana Freeway and Canning Highway. The state of the public open space in this area is quite degraded, with no discernible quality to the vegetation or the foreshore treatments and a smattering of reasonably mature trees providing limited shade.

The network of pedestrian and cycle paths through this area cuts the site in two, and presents a barrier to the public open space usage of the area. The embankments which form part of Canning Highway present considerable visual blockages to the amenity value of the area. The use of a pedestrian underpass, which acts as the main access point to the existing bus and train station, presents a public safety issue with poor lighting and being quite isolated. An illegal and dangerous pedestrian route has been utilised crossing Canning Highway from the northbound on-ramp abutment, which pedestrians find preferable to walking the circuitous route to the station.



The Place Vision (defining characteristics | activity | urban form)

The Canning Bridge Station Interchange will be a thriving hub of activity, exhibiting characteristics of busy transport interchanges around the world; travel and ticketing information, options for refreshments, access to basic banking, storage facilities, shade and shelter, seating and opportunities for resting. Some of these will be available within the station itself on platforms and in the entrances, whilst others will be provided within a carefully landscaped and managed foreshore/station interface area comprising shops and cafes

leading to a (long term) ferry terminus on the river.

The elevated nature of the proposed bus station will afford magnificent views of the river, and a carefully designed series of retained terraces will lead downwards to the river's edge. Long term planning for the area could include some more significant civic or entertainment uses, and perhaps even some car-free residential development.

"Q6 includes the Canning Bridge Station Interchange which will be a thriving hub of activity, exhibiting characteristics of busy transport interchanges around the world; travel and ticketing information, options for refreshments, access to basic oanking, storage facilities, shade and shelter, seating and opportunities for

3 Centre Context

3.1 Regional Context

The Perth Metropolitan Region has been growing consistently over the last 30 years, and currently has a population of 1.7 million people (Census 2011). Growth forecasts for the region anticipate that population will increase to 2.2 million in 2026, and 3.5 million in 2050.

The Perth Metropolitan Region is therefore planning for an additional 500,000 people in the next 12 years, and 1.8 million in the next 35 years. Planning for these extra residents, along with the housing, infrastructure, services and jobs they will require presents a significant challenge to Government.

In response to anticipated growth, the State Government has released Directions 2031, which seeks to address population growth scenarios and land use patterns for the medium to long term increase of more than half a million people in Perth and Peel by 2031, as well as being prepared to provide for a city of 3.5 million people after 2050. Directions 2031 presents a preferred growth scenario that achieves a balance between greenfield and infill development.

Canning Bridge is a District Centre in the *Directions 2031 and Beyond* (Directions 2031) Activity Centre Hierarchy. Notable centres in proximity apart from the Perth Capital City Centre are the Secondary Centre of Booragoon and the Specialised Centres of Bentley-Curtin and Murdoch (see Figure 6 and Figure 7).

The CBACP area is located in the central sub region of the Perth Metropolitan area. It is located 7km from the Perth CBD and is easily accessible from all directions, being located on major transport networks heading both north-south and east-west.

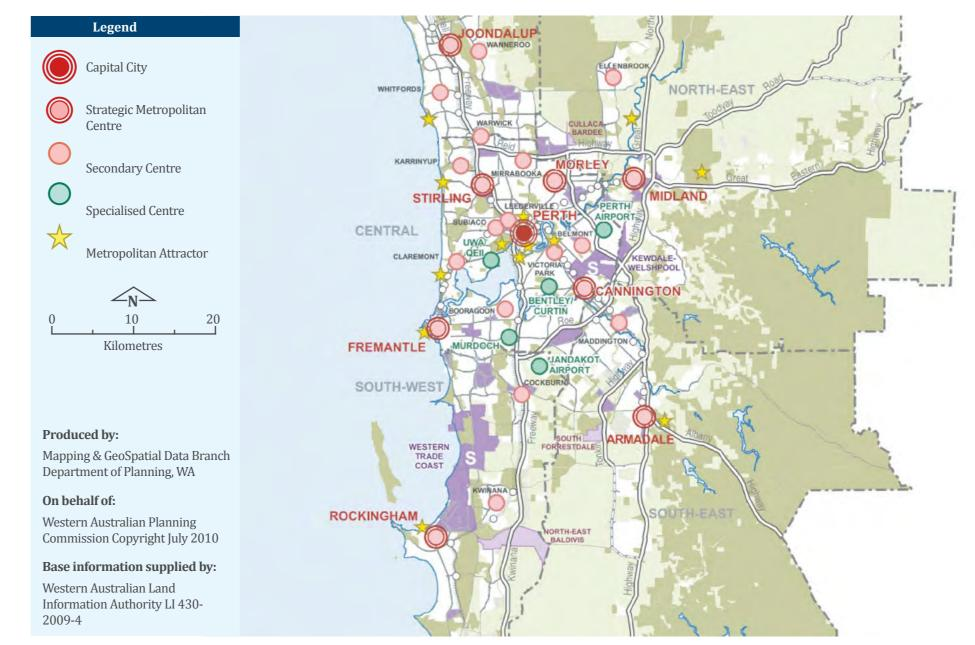


Figure 6 Directions 2031 Metropolitan Context



Figure 7 Directions 2031 Regional Context

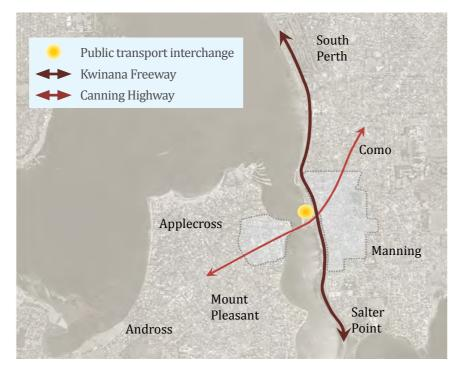


Figure 8 Local Context

As a District Centre, the CBACP area serves the daily and weekly shopping and community needs of its local population; however, its retail function is more akin to the lower order' Neighbourhood Centre'. Despite this, its future service population will be the same as a District Centre (between 20,000-50,000 persons), as the Centre population will ultimately reach around 24,000 persons and the surrounding population will contribute additional demand.

Conversely, its commercial and office space function is similar to the *higher* order 'Secondary Centre'. In the future, this will be encouraged and enhanced by a desirable land use mix which is heavily weighted towards office functions. The factors which make the centre naturally attractive to office functions now (proximity to the CBD, workforce, public transport and physical and social amenity) will be amplified through development of the CBACP and expansion of its resident workforce population.

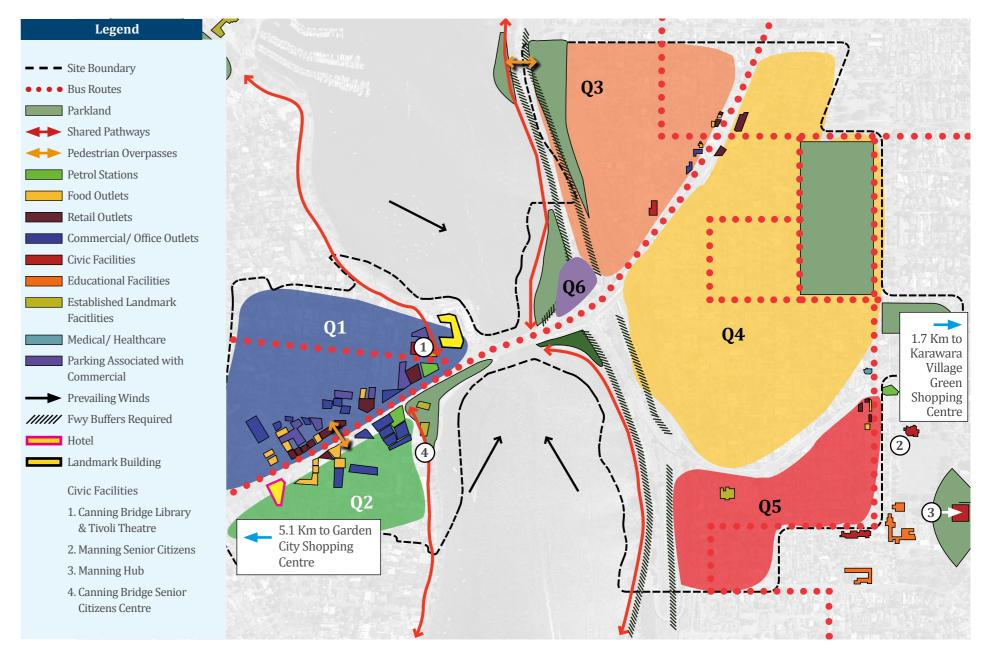


Figure 9 Social Infrastructure

Despite its unusual land use mix, it is not expected that the development of the centre will significantly impact on the important roles that nearby centres have in the regional context. Its limited retail function does not and will not serve to undermine the retail activities at Booragoon (Garden City), and its professional office/business activities will not compete with the specialised business agglomerations at Bentley-Curtin (knowledge and education) or Murdoch (knowledge, education and health).

Its increased resident and workforce population will be adequately serviced by its functions and it is unlikely that the activity will affect the existing nearby District and Neighbourhood Centres such as the Riseley Centre, Ardross Street, the Manning Hub and Karawara.

The centre is extremely well serviced by public transport. The Canning Bridge Station Interchange (Figure 8) services one of the highest frequency public transport networks in the Perth Metropolitan Region, with movements every five minutes during the peak. This, combined with excellent access to private vehicle networks, makes the CBACP area an extremely well connected centre.

Opportunities to enhance Q6 by providing better accessibility, end of trip facilities, local shopping opportunities and a future ferry link through to the University of Western Australia result in the CBACP area being capable of significant population growth without excessive need for increased car ownership or car use.

The centre is also reasonably well serviced by social infrastructure (Figure 9 Social Infrastructure), including library facilities, senior citizens facilities, and recreation clubs and large areas of open space, albeit generally associated with the River foreshore.

Education facilities are located just outside the centre in both local government areas, although it is very likely that greater capacity will be required for the future population of the area. Feedback from the community suggests there is

a lack of variety in the entertainment options within the CBACP area and that passive and active recreation space is lacking in Q1 and Q2. Access to water based recreation is excellent and the area has widespread mature tree growth which aids in creating a general feeling of lushness at ground level. Maintenance and retention of mature trees during the ongoing development of the CBACP area will be paramount to maintaining the sense of leafiness, and will also aid in reduction of the heat island effect.

3.2 Local Context

As indicated in chapter, the study area has been divided into six Quarters. An analysis of the existing demographics and urban form of each of these Quarters have been considered independently, however, demographics and urban form can be tied together to present a snapshot of the existing urban framework and the current profile of existing residents for each of the areas.

The demographics represent a snapshot at 2011, and as such, present a critical analysis of the existing residents for the area. Overall, the demographics suggest an affluent, multi-cultural community which has succeeded itself over the generations of development, with early residents from the 1960 and 1970s now existing alongside successive generations of younger residents with families and single person households. Housing types in each of the Quarters broadly represent the age of the suburb; with the older suburban development comes a lower density housing preference, and in the Quarters with newer development more diversity of housing types, built form and services can be found.

The centre currently comprises some 1,898 dwellings and a population of approximately 3800 persons, with an occupancy ratio of 2 persons per dwelling, lower than the metropolitan average of 2.3.

The Q1 community is multi-cultural, educated, affluent, and enjoys housing diversity. Current housing styles in Q1 represent remnant 1960s bungalows and newer, higher density, multiple occupancy housing types. The Q2 community

is multicultural, educated, affluent, and enjoys living in separate houses, with fewer children. The Q3, Q4 and Q5 demographic profile shows affluent suburbs that are also strongly influenced by Curtin University, with significant student residency.

The existing statutory framework would facilitate growth to support approximately 4,700 dwellings and a population of up to 10,000 people. However, without more detailed Activity Centre Planning through the CBACP, it would be difficult to accommodate such growth in a way that respects the aspirations of the current community, ensures adequate and coordinated infrastructure upgrades, and recognises and designs for increased traffic and other movements.

3.3 Planning Framework

A summary of the planning framework which underpins the CBACP has been undertaken during the early phase of its development. The principal piece of policy which guides the development of the CBACP is *State Planning Policy 4.2:* Activity Centres for Perth and Peel. The SPP provides both the framework and the guidelines for development and endorsement of Activity Centre Plans.

Importantly, the CBACP will provide the basis for amendments to the City of Melville and City of South Perth local planning schemes. The CBACP will identify land use and provide development guidelines to guide height, density and provision of social and service infrastructure.

The SPP is supported by a number of other policies and guidelines which are relevant to the study area, including the following:

State Planning Policy (SPP) 2 – Environment and Natural Resources	SPP 2.6 State Coastal Planning Policy
SPP 2.9 Water Resources	SPP 2.10 Swan and Canning River Systems
SPP 3 Urban Growth and Settlement	SPP 7.3 Residential Design Codes
SPP 3.4 Natural Hazards and Disasters	SPP 3.6 Development Contributions for Infrastructure
SPP 5.2 Telecommunications Infrastructure	Public Transport Plan for Perth 2031
Directions 2031 and Beyond: Metropolitan Planning Beyond the Horizon	Draft Central Metropolitan Perth Sub- Regional Strategy
Development Control Policy 1.6 – Planning to Support Transit Use and Transit Oriented Development	Designing Out Crime Guidelines
City of Melville Community Planning Scheme No. 5	City of Melville Draft Local Planning Strategy
City of Melville Local Commercial Strategy Plan	City of Melville Strategic Community Plan 2012
City of South Perth Town Planning Scheme No. 6	City of South Perth Local Commercial Strategy 2004
City of South Perth Sustainability Strategy 2012-2015	City of South Perth Draft Integrated Transport Plan
City of South Perth Strategic Plan 2010-2015	City of South Perth Strategic Community Plan 2013-2023

4 Movement

An Integrated Transport Strategy has been prepared for the CBACP and can be found as an Appendix to this Activity Centre Plan. This Chapter of the CBACP provides a high level summary of the key issues and recommendations for transport in the CBACP area.

4.1 Regional Movement Perspectives

4.1.1 Transport implications of Perth Metropolitan Growth

The regional transport implications of Perth's forecast growth are substantial, potentially generating up to 2.5 million additional daily car trips to 2031 and over eight million car trips to 2050 on regional roads if significant interventions and changes in urban form and behaviour are not achieved. Regional transport networks - both road and passenger rail - cannot accommodate continued business as usual growth which focusses on outer suburban development with employment focussed in the Perth CBD, requiring over a million people travelling into the City for work each day.

The development of transit oriented developments and activity centres across the Perth Metropolitan Region is essential to enable efficient transport in the future. Benefits to transport and efficient movement include:

- Density in close proximity to public transport assets creates higher demand for public transport that makes investment in improved services cost effective for government;
- Mixed use, including residential and employment development, in an area of amenity provides for employment self-sufficiency, and potential for employment self-containment, reducing the need for people to travel on road or public transport for work;

- Provision of employment in nodes around the Perth Metropolitan Region intersects the number of trips to the Perth CBD, relieving pressure on regional infrastructure in the inner suburbs;
- Provision of density closer to the City with good access to public transport reduces the number of people living in the suburbs with limited public transport, and therefore reduces the number of vehicles on the regional network from the suburbs to the CBD.

4.1.2 Regional Movements and the Canning Bridge Activity Centre Plan Area

The CBACP area is strategically located to benefit from the existing good road and rail connections. Intensification of development in this area will not be without challenges, but there is an opportunity to create an area that takes advantage of the local circumstances to build a local economy with high levels of self-sufficiency.

The CBACP area's location in relation to significant regional transport facilities brings several opportunities and challenges. Transport infrastructure within the study area currently serves two separate functions:

- 1. Regional road transport connecting Fremantle and Perth's southern suburbs to the Perth CBD via Canning Highway and Kwinana Freeway;
- 2. Strategic public transport interchange with the Canning Bridge Rail Interchange and nine bus services crossing the river.

Figure 10 Broad current regional transport flows shows current indicative regional demands within the CBACP area, based on the Main Roads Regional Operations Model (ROM) and information provided by the Public Transport Authority.

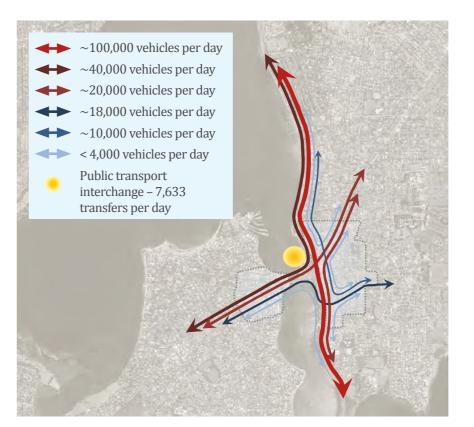


Figure 10 Broad current regional transport flows

Growth forecasts for the Perth Metropolitan Region will place significantly higher demand on regional transport networks, including regional infrastructure within the CBACP area. These increases are a result of broader metropolitan growth, as well as growth associated with current zoning within the CBACP area, which already allows for significant infill development. This regional growth is anticipated irrespective of implementation of the CBACP. Indicative 2031 traffic flows, based on the Main Roads ROM are shown in Figure 11 Indicative 2031 regional transport flows within the Canning Bridge Activity Centre Plan area 2031.

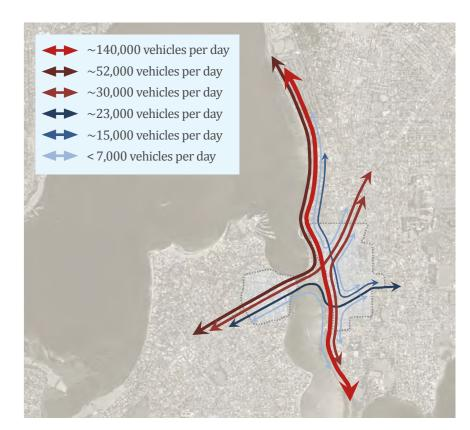


Figure 11 Indicative 2031 regional transport flows within the Canning Bridge Activity Centre Plan area 2031

Regional traffic modelling indicates that the CBACP area may experience an increase in regional flows in the order of 36 percent to 2031, irrespective of the implementation of the CBACP as the current zoning of the area facilitates similar levels of growth to 2031. This assumes there are no major interventions to increase capacity in the regional network.

The location of the CBACP area in relation to the existing rail station, bus services, as well as potential light rail and ferry services creates potential for development of a transit oriented development (TOD). Planning for TOD will enable the study area to move away from only relying on the regional road network for transport purposes, and reduce regional traffic movements by intersecting and displacing vehicle demand generated from urban expansion in the outer suburbs and employment concentration in the Perth CBD, and by increasing access to public transport and active movements.

With the implementation of the CBACP and achieving mode share targets provided in the Integrated Transport Strategy, growth within the CBACP area will broadly represent only 12 percent of 2031 indicative regional volumes. Delivery of the CBACP provides for potential savings on the regional road network, enabling investment in various interventions to change the way in which people will move through and within the area.

4.2 Local Movement Perspectives

The CBACP focuses on a range of techniques, technologies, and planning interventions to match demand to capacity across various modes in order to support the CBACP objectives. These interventions include:

- Demand management, which involves taking active measures to reduce the number of trips generated each day, or in other words, reducing the need for people to travel.
- Mode shift, which describes the phenomenon by which people change their main method of travel from one mode to another (e.g. car to walking, cycling or public transport)
- Peak spreading, which is the redistribution of trips during the peak period to
 other times of the day. This improves the utilisation of the road by reducing
 the maximum level of demand on the road network, thereby resulting in less
 congestion.
- Improved network operations, which involve finding and implementing measures designed to make better use of the existing road and public transport infrastructure, thereby increasing its overall capacity.

The CBACP takes a holistic approach to movement, providing a focus on directions of movement and hierarchies across all forms (car, bus, bike, pedestrian etc), rather than individual consideration of the infrastructure requirements of various modes. Ensuring infrastructure within the CBACP area responds to the needs of all transport modes – with particular focus on active and public transport – will assist the achievement of target mode splits shown in Table 1.

Table 1 Target mode splits for Canning Bridge Activity Centre Plan Area

Mode	Current zoning (BAU)	CBACP to 2031	CBACP to 2050
Car Driver/Car Passenger	63.7%	50%	35%
Train, light rail, BRT, Bus, Ferry	15.1%	20%	25%
Walking, cycling	3%	7%	12%
Telework (work from home)/ shop (internet retail) etc	16.3%	20%	25%
Taxi/motorbike	1.8%	3%	3%

4.2.1 Movement Hierarchy

The movement hierarchy provides the overall approach to transport planning in the CBACP area, along with recommended spatial corridors to support all movement modes, including active and public transport movements. The local movement hierarchy provides the spatial foundation for all other transport interventions and strategies.

The local movement hierarchy facilitates local movements within and outside of the CBACP area in two ways:

- using strategic public transport and cycling infrastructure to link the CBACP area to its surrounding region; and
- promoting pedestrian and cycle movements and local public transport to link Quarters within the CBACP area to each other and to strategic public transport infrastructure.

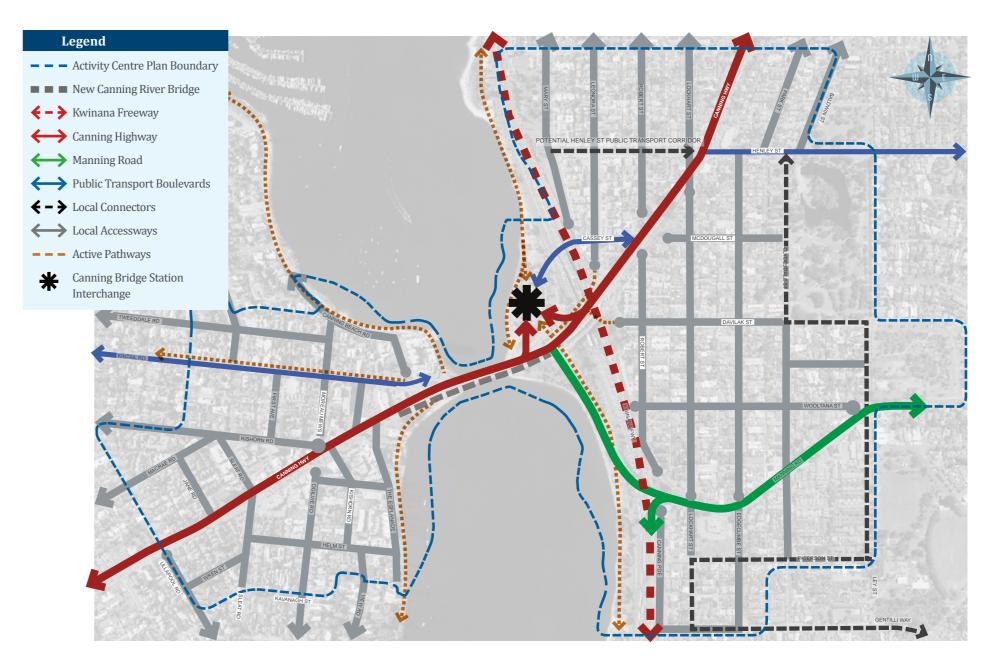


Figure 12 Canning Bridge Activity Centre Plan Area Movement Network Plan

Fwo: Explanatory Section

This Movement Hierarchy is shown in Figure 12 Canning Bridge Activity Centre Plan Area Movement Network Plan. The local road hierarchy shows the Canning Bridge Station Interchange and Canning Highway as the focus for movement. These strategic public transport assets are connected into the CBACP Quarters through "public transport boulevards" and "local connectors". "Local access ways" prioritise pedestrian and cycle movements to enable residents and workers within the CBACP to easily access local services, employment and link into public transport. The detail of this movement hierarchy is shown through typical midblock cross sections at each of the movement corridor types.

The Movement Hierarchy is made up of a number of concepts and cross sections as follows:

Canning Bridge Station Interchange

The centre of the Movement Network Plan, Q6, will comprise the Canning Bridge Station Interchange. Figure 13 Indicative sketch – Canning Bridge Station Interchange is an indicative sketch of how the new bus station may link into the adjacent foreshore area.



Figure 13 Indicative sketch – Canning Bridge Station Interchange



Figure 14 Indicative cross section – Canning Highway



Figure 15 Indicative cross section – Canning River Bridge

Canning Highway

Canning Highway becomes a linear focus for regional public transport with the introduction of dedicated lanes for priority public transport (rapid transit) along with enhanced pedestrian and cycle connections. Figure 14 Indicative cross section – Canning Highway illustrates a typical mid-block cross section of Canning Highway in the Western Quarters (a typical cross section of Canning Highway through the Eastern Quarters is two lanes plus bus lanes in each direction).

Canning River Bridge

A new traffic bridge will eventually carry regional traffic, whilst one of the old heritage bridges will be retained as a place exclusively for public transport, cyclists, and people. The large space for pedestrians will create opportunities for markets, stalls, and shelter from weather to better link Q1 and Q2 to the station. Figure 15 Indicative cross section – Canning River Bridge shows an indicative cross section.

Manning Road

Future road upgrades to Manning Road will provide enhanced pedestrian and cycle connections as shown in Figure 16.

Public Transport Boulevardes

Linking residents – public transport

transport, with opportunity to bring

the Quarters as per Figure 17.

rapid transit services and light rail into

boulevards will place priority on public



Figure 16 Indicative cross section – Manning Road



Figure 17 Indicative cross section – Public Transport Boulevards



Figure 18 Indicative cross section – Local Connectors

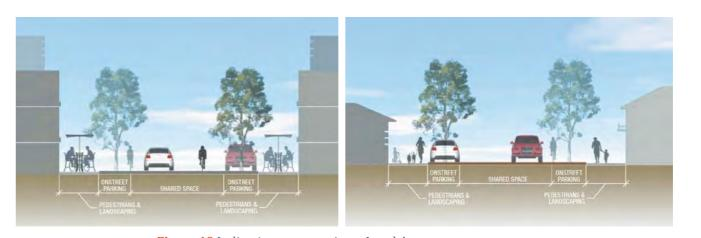


Figure 19 Indicative cross section – Local Access ways

Local Connectors

Local connectors will link local development areas to public transport boulevards, and facilitate pedestrian and cycle movements in the context of vehicle congestion. These links will also provide public transport and private vehicle access into the residential and commercial areas. These roads will provide dedicated cycle and pedestrian areas to encourage active transport into and out of the area.

Local Access ways

Shared spaces allow for public transport and local vehicle access whilst encouraging pedestrian and cyclist safety and comfort. Internal detailed road design will encourage public transport, cyclists and pedestrians rather than private vehicle movements.

The design of local access ways will be different in retail areas and residential streets, with activity and vibrancy on the street encouraged to support urban design strategies. Figure 19 illustrates the indicative cross sections.

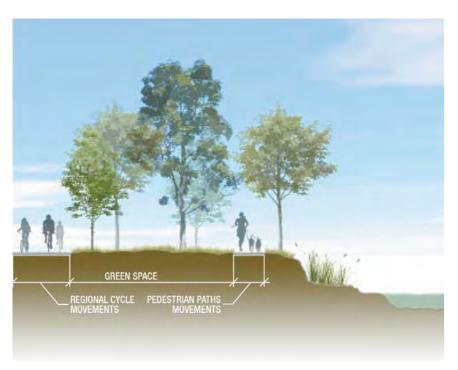
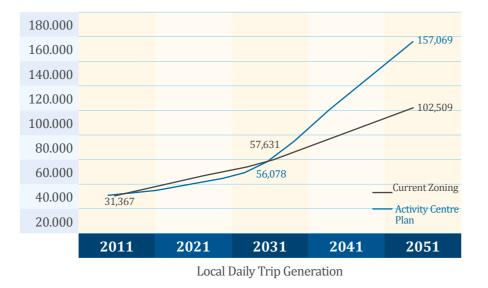


Figure 20 Indicative cross section – Active Pathways

Active Pathways

Active pathways provide exclusive links for pedestrians and cyclists. Regional cycle movements, particularly linking into the Perth Bicycle Network and commuter pathways, will be separated from pedestrian paths to provide greater safety as shown in Figure 20.



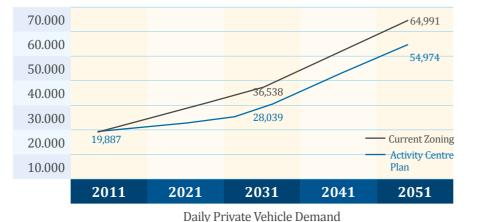


Figure 21 Trip generation and private vehicle demand – current zoning potential vs implementation of Canning Bridge Activity Centre Plan

4.3 Transport Demand

Local transport demand (trips per day) in the CBACP area is shown in Figure 21 Trip generation and private vehicle demand – current zoning potential vs implementation of Canning Bridge Activity Centre Plan. This compares anticipated demand with implementation of the CBACP with increased demand that will occur through current zoning and natural redevelopment.

In the medium term, total transport demand in the CBACP area to 2031 increases to a similar scale irrespective of implementation of the CBACP. However by achieving greater mode share as shown in Table 1 Target mode splits for Canning Bridge Activity Centre Plan Area the implementation of the CBACP can actually decrease the demand for private vehicles.

To achieve these modes share targets, a number of strategies have been identified, as follows:

4.3.1 Providing greater accessibility to strategic public transport

With the increased number of trips that will be generated from the CBACP area, a mode shift from private cars to public transport will be critical to ensure the continued accessibility, liveability and productivity of the precinct. An aspirational target of 20% of all trips in the precinct being made using public transport by 2031 is proposed in order to achieve this. This section provides a summary of recommendations to achieve this target.

It should be noted that any specific recommendations relating to public transport services are subject to review, approval and implementation by the Public Transport Authority (PTA).

Canning Bridge Station Interchange

- Improved Canning Bridge Station Interchange
- No park-and-ride
- Kiss-and-ride area

Enhanced Bus Infrastructure

- Priority bus lanes along Canning Highway
- Pedestrian Action Plan
- Medium term removal of buses from Canning River Bridge.
- Long term removal of buses from Kwinana Freeway/Canning Highway interchange.

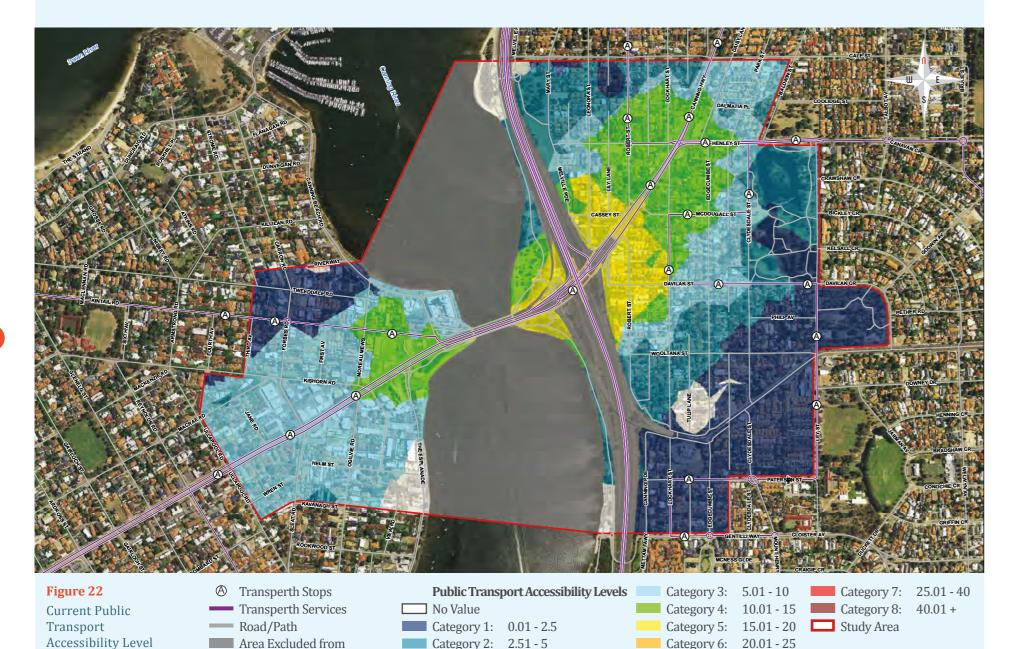
Enhanced Accessibility

Enhancing Public Transport Accessibility Level (PTAL) by:

- Reduced walking distance to services
- Increased frequency of services
- Improved mode reliability and preference
- Improved versatility
- Introducing new and/or rerouting services
- Providing regional, local and special routes to Garden City/ Curtin University/Murdoch
- Increased bus frequencies

An initial baseline analysis of existing public transport services within the CBACP area is illustrated in Figure 22.

Analysis



4.3.2 Pedestrian and Cycle Movement

The integrated transport strategy for the CBACP area aims to develop a transport system that promotes accessibility, liveability and good health outcomes. To achieve this, every effort needs to be made to encourage persons to consider walking and cycling as a real alternative to the car for some or all of their daily trips. Thus, travel within the precinct should focus on the ease of travel by bicycle or on foot. Any trips that are shorter than three kilometres should be candidates for either cycling or walking.

Figure 23 Pedestrian Network Plan shows the Pedestrian Network Plan, showing key desire lines and areas requiring enhanced access and crossings. Figure 24 Cycle Network Plan illustrates the Cycle Network Plan.

Facilitation of pedestrian and cyclist movement is a fundamental strategy for the CBACP. A number of structural, land use, and other strategies to encourage walking and cycling as a mode of choice will include:

- Provide shared spaces
- Reduce road speeds in the central CBACP area
- Activate frontages
- Provide footpaths of appropriate widths and standard
- Improve the permeability of network and provide facilities to support active transport options
- Provide quality public spaces
- Lighting, day and night
- Mid-trip and end-of-trip facilities
- Shade and shelter

4.3.3 Parking management

The parking strategy incorporates the following sustainable parking principles:

- Focus on people access not vehicle access;
- Provide efficient and effective alternatives to car access;
- Parking policy and strategy must support sustainable transport;
- The appropriate amount of parking for a centre will be well below the unconstrained demand for parking; and
- The provision of parking requires a demand management, not a demand satisfaction approach.

Parking approaches within the CBACP area move away from the "predict and provide" approach to consider initiatives that focus on management and an "appropriate" supply of car parking.

4.3.4 Improved technology and changing practices

The following additional list of practices, developments and technologies are proposed to assist in managing and promoting efficient movement through the CBACP area;

- Improved network operations
- Promoting local employment and services
- Working/shopping from home
- Peak spreading
- Car sharing systems
- Effect of increasing road congestion, parking difficulties and fuel prices on mode choice
- Effect of demand management, road pricing to reduce congestion.

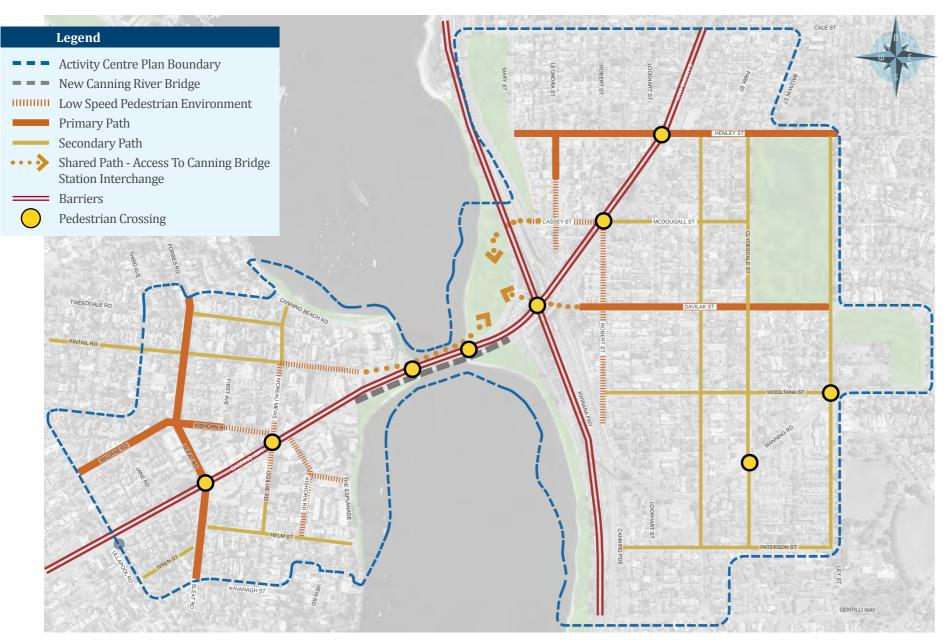


Figure 23 Pedestrian Network Plan

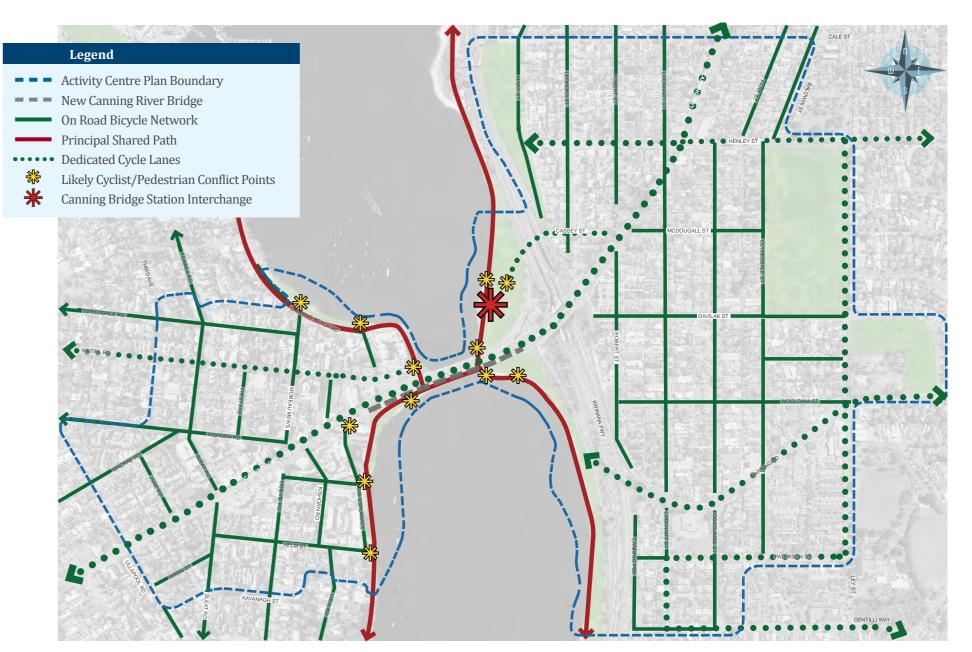


Figure 24 Cycle Network Plan

5 Activity

5.1 Land Use Activity

5.1.1 Existing

The CBACP area is a diverse precinct with a mix of primarily residential, commercial office space and supporting retail and entertainment amenities. Currently, the CBACP area includes approximately 1,900 dwellings, with approximately 37,417 square metres of non-residential floor space in 2008.

Table 2 Non-residential Land Use Activities - Existing

		% of Total Floor
Land Use Activity	m ²	Space
Manufacturing/Processing/Fabrication	231	0.62
Storage / Distribution	200	0.53
Service Industry	584	1.56
Shop / Retail	4,714	12.60
Other Retail	710	1.90
Office / Business	25,232	67.43
Health / Welfare / Community Services	662	1.77
Entertainment / Recreation / Culture	5,041	13.47
Utilities and Communications	43	0.11
Total	37,417	100

Due to the maturity of the centre there is a good mix of uses between commercial, retail, residential and community and there is no specific intervention required to increase diversity, although there is a reasonably low proportion of retail offered. The growth of the centre is predicted to result in a distribution of uses consistent with the current situation although there is likely to be some reductions in land uses such as manufacturing and storage due to the increased density and land values.

There are currently a number of community, civic and cultural facilities within the precinct providing a high level of amenity, especially on the western area of the precinct. These are expected to be supported by facilities established on the Eastern Quarters as development occurs in the future.

Future retail offerings should maximise pedestrian benefit by locating new retail along linking pathways (see Figure 1 The Canning Bridge Activity Centre Plan) and in areas that can support high footfall. This objective is supported by the design guidelines developed in conjunction with the CBACP.

5.1.2 Future (Vision)

The development of the precinct is expected to achieve considerable levels of growth in the following decades and will result in changes to distribution and diversity of land uses, as shown below in Table 3.

Table 3 Non-residential Land Use Activities - Future

		% of Total Floor
Land Use Activity	m ²	Space
Storage / Distribution	5,154	3
Service Industry	8,590	5
Shop / Retail	25,771	15
Other Retail	3,436	2
Office / Business	94,494	55
Health / Welfare / Community Services	17,181	10
Entertainment / Recreation / Culture	8,590	5
Utilities and Communications	8,590	5
Total	171,808	100

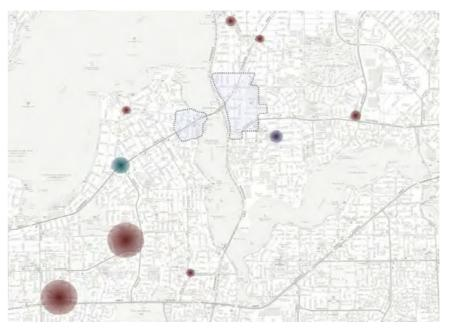


Figure 25 Retail Offer in proximity to the Canning Bridge Activity Centre Plan Area

5.2 Diversity Target

The diversity target (the ratio of retail compared to other activities) which is applied to the CBACP under SPP 4.2 is exceeded substantially, with more than 80% of the non-residential offer comprising uses other than retail. This does indicate that additional retail offerings could be accommodated, although the challenges of the location (access and parking) and the natural advantage of the CBACP area for attracting office, entertainment and residential uses may compete with larger retail uses.

5.3 Retail Sustainability

Presently the precinct exceeds the non-retail performance targets set out in State Planning Policy 4.2 for a District Centre and this is not expected to be affected by implementation of the CBACP. The CBACP area has evolved as a sustainable commercial and residential based centre that has a small level of retail that supports local needs. There are a number of centres in close proximity to the CBACP area that meet a large proportion of retail needs, especially for larger retailers (in particular; Booragoon – see Figure 25).

The growth in the retail offerings of the precinct are expected to grow proportionately with the growth in housing and commercial activity. The retail offering is proposed to be increased from approximately 13% to 17% of all nonresidential land use activity.

5.4 Employment Self Sufficiency

There are approximately 1,700 jobs located within the CBACP area. It is expected that with changes to the area over time there will be an increase in service, community and entertainment jobs thus providing a better diversity of employment opportunities. Table 4 Employment below illustrates the changes in employment numbers over time.

Table 4 Employment

Timeframe	Employment	Estimated Floor
		Space
2014 - Current	1,700	37,417
2031 - Directions 2031	2,000	45,000
(Central Sub Regional Strategy)		
2031 - Canning Bridge Activity Centre	2,400	55,000
Plan		
2051	7,881	140,000
Ultimate Employment	9,272	171,808

Employment distribution for the precinct zone is estimated in Table 5 Employment by Quarter below for the sub-regional areas.

Table 5 Employment by Quarter

Quarter	Future Employment	Non-residential (m²)
Applecross	4,022	72,423
Mount Pleasant	2,925	54,878
Como	863	15,458
Manning	1,118	22,131
South Manning	344	6,918
Total	9,272	171,808

This indicates the high proportion of jobs which will be based in the Western Quarters as opposed to the Eastern Quarters and suggests that over the longer term higher self-sufficiency in the Eastern Quarters will need to be achieved (taking into account the employment generators proposed in South Perth and Curtin University Precincts).

5.5 Housing Density

The CBACP area is being planned to include a large residential component. Table 6 shows the projected increase in dwelling and residential population for the coming decades.

Table 6 Estimated Dwellings and Residential Population

Timeframe	Dwellings	Population
2014 - Current	1,900	3,800
2031 - Canning Bridge Activity Centre Plan	4,100	8,000
(26%)		
2051 (78%)	12,106	19,000
Ultimate capacity	15,522	24,215

It is expected that the high density nature of the CBACP area will continue to attract low ratios of persons per dwelling into the future, which can be seen in the persons per dwelling targets. A challenge for the CBACP will be to attract a diversity of demographic groups to ensure the area provides the greatest possible variety of economic activities and employment types. Key to this attractiveness will be physical spaces and entertainment and enjoyment activities which need to be encouraged through the planning process.

6 Urban Form

Superb natural assets are immediately apparent when considering the urban environment of the CBACP area. In considering the future of the centre, it is both a driver of design and the reason why the CBACP growth targets will be achievable.

It is important to identify the primary competitive advantage that this centre possesses; the physical location of the CBACP area provides outstanding access to river views and the Perth CBD. The views are accessible from most parts of the CBACP area and the topography of the landform supports recurrent viewpoints heading upwards away from the river foreshore. Both business and residents alike will have access to these views, making development of the centre desirable and economically viable.

Conversely, however, an overall observation of the existing built form of the centre is that its commercial development is ageing and in various states of repair, and its housing, whilst comprising of some very new development, is generally characterised by low density grouped housing stock from the 1970s to 1990s.



6.1 Place Vision

As noted in Chapter , the CBACP area has been considered in its entirety, with the outcome being the identification of six distinct Quarters, each with an existing urban form which defines the historical and current character of the place. Each of the Quarters has a specific sense of place and dominant land use. This sense of place and land use has been respected and reflected in the principles for ongoing development of each Quarter. In the case of the Q6, where no discernable quality was identified, a fresh new way of connecting the Quarter with its surrounding centre has been enabled.

Whilst the overall vision for development of the entire centre was set during the Canning Bridge Precinct Vision, the development of the CBACP has allowed for a more detailed vision for urban form based on the distinct place represented by each Quarter. A variety of concepts, including differing options for height and public open space, were considered with the community during preparation of the CBACP. The final CBACP has responded to all of the comments, input and feedback from both the community and key stakeholders, to provide a vision for urban form which responds to short and long term needs of the centre in a respectful and coherent manner.

6.1.1 Q6

Q6 will be developed over a period of time, with initial stages comprising the bus station upgrade. The bus station will be elevated at approximately the level of Canning Highway over the Freeway and its visual presence will be offset by high quality design features in the form of architecturally designed roof features and an open concourse allowing views through from lower levels in the Q3 area.

The Canning Bridge Station Interchange should bear the signage of 'Canning Bridge Station'; visible from all directions to identify the station as the unmistakeable central public transport arrival point of the CBACP area.



It will be very important for the long term planning of the Quarter for the design of the bus station to provide for the greatest flexibility of the surrounding foreshore land. Desirable uses include cafes, restaurants, retail shops and civic and entertainment facilities. Some car-free development in taller building forms may be desirable in the long term.

The station itself should comprise travel and ticketing information booths, options for refreshments, storage facilities, shade and shelter and seating. Careful thought towards providing for planting (particularly trees) would be desirable in the design of the elevated bus station structure.



The adjacent foreshore should be developed comprising a series of terraces which allow for universal access, casual seating and potential amphitheatre style events. Hard and soft landscapes can be used to great effect, providing both programmed and incidental leisure opportunities.

Linkages along the foreshore to the north and south are important parts of the regional pedestrian and cyclist network, and thought should be given to providing well planned stopping, viewing and refreshing areas comprising shade, water, incidental exercise equipment and seating.

In addition, the large expanse of foreshore southwest of the existing interchange has the opportunity to be developed into a highly desirable yet 'restful' alternative to the activity proposed in the north-western foreshore. An opportunity exists here to partner with the local community and historians to re-create a wetland rivers edge which reflects the past use of the land.

Critically, connectivity to both western and eastern Mixed Use areas will need to be improved. Pedestrian and cyclist overpasses and bridges will be critical to ensuring the long term enjoyment and safety of the Quarter. The development of a bus bridge to the east, currently planned in the Cassey Street area, is a critical connection for Q3 and Q4, which are currently very badly serviced despite their proximity.





To the west the development of new bridges across the Canning River for Canning Highway will enable the re-use of the existing heritage listed wooden bridges for a shared public transport and pedestrian and cycle pathway. Examples such as the Pyrmont Bridge across Darling Harbour in Sydney provide good reference. Well planned shade and shelter, small cafes or pop-up outlets, and a safe and secure pathway will ensure this linkage becomes an active and enjoyable connector for the CBACP area community.

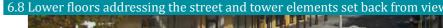


6.1.2 The Mixed Use Zones

The Mixed Use area of the CBACP will be developed as high density, active urban space. Following on from examples throughout Perth, such as the urban form of Forrest Chase, development in West Perth and parts of East Perth, the form will provide for pleasant and unimposing streetscapes at ground level, with taller tower elements set back. Heights will be as indicated on the Land Use, Built Form and Zones Plan (Figure 26 Land Use, Built Form and Zones) and shall be further guided by the Design Guidelines. Ten to fifteen storey development is encouraged in the Mixed Use Zones.

A mix of overall heights will be encouraged between 10 and 15 storeys, and some buildings will have additional height where exemplary design or provision of community infrastructure is provided.







6.9 and 6.10 Streets with active frontages and awnings for enhanced pedestrian njoyment





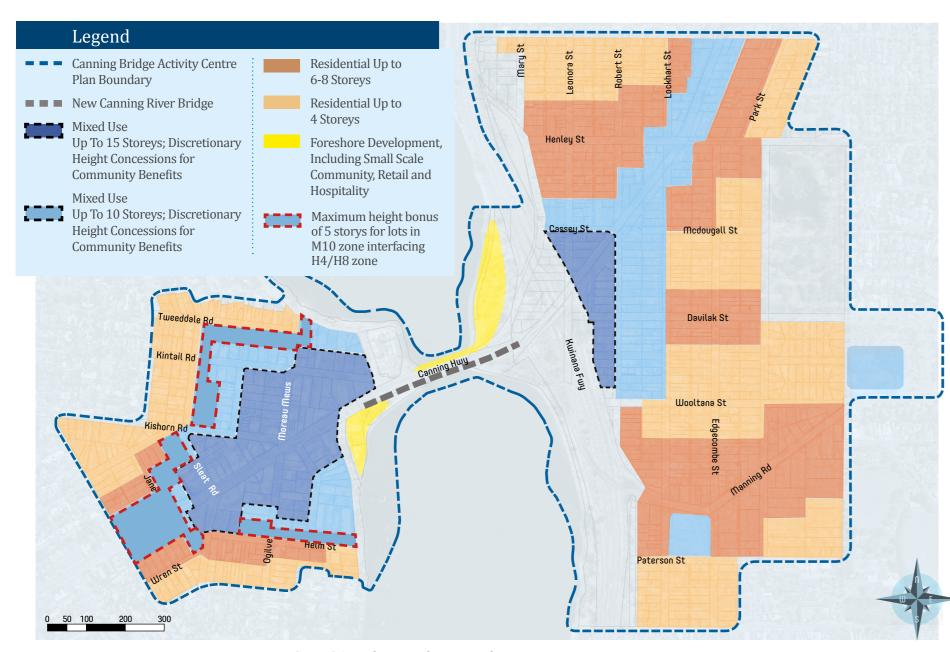


Figure 26 Land Use, Built Form and Zones

Identified key pedestrian routes will be addressed more specifically; land uses and design requirements will reinforce the nature of these streets as desirable pathways, with a focus on retail and entertainment uses along these streets, whilst office and apartment entrances may prevail on other streets.

Street setbacks will include awnings for shelter and special consideration will be made for building entrances near to public transport stops. Frontages will be open, with extensive glazing ensuring a clear interaction between the internal and external spaces of buildings. Spaces which blur the line between private and public will be encouraged to create a sense that the entirety of the centre is part of the public realm.

More specifically, it is expected that the Western Mixed Use area (compared to the Eastern Mixed Use area) will comprise a generally taller and denser built form. It will generally be dominated by commercial and entertainment uses, with residential uses prevailing in the urban fringe areas.









Kintail Road, a key pedestrian spine, will be an intimate and active public space, where vehicles yield to people

Key landmark buildings will be encouraged near the intersection of Sleat Road and Canning Highway where the 'through' commuter first comes upon the rise in Canning Highway affording views across the centre, and the existing Raffles building will form the landmark and wayfinding feature of the river's edge. An additional opportunity does exist, subject to an alignment of planning and design of private development, to establish a pedestrian walkway spanning across Canning Highway between buildings at approximately the location of the existing overpass. Whilst challenging, this would be an outstanding outcome for the CBACP area.

In the Eastern Quarters, taller buildings will be confined to a much more compact core surrounding and including the Canning Bridge Station Interchange. Residential and commercial uses will be mixed and landmark buildings will be located at the point where the centre meets Q6.

The western end of Davilak Street, where pedestrians intersect before heading to and from the Q6, will be an enjoyable meeting space.

The Eastern Quarters are proposed to be more closely associated with their residential origins, allowing some change to land use along key linking pathways through the CBACP area, but generally encouraging increased residential

housing opportunities and choice. It is likely that the Eastern Quarters Mixed Use Zone will take longer to develop, with much more fragmented land ownership across multiple strata dwelling developments.

Development in both Mixed Use areas will respect the scale of the street at the base of development, and the dominant form of development will be 2-3 storey podium style development with tower elements set back an adequate distance so as to be visually unimposing.


6.1.3 The Residential Zones

The residential urban surrounds in all Quarters will be a blend of 4-8 storey buildings, allowing for a good cross section of dwelling types and styles in each Quarter. The extent of density in each of the Quarters reflects the general extent of the study area; that is, the Western Quarters are quite compact, and the surrounding urban frame will also be compact yielding very rapidly to the surrounding low density suburban area, whilst the Eastern Quarters are much more spread and allows for a far wider urban frame to develop.


Closer to the Mixed Use Zone, it is expected that the form of the residential frame will start to mimic the ground level styles of Mixed Use Zone buildings, whilst further away from the Mixed Use Zones, the building form may reflect almost exactly what is currently being developed in the area.





















6.1.4 Public Realm

The CBACP area is quite obviously lacking in large expanses of green open space, with the notable exception being the large expanse of open space which is the Swan and Canning Rivers. It is therefore critical that the public realm of the centre be carefully considered.

In considering the centre and determining the purpose and expectation for each of the Quarters, a vision for the use of the public realm has been established. It is the responsibility of all landowners, public and private, to contribute to the public spaces which enliven the centre.

Rather than attempting to re-introduce open playing fields, the CBACP seeks to celebrate the urban spaces which contribute to the sense of place and the feeling of the centre. Small, intimate spaces are recommended. Areas within the private realm that converse well with the adjacent street will be encouraged; open piazzas which envelope café seating and retail entries adjacent to nearby bus stops, or areas for youth play are highly desirable. A series of these connecting



















small spaces will make each of the spaces more intimate, but also contribute to the whole experience.

Buildings which incorporate green elements will be similarly supported; from green roofs to green walls and any permeation where the sense of outdoor space can be observed by others.

Some large areas do exist where the Local and State Government can play a role in delivering more active spaces. The river can become part of a series of re-created wetlands including walking trails and education signage. The Tivoli Theatre and Library area should be the community heart of the Western Mixed Use area, with a multi user civic facility developed around an intimate plaza providing space for local events and market places.

A small, active square is envisaged at the end of Davilak Street which leads to the Q6 and it would also be desirable to seek to increase the community activation of MacDougall Park with additional small scale café or community spaces.

Opportunities for public art should be considered as part of a public art scheme within the centre.

Comfort in the public realm is also important and it should be recognised that shade and shelter play a big role in the walkability of the centre. Street trees will play a big part in maintaining the current spaciousness of the street networks, even after development is complete. The pedestrian and cycle way connecting across the river must be provided with some opportunity for shelter from wind, rain and intense sunshine.

6.1.5 Private Spaces

The public realm will need to be supported by private entertaining and recreation spaces. This is commonly occurring in significant developments throughout the Perth metropolitan area and many examples can be referenced. Areas which comprise good quality recreation opportunities, or allow for planted vegetation which can also be seen and/or accessed from the street will be encouraged, as this strengthens the sense of activation and passive surveillance around the centre.





6.2 Urban Form Guidelines

Part One of the CBACP provides statutory provisions for design which are specific to the CBACP area. Consideration is included for elements such as form and mass, street setbacks, heights, site cover, parking, safety and bonuses which may be obtained for exemplary design or substantial development of community facilities.

6.3 Performance Bonuses

For properties within the Mixed Use Zones consideration of additional height or variations to side setbacks or other standards may be approved where exemplary design standards are met or exceeded and/or where the development includes the provision of a significant benefit to the community.

Design bonuses or benefits to the community may include:

- Exemplary design of key landmark buildings as they interface with the adjacent road network and provide for quality wayfinding in the centre
- Exemplary design which recognises access to sunlight and views from adjacent buildings
- Exemplary design generally, which reflects the desired character of the
- Design which attempts to limit overshadowing on adjacent properties, in particular, overshadowing of private recreation and outdoor spaces.
- World class provision of sustainable building design, including recycling capabilities and vertical and horizontal green elements
- Exceptional quality street interface, including creation of quality private/ public spaces
- Access to public spaces on podium development
- Community facilities such as community hall spaces or multi user spaces, rest places and public facilities such as toilets, bike lockers and showers
- Public parking facilities by way of unbundled parking or reciprocal parking provisions
- Educational facilities
- Hotel uses
- Aged care and affordable housing provision

7 Sustainability and Resource Conservation

A separate Sustainable Infrastructure Study and Preliminary Environmental Impact Assessment have been completed as part of the CBACP and can be found in the Appendices. This Chapter provides a summary of key outcomes from those reports.

7.1 Environment and Heritage Management

A preliminary environmental impact assessment (PEIA) was undertaken as part of the CBACP. The PEIA considers the impacts from those elements of the Activity Centre Plan which may impact on environmental matters, including:

- Development of 06;
- Upgrade of the Canning River Bridge;
- Change to high density housing;
- Re-creation of wetlands along the foreshore; and
- Removal of existing buildings.

7.1.1 Flora and fauna

Overall, impacts to flora and fauna were found to be quite limited given the poor quality of existing vegetation. The re-creation of the wetland habitats along the river is likely to improve the river ecosystem and is highly desirable from both an environment and amenity perspective.

Impacts to vegetation associated with the Swan and Canning River Environmentally Sensitive Area (ESA) may occur on a minor level during the construction of the foreshore development areas, Q6 and the new Canning River Bridge. Impacts to the ESA should be discussed with the Department of Environmental Regulation (DER) and a Construction Environmental

Management Plan (CEMP) developed for the Canning River Bridge and Q6 projects to mitigate any impacts associated with construction including sediment plumes from piling.

A more in-depth impact assessment is recommended for individual projects adjacent to the River prior to construction.

7.1.2 Water resources

Impacts to the estuarine environment may also result from development of jetties and the like. The type of development should also be the subject of a separate impact assessment once any construction footprint and facility design has been established.

Surface water impacts will need to be considered during the works associated with the CBACP, to prevent contaminated runoff entering the Swan River. Future developments are also required to identify and manage the risk of disturbance of acid sulfate soils, contaminated sites and dewatering where necessary, and liaise with the local government authority and appropriate agencies including DER, Department of Water and the Department of Parks and Wildlife as relevant to the project.

7.1.3 Contamination

The management of contamination needs to be undertaken in accordance with the Contaminated Sites Act 2003 dependent upon the final use of any site. Contaminated sites will need to be taken into account during the development works and remediated as required.

Hazardous materials, such as asbestos must also be taken into account during the upgrade or demolition of old buildings. Any hazardous materials that will be disturbed as a result of development in the CBACP area needs to be removed and disposed of in an appropriate manner so as not to cause potential contamination.

7.1.4 Air quality

The PEIA considers air quality impacts due to potential increases in transport - including vehicles - associated with the CBACP implementation. Although the modelling suggests the CBACP will allow an increase in private vehicle trips overall, the type of movement appears to shift from private vehicle trips to other forms of transport or technology. The predicted shift to more sustainable forms of transport is likely to offset an increase in movement volume resulting in limited net change in air quality

7.1.5 Heritage

There may be Native Title implications associated with use and development of land within the study area and discussions with the Department of Aboriginal Affairs and the Native Title Claimants at an early stage is recommended for major infrastructure projects, such as the replacement of the Canning River Bridge.

7.2 Climate Change and Sea Level Rise

Flooding of the Swan and Canning River catchments is considered to be significant enough to cause property damage as often as every ten years or as infrequently as every 2000 years. In reality the last significant flood event was in 1830 when the Swan River was measured at 6 metres above its normal level.

The actual risk to the CBACP area due to climate change and sea level rise is difficult to quantify as much of the research either focuses on flooding of the Swan and Canning River catchments or sea level rise along Perth's coastline. The combined effect of both sea level rise and flooding is not typically considered, although the impact of this combined climate occurrence would be more substantial than each event itself.

Severe winds have become more common in Perth over recent years and also have a significant property damage cost implication. Effectively, any location near to a waterway (although Rivers to a far lesser extent than the Ocean) will be

at risk of severe winds. It would be prudent for any developer within the CBACP area to undertake the relevant due diligence and in particular consider the appropriate engineering requirements for building resilience.

7.3 Services Infrastructure

In terms of future redevelopment and staging strategy it is important to understand the implication that this growth will have on the current systems and its capacities, and also how the future upgrades for each service type will be triggered based on the relevant servicing strategy, and surrounding growth outside of the CBACP area that also contributes to the need for infrastructure upgrades.

7.3.1 Water

The Cities of Melville and South Perth are connected by a 610 mm diameter steel pressure main, and are reinforced by the Melville Reservoir on French Road. It is anticipated that this 610 mm pressure main may be sufficient for a good portion of the CBACP area redevelopment, but it is not only these areas that influence the sizing of this pressure main. Due to the central location of this pressure main within the CBACP area, it is envisaged that further distribution and reticulation can be undertaken from this pipeline.

It is uncertain what infrastructure will need upgrading until a proper infrastructure review is undertaken, but it can be assumed that there will be some upgrades in the network, particularly some of the smaller pipelines. Water efficiency within buildings will be a high priority to avoid large scale upgrades. Ongoing Liason with Water Corporation is required; current indication is that the development can be serviced adequately.

7.3.2 Wastewater

Canning River divides the City of Melville and City of South Perth sewer catchment areas. Whereas City of Melville has only two separate sewer

catchments west of the river, the City of South Perth has at least six sewer catchments within the boundary of the CBACP area. These sewer catchments are typically landlocked, and each catchment needs to pump wastewater to the next downstream catchment. This complex system of interdependent sewer catchments will make it difficult to forecast future upgrade requirements to the wastewater system. There are at least seven wastewater pump stations within the CBACP area along with local distribution infrastructure and major wastewater distribution and treatment infrastructure outside of the CBACP area (Figure 27).

It is uncertain what infrastructure will need upgrading until a proper infrastructure review is undertaken, but it can be assumed that there will be some upgrades in the network, particularly some of the smaller pipelines, and also the pump stations and pressure mains as they are all indeed small in capacity. Water efficiency within buildings will be a high priority to avoid large scale upgrades, with some view to recycling within buildings.

Western Quarters

Pump stations may have minor capacity to accommodate organic growth in the surrounding area, but it is foreseen that any redevelopment activities will require upgrades to the wastewater infrastructure.

Eastern Quarters

The sewer catchment arrangement for the Eastern Quarters is a complex system with similar interdependencies as for the Western Quarters. Redevelopment in the Eastern Quarters may require upgrade/replacement of pump stations.

7.3.3 Power

In terms of electricity, the CBACP area is located on the outer edge of the Western Power infrastructure area, resembling an "end-of-line" scenario. There is no power connection across the Canning River Bridge, and redevelopment on either side of Canning River will require substantial system upgrades.



Figure 27 Wastewater catchments

Pump Station

Transfer Direction

→ Gravity Wastewater → Pressure Wastewater Sewer Catchment Study Area

Building Heights (Approx.) Mixed Use zones 15 - 20 storeys

Mixed Use zones to 15 storeys Mixed Use zones to 10 storeys Residential development to 8 storeys Residential development to 6 storeys Residential development to 4 storeys

Yield Land Use (Approx.)

Residential Only Residential, Retail Residential, Commercial Residential, Commercial, Retail Open Space

Western Quarters

The existing high voltage network currently supplying this area is likely to be unable to service future developments. It is expected that Western Power will require new extension of 22 kV express feeder cables into the CBACP area.

Additional transformers and high voltage ring main units are required to service the proposed development area.

Eastern Quarters

The Eastern Quarters are serviced via a substation running at 11 kV. The 11 kV voltage network has supply limitations compared with a 22 kV network and as such additional feeders will be required to service the development areas. It is likely the headworks costs would be required relatively early to ensure the network is able to supply the future development.

7.3.4 Non-essential Services

The "non-essential" services such as communications and gas typically expand as areas are developed and redeveloped. It is anticipated the authorities for these services will be able to adopt a growth plan that will support the redevelopment within the CBACP area. The focus will be on the reinforcement of existing bulk supply services, and subsequent distribution and reticulation of services. The National Broadband Network has planned infrastructure throughout the CBACP area.

7.4 Precinct Wide Sustainability

A sustainable infrastructure strategy has been prepared to investigate opportunities and potential cost benefits of utilising alternative and sustainable servicing strategies within the CBACP area.

The study has dual objectives:

1. To define energy efficiency performance for the built form and to establish economically efficient energy delivery systems that together will deliver a

- significantly lower energy and greenhouse gas footprint for the CBACP area than for conventional development.
- 2. To complement the base requirements of the local water management strategy with a comprehensive approach to water efficiency and the substitution of scheme water with alternative sources.

7.4.1 Context

The National Urban Policy (Our Cities, Our Future) is aimed at ensuring we have a productive, sustainable and liveable future. This document includes sustainability objectives and priorities, including:

- reduce greenhouse gas emissions and improve air quality; and
- manage our resources sustainably.

State Planning Policy (SPP) 4.2 also recognises the importance of reserves conservation (Section 5.5).

The planning of activity centres should contribute to the conservation of resources, in particular a reduced consumption of energy and water.

The demand for energy and water is significantly driven by the urban and built form. The infrastructure required to provide these services in a resource efficient manner needs to be embedded in urban design and reflected in Activity Centre Planning. The deferment of infrastructure considerations to stages beyond Activity Centre Planning will lead to more 'business as usual outcomes', because essentially it will then be too late to introduce innovations.

This report aims to identify how sustainable infrastructure can be incorporated directly into the CBACP area, and in doing so establish a new benchmark for integrating urban and infraActivity Centre Planning.

7.4.2 Existing system capacity and future demand

Electricity Supply

An assessment of demand at full development has been complete as outlined below, assuming 'business-as-usual' energy efficiencies apply.

Table 7 Energy Demand

Peak power demand	45 MVA
Annual electricity demand	160,000 MWh
Annual greenhouse gas emissions	100,0000 tCO ₂ -e

Water

Water Corporation has indicated that the existing water network has sufficient capacity at present, and that the existing servicing is adequate for the current zoning from a planning perspective. No upgrades are planned to accommodate increased density, and any upgrades will be driven by the approval of a Scheme/ Activity Centre Plan.

Future demand at ultimate development will rise from the present 0.5 GL pa to around 2.5 GL pa, assuming conventional demand patterns.

Wastewater

According to the Water Corporation most of the current system has sufficient capacity to cope with the existing demand. Planning work carried out for the City of South Perth in 2010 indicated that there are already a couple of short sections of sewer that are at capacity. Their long term planning includes a doubling of the flow in the main sewer from existing levels, and this would require duplication of many sections of the existing sewer. Implementation of the CBACP will likely impact the South Perth Main Sewer.

7.4.3 Required Infrastructure Upgrades

The capital cost estimates here are both preliminary and very approximate. They are intended to inform the analysis of servicing options rather than predict capital costs. These costs will be incurred over the development period.

Table 8 Infrastructure Upgrade Cost Estimates

		Description	2014 (\$m)
Power	Generation	Additional capacity on the SWIS	85
	Distribution	Substation, feeder and local network upgrades	17
		Subtotal	102
Gas	Distribution	Local upgrades	3
Water	Source	Upgrades to IWSS source	54
	Distribution	Local upgrades	4
	Reticulation	Local upgrades	12
		Subtotal	70
Wastewater	Treatment	Upgrades to WWTPs	30
	Distribution & pump stations	Local upgrades	10
	Reticulation	Local upgrades	20
		Subtotal	60
		Total	235



7.4.4 Potential Sustainability Initiatives

The Sustainable Infrastructure Strategy provides a series of recommendations that could mitigate some of the challenges of the 'business as usual' approach in the CBACP area. These are summarised as follows:

- Demand Management
- Decentralised Infrastructure

The upfront capital cost of all the alternatives discussed in the Sustainable Infrastructure Strategy is significantly greater than the cost of business-asusual. However the savings in building costs (capex and opex) mean that the decentralised options (tri-generation and geothermal, non-drinking water recycling etc) will ultimately be cheaper than the other options over the long term.

On the basis of this preliminary assessment, it appears that the decentralised options offers the best emissions performance at the lowest economic cost with fully integrated solutions offering a significant value if recommendations can be implemented ahead of development.

8 Implementation

This chapter sets out the tasks which will be required to implement the CBACP. The implementation of the CBACP is not expected to happen in the immediate future – rather it will occur over time.

The preferred option is for implementation of the CBACP to be delivered through the provisions of the respective local planning schemes which may require Scheme Amendments by the City of Melville and the City of South Perth.

8.1 Statutory Planning Context and Operation

This Activity Centre Plan has been prepared in accordance with the *State* Planning Policy 4.2 Activity Centres for Perth and Peel (2010) and with reference to the guidelines in the WAPC's Activity Centre Plan Preparation Guidelines (2012).

The CBACP has implications for the Metropolitan Region Scheme and the local planning schemes for the City of Melville and City of South Perth, as outlined in Figure 28.

	Stages	Status	Approval Authority
udies ses	MRS Amendment	Not yet commenced	Western Australian Planning Commission; Minister for Planning
Planning st / process	Developer contribution scheme	Not yet commenced	Cities of Melville and South Perth; Western Australian Planning Commission; Minister for Planning
pment trol	TPS amendments	Not yet commenced	Cities of Melville and South Perth; Western Australian Planning Commission; Minister for Planning
Develo Con	Development applications and subdivisions		Cities of Melville and South Perth; Development Assessment Panels

Figure 28 Statutory Implementation Pathway

This Activity Centre Plan shall come into operation when it is endorsed by each of the Councils of the City of Melville and the City of South Perth. It will then be adopted by the Western Australian Planning Commission (WAPC). Implementation of the CBACP shall be via a range of Metropolitan Region Scheme and Local Planning Scheme Amendments, along with various infrastructure projects.

8.1.1 Amendments to the Metropolitan Region Scheme

In order to accommodate road widening along Canning Highway through the CBACP area, an amendment will be required to the Metropolitan Region Scheme (MRS).

The MRS amendment will be a key step in implementing the recommendations of the CBACP and to facilitate a mode shift from private car use to alternative modes of transport such as public transport, walking and cycling.

8.1.2 Amendments to the local planning schemes

In addition to Scheme Amendments required to enable the City of Melville and the City of South Perth to endorse the CBACP (CBACP, Part 1), both Local Governments will also be required to undertake a series of Scheme Amendments which reflect the CBACP.

The zones within the CBACP area will require review to ensure that the uses permitted under each zone are appropriate and align with the intent and vision of the CBACP. This may highlight the need to amend the zonings within the CBACP area or the uses permitted within zones. Uses not listed in the local planning schemes, such as small bars, could be included in the zoning table to facilitate this form of development in appropriate locations.

8.1.3 Special Consideration Areas

Canning Highway

It is very important to note that a detailed cross section design is currently being undertaken for the section of Canning Highway between Glenelg Road and

Henley Street which runs through the CBACP area. In the interim, and so that new development does not restrict the implementation of the planned widening and broader use of Canning Highway, it is recommended that a Planning Control Area be placed over the Canning Highway corridor, effectively requiring a greater setback than that which is currently required by the MRS for Canning Highway. The Planning Control Area would be made redundant at such time as the full MRS amendment is gazetted.

Cassey Street

The future bus station is located on a raised structure in O6. Long term connectivity (for public transport only) of the bus station is being designed currently, with a view to providing a Freeway overpass for bus movements which will join into Cassey Street. The levels and grades have not yet been determined, but it is expected that there will be a difference in level between the overpass as it ties in to Cassey Street and the existing road. A design for this section of the network is also currently being undertaken by MRWA.

It is recommended that a Development Control Area be established for those lots which are immediately adjacent to Cassey Street and all lots between Cassey Street and Canning Highway to the south. Once the detailed design of this future overpass is complete, a detailed design for this area will be required.

In principle, development of those lots which abut Cassey Street would be well served by providing parking facilities at the existing ground level and having first floor development addressing a new overpass/busway. The overpass could tie into the upper levels of a structure which provides access to the parking areas below. It is noted that the overpass is not intended for private vehicle traffic

8.1.4 Amendments to the Canning Bridge Activity Centre Plan

The CBACP has been prepared over an extensive period of time with substantial stakeholder input. Notwithstanding, a plan which is developed to consider growth over a 40 year period *should* be subject to review and refinement over that time.



Amendments to the Activity Centre Plan may be considered where, in the opinion of either the City of Melville or the City of South Perth the proposal has merit, is consistent with the Vision for the CBACP area and has community support.

Such proposals would require an amendment to the CBACP as per the enabling town planning schemes of the time. Such proposals would require further community engagement for the affected area including formal advertising.

8.2 Land Use and Development

Land use and development shall be in accordance with the guiding principles set out in the CBACP and more specifically in accordance with the Requirements and Desired Outcomes of the Design Guidelines.

To ensure that the development within the CBACP area is of a high quality and standard, it is recommended that a Design Advisory Group be formed to provide professional advice on the design aspects of the building. It will be mandatory that development applications for all new development and major alterations and additions be considered by the Design Advisory Group.

It should be noted that many applications will be approved by a Development Assessment Panel (DAP) due to the scale of the developments proposed in the centre. As the local government still undertakes the preliminary assessment and consultation of the DAP application, consideration by the Design Advisory Group will still be required.

8.3 Development Staging

Development stages reflect both infrastructure and built form staging. The delivery of built form is dependent on a range of services, transport, and community infrastructure prioritised in Section 8.4. Logical groupings of areas

that would be subject to or benefit from collections of services improvements – based on existing services catchments – are described as "Infrastructure Stages".

In the short term (development within 0 to 10 years) infrastructure investment should facilitate development staging that focuses on the Mixed Use Zones closest to the Canning Bridge Station Interchange and existing commercial activity. This will be predominantly within Q1 and Q2 where existing market demand and availability of appropriate development sites will create the most demand for investment. In addition to a focus on the Mixed Use Zone, short term staging will encourage development of the suburban interface – prioritising appropriate, lower scale development along the suburban edge to create a built form buffer to height and intensity in the Mixed Use Zone.

In reality, some new development is likely to occur immediately as it is understood that developers are awaiting the outcome of the CBACP. Whilst the CBACP contemplates a 'short term' and 'medium term' stage, it is recognised that some development will occur in the very near future.

Medium term staging (development within 11 to 20 years) will continue to consolidate the Mixed Use Zone, and facilitate expansion of intensity and development of the high density residential surrounds.

In the long term, ongoing development will continue to consolidate the CBACP area as a high functioning centre, with continued improvements in services and infrastructure.

The staging is illustrated in Figure 30 Eastern Quarters and Figure 31 which represent the Eastern and Western Quarters respectively. The earlier development which is expected to be seen is shown in the first image whilst the surrounding urban form remains. The second graphic in each series shows the short term development areas and the third graphic shows the final stages of build out. Development will not be uniform such as shown in these images; however, these images represent a preferred scenario of sensitive interface development whilst developing a high density urban core.

Development staging is further described in Table 9.

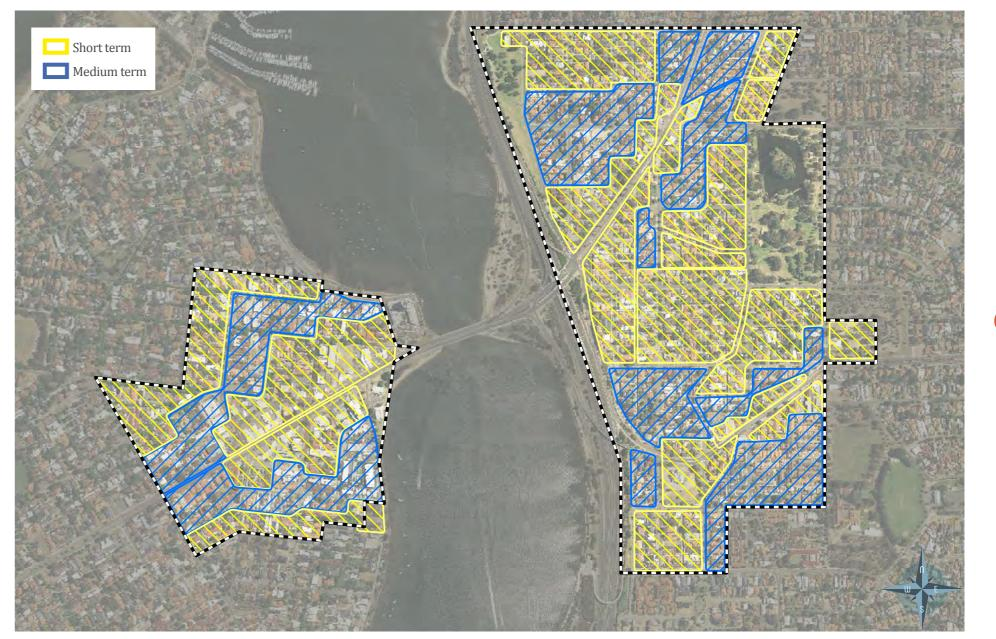


Figure 29 Development Staging





Figure 31 Western Quarters







Table 9 Development Staging

Quarter	Infrastructure Staging	Short Term (0-10 years) Focus on immediate Mixed Use area and create the suburban interface	Medium Term 11-20 years Consolidate Mixed Use area, and facilitate expansion of the centre and residential surrounds	Long Term Continue to consolidate the CBACP area
Q1	Any redevelopment in Q1 will have an impact on the servicing requirements of Q2, particularly in terms of wastewater.	Kintail Road development priority Centre Mixed Use up to 15 storey zone Residential up to 4 storey zone	Centre Mixed Use up to 10 storey zone Residential up to 8 storey zone	Ongoing development.
Q2	A holistic approach to services upgrades, particularly in relation to wastewater, is necessary to focus development in the Mixed Use area of the CBACP area, through treating individual catchments as a single infrastructure stage (Melville).	Moreau Mews ped link priority Centre Mixed Use up to 15 storey zone Residential up to 4 storey zone	Centre Mixed Use up to 10 storey zone Residential up to 8 storey zone	Ongoing development.
Q3		Centre Mixed Use areas, Residential up to 4 storey zone within Eastern Quaters	Cassey street area, Centre Mixed Use areas Residential up to 8 storey zone Centre Mixed Use areas, Residential up to 4 storey zone within South Perth 2 infrastructure stage	Ongoing development.
Q4	Any redevelopment activities within these areas will require downstream infrastructure upgrades, and notably these may all affect the Q3 Quarter directly, particularly in relation to wastewater which connects from outside the CBACP area through this area. Prioritisation of infrastructure upgrades within the Eastern Quarters will focus development on the Mixed Use area, and in closest proximity to the Q6.	Centre Mixed Use areas, Davilak public area priority, Residential up to 4 storey zone within the Eastern Quarters infrastructure stage	Centre Mixed Use areas, Davilak public area priority, Residential up to 8 storey zone Centre Mixed Use areas, Davilak public area priority, Residential up to 4 storey zone within Eastern Quarters infrastructure stage	Ongoing development.
Q5	ose area, and in closest proximity to the Qo.	Centre Mixed Use areas, Residential up to 4 storey zone within Eastern Quarters infrastructure stage	Centre Mixed Use areas, Residential up to 8 storey zone Centre Mixed Use areas, Residential up to 4 storey zone within Eastern Quarters infrastructure stage	Ongoing development
Q6	Development within the Q6 will require connection to services; development will likely be dependent on the Eastern Quarters infrastructure stage.	Bus station Light rail Pedestrian connections	Retail development and foreshore establishment. Pedestrian bridge activation.	Cassey street link

 Table 10 Critical transport infrastructure (short term, 0-10 years)

Road Infrastructure	Public Transport	Active Transport	Parking
Support planning for Public Transport Boulevards (Department of Transport; Cities of Melville and South Perth)	Establishment of "kiss and ride" facilities for Canning Bridge rail station (Public Transport Authority)	Develop path network (Local Connectors) (Cities of Melville and South Perth)	Develop a Parking Management Plan for the CBACP area, including requirements and guidance for Parking Control and Management Plans by developers as part of the development application process (Cities of Melville and South Perth)
Review modification to Canning Beach Road/Kintail Road/ Canning Highway Intersection (City of Melville)	Construction of new bus station within integrated transit hub, including new pedestrian access (Department of Transport; Public Transport Authority)	Design and construction of cycle and pedestrian access to new bus station (Public Transport Authority)	Implement a residential parking scheme that allows residents access to parking adjacent to their property at all times of the day. (Cities of Melville and South Perth)
Design and construction of Canning Highway road reservation to incorporate: • priority bus lanes in both directions; • dedicated cycle lanes; and • enhanced pedestrian experience (Main Roads, WA)	Consideration of an east- west rapid transit system along Canning Highway (Department of Transport; Public Transport Authority)	Design and construction of pedestrian crossings to Canning Highway (Main Roads, WA)	Ensure motor cycle parking is provided at appropriate locations within the CBACP area. (Cities of Melville and South Perth)
Design and construction of public transport boulevards (Cities of Melville and South Perth)	PTA to review bus services and facilities and improve as required (Public Transport Authority)	Improved pedestrian and cyclist facilities within the CBACP (Cities of Melville and South Perth)	Develop a way finding and parking signage system including real time parking availability signs for the CBACP area, consistent with the broader area to assist drivers to know where car parking facilities are located. (Cities of Melville and South Perth)
Design and construction of local accessways within relevant development stages (Cities of Melville and South Perth)			Implement a controlled parking zone (CPZ) in the CBACP area, particularly timed parking to discourage informal park and ride, and to encourage public transport use, higher turnover of parking bays and discourage long term parking. (Cities of Melville and South Perth)
Water sensitive urban design (WSUD) features within road reserves and public open spaces to treat stormwater runoff (Cities of Melville and South Perth)			Ensure adequate resources are allocated to parking enforcement within the CBACP area. (Cities of Melville and South Perth)





8.4 Infrastructure

The implementation of the CBACP will involve the coordination of a number of activities at State, regional and local level as well as the preparation of a number of key documents. A key task for the CBACP is to set the context for major infrastructure provision by the public sector agencies, in line with key development stages described in Section . This is shown in Table 10 and Table 18.

NB: It is important to note that whilst the CBACP can recommend infrastructure upgrades be funded and delivered through a variety of measures, State Government agencies are responsible for regional infrastructure and the CBACP can only influence (and Councils encourage) the implementation of the plan.

 Table 11 Critical services infrastructure (short term, 0-10 years)

Water		Power		Non-essential services	
Business as usual	Precinct-wide sustainability	Business as usual	Precinct-wide sustainability	(telecommunications and	
Waste	ewater			gas)	
Local distribution network upgrades (Water Corporation - headworks; developers - reticulation)	Recycled water feasibility study, (Cities of Melville and South Perth with Water Corp)	System capacity upgrades (Western Power)	Solar PV, and geothermal feasibility study (Cities of Melville and South Perth with alternative energy providers)	Connection to the National Broadband Network (NBN Co)	
Local pump station upgrades (Water Corporation)		Local upgrades – including additional transformers, switch gear and low voltage distribution (Western Power)		Reinforce existing bulk supply services (Atco Gas)	
Upgrade of South Perth main sewer (Water Corporation)				Distribution and reticulation of services (Atco Gas)	
Potential upgrade of downstream infrastructure including pump stations and end of catchment wastewater treatment plants (Water Corporation).					
Water					
Local reticulation upgrades (developers)					

 Table 12 Critical community infrastructure (short term, 0-10 years)

Urban Spaces	Parks	Schools and Community Facilities
Design and construction of urban spaces and linking spaces shown on Public Open Space plan. (Cities of Melville and South Perth)	Development and implementation of Landscape and Recreation master plans for McDougal Park and Olives Reserve. (City of South Perth)	Review capacity of existing schools, and schedule upgrades if required. Improve public transport linkages to nearby schools. (Department of Education)
Upgrade of active pathway connecting Q1 Quarter to Heathcote Lower area. (City of Melville)	Design and upgrade of Heathcote Lower area for active recreation (City of Melville)	

 Table 13 Necessary transport infrastructure (medium term, 11-20 years)

Road Infrastructure	Public Transport	Active Transport	Parking
Design and construction of local accessways within CBACP area (Cities of Melville and South Perth)	PTA to review bus and rail services and facilities and improve as required (Public Transport Authority)	Develop path network (all path and road types) (Cities of Melville and South Perth)	Develop multistorey decked car parks for communal parking in the CBACP area (Cities of Melville and South Perth)
Construction of the southbound Kwinana Freeway on ramp from Manning Road (Main Roads, WA)	Continual improvements to public transport infrastructure in accordance with the Department of Transport's Public Transport Plan for Perth in 2031 (Public Transport Authority)	Enhance regional active pathway network as part of foreshore works (Department of Transport)	Investigate the feasibility and potential location of reserved bays for the future introduction of car sharing schemes (Cities of Melville and South Perth)
Replace Canning River Bridge Traffic Bridge (Main Roads, WA)	Design and construction of light rail link from Curtin University to the CBACP area (Department of Transport; Public Transport Authority)	Redevelop retained northern timber bridge as pedestrian and cycle way (Main Roads, WA)	
Progress development of movement network (Cities of Melville and South Perth)			
Water sensitive urban design (WSUD) features (such as biofiltration swales) within foreshore reserves to treat road stormwater runoff (Cities of Melville and South Perth)			

 Table 14 Necessary services infrastructure (medium term, 11-20 years)

Water		Po	Power	
Business as usual	Precinct-wide sustainability	Business as usual	Precinct-wide sustainability	Non-essential services (telecommunications and gas)
Wastewater				gao,
Local distribution network upgrades (Water Corporation - headworks; developers - reticulation)	Develop recycled water facility (service provider)	System capacity upgrades (Western Power)	Developer alternative energy facility (most likely geothermal) (service provider)	Reinforce existing bulk supply services (Atco Gas)
Local pump station upgrades (Water Corporation)		Local upgrades – including additional transformers, switch gear and low voltage distribution (Western Power)		Distribution and reticulation of services (Atco Gas)
Upgrade of South Perth main sewer (Water Corporation)				
Upgrade of downstream infrastructure including pump stations and end of catchment wastewater treatment plants if not already completed (Water Corporation)				
Water				
Upgrade existing 610mm pressure main, as part of the Canning River Bridge replacement (Water Corporation; Main Roads)				
Local reticulation upgrades (developers)				

 Table 15 Necessary community infrastructure (medium term, 11-20 years)

Urban Spaces	Parks	Schools and Community Facilities
Enhancement of public realm on all	Investigation, design, and construction of natural spaces,	Delivery of community facilities (e.g. centres, libraries, meeting places)
local streets	including wetland re-establishment along Swan and Canning	focussed around urban spaces and linking spaces as part of new
(Cities of Melville and South Perth)	River fringe.	buildings.
	(Cities of Melville and South Perth)	(developers)
	Delivery of foreshore open space improvements as part of Q6 (Public Transport Authority; Department of Transport)	

 Table 16
 Supporting transport infrastructure (long term, 21+ years)

Road Infrastructure	Public Transport	Active Transport	Parking
Progress development of movement network (Cities of Melville and South Perth)	Construction of Cassey Street Link to Bus Station (uncommitted, subject to design and confirmation) (Public Transport Authority)	Progress development of path network (all path and road types) (Cities of Melville and South Perth)	Regularly monitor the parking profile to assess its operation and effectiveness and highlight issues. This information will allow targeted remedial measures; provide a good base study for subsequent changes and also application to other areas. An annual survey is considered appropriate. (Cities of Melville and South Perth)
Progress Regional Road Initiatives (Main Roads, WA)	Establishment of ferry services within Q6 (Public Transport Authority)	Enhance regional active pathway network as part of foreshore works (Department of Transport)	

 Table 17 Supporting services infrastructure (long term, 21+ years)

Water		Power		Non-essential services
Business as usual	Precinct-wide sustainability	Business as usual	Precinct-wide sustainability	(telecommunications and
Wastewater				gas)
Continued local distribution network upgrades (Water Corporation - headworks; developers - reticulation)	Maintain recycled water facility (service provider)	System capacity upgrades (Western Power)	Maintain alternative energy facility (service provider)	Reinforce existing bulk supply services (Atco Gas)
Upgrade of downstream infrastructure including pump stations and end of catchment wastewater treatment plants if not already completed (Water Corporation)	Consider new initiatives (service providers/ others)	Local upgrades – including additional transformers, switch gear and low voltage distribution (Western Power)	Consider new initiatives (service providers/ others)	Distribution and reticulation of services (Atco Gas)
Water				
Potential upgrade to local storage at Melville Reservoir (Water Corporation)				

 Table 18 Supporting community infrastructure (long term, 20+ years)

Urban Spaces	Parks	Schools and Community Facilities
Ongoing enhancement of public realm on all local streets (Cities of Melville and South Perth)	Progress investigation, design, and construction of natural spaces, including wetland re-establishment along Swan and Canning River fringe. (Cities of Melville and South Perth)	Ongoing delivery of community facilities (e.g. centres, libraries, meeting places) focussed around urban spaces and linking spaces as part of new buildings. (developers)
	Ongoing delivery of foreshore open space improvements as part of Q6 (Public Transport Authority; Department of Transport)	

Two Fynlanatory Section

8.5 Actions

The following key actions are proposed for the CBACP area.

Key Actions	Responsible/ Referral Authority
Governance Arrangements for sustainable infrastructure delivery	
Canvass affected local governments and WAPC Infrastructure Coordination Committee to investigate a district energy system.	Local government
Consult with the Economic Regulatory Authority and relevant ministers and departments (Planning, Water, Energy, and Local Government) to investigate a district energy system.	Local government
Further Studies for sustainable infrastructure delivery	
Undertake Solar PV concept viability study	Local government
Undertake Geothermal energy concept viability study	Local government
Undertake recycled water concept viability study	Local government
Undertake commercial viability study for service delivery implementation options	Local government
Undertake commercial viability study for distributed thermal energy	Local government
Approvals	
Refer and obtain approval for any Local planning scheme amendments prior to advertising.	EPA
Obtain clearing permits (where necessary) for native vegetation clearing and for any clearing in the Swan Canning River ESA	EPA
Undertake contaminated site investigations where necessary for management and remediation of the site. Liaise with the Department of Environmental Regulation.	Local government and/or land owner in liaison with DER
Where necessary, undertake an acid sulfate soil management plan.	DER
Advertise and obtain approval for impacts on the Swan River.	Swan River Trust (in the future by DPaW)
Obtain a permit for any works that will disturb the Swan and Canning River bed or banks	DoW
Consider Aboriginal Heritage issues for any development along the foreshore Consent of the Minister via a Section 18 application to the Department of Aboriginal Affairs will be required to impact these sites.	DAA and Minister for Aboriginal Affairs.
Discuss potential Native Title implications associated with use and development of land within the study area at an early stage.	DAA and the Native Title Claimants
Obtain a licence where any state heritage sites are to be removed or impacted by future works, a licence will be required.	Heritage Council of Western Australia
Obtain a licence for any development/redevelopment of Canning River Bridge.	Heritage Council of Western Australia

8.6 Developer Contributions

Roles and responsibilities for provision of infrastructure – including transport, services, and community infrastructure – is complex within infill redevelopment projects such as the CBACP.

Development within the CBACP area requires upgrading of both local and regional infrastructure; the demand for these infrastructure upgrades will result from both development within and external to the CBACP area. The complex relationships between existing community demand, increasing demand within the CBACP area, and increasing demand outside of the CBACP area creates challenges in confirming to what extent developers are responsible for upgrading regional infrastructure due to increased local demand, and how this responsibility is implemented in line with infrastructure staging.

The potential to 'levy' major development proposals within the CBACP area in order to build up a fund for public infrastructure can be implemented through a Development Contribution Plan (DCP) – through local planning schemes. This tool can coordinate the sharing of the cost of common infrastructure between developing landowners across the CBACP area. Infrastructure would include transport infrastructure, services infrastructure, along with public realm and park investment. The delivery of an integrated, decentralised energy and water scheme, to achieve sustainability and cost efficiencies for services infrastructure, would need to be funded via a combination of development contributions and user charges.

There is significant risk to adequate and equitable funding of infrastructure if scheme amendments are progressed and development approved without a DCP in place. A development contribution plan does not have effect until it is incorporated into a local planning scheme or at least seriously entertained through initiation of the scheme amendment. Accordingly any development that occurs before this point would not be liable to contribute to the DCP. Separate

development contribution plans will be required for the Cities of Melville and South Perth.

A DCP is also the logical instrument to seek and incorporate any applicable grants from Commonwealth (e.g. Infrastructure Australia) or State government which will offset developer contributions, and may well be critical to successful implementation of the CBACP. A comprehensive DCP incorporating a Capital Plan provides a transparent plan underpinned by the statutory power of a local scheme.

The following framework should guide the preparation of a development contribution plan to support the CBACP.

8.6.1 Purpose of a Development Contribution Plan for the Canning Bridge Activity Centre Plan area

The purpose of development contribution plans for the CBACP is to:

- Provide for the equitable sharing of the costs of infrastructure and administrative costs between owners across the CBACP area;
- Ensure that cost contributions are reasonably required as a result of the subdivision and development of land in the development contribution area; and
- Coordinate the timely provision of Infrastructure to deliver the CBACP.

8.6.2 Development Contribution Plan Inclusions

A development contribution area for the CBACP area should address a range of infrastructure and cost parameters, including both infrastructure and administrative items.

Infrastructure includes standard infrastructure items (services and facilities) and community infrastructure, including sporting and recreational facilities; community centres; child care and after school centres; libraries and cultural facilities and such other services and facilities for which development



contributions may reasonably be requested having regard to the objectives, scope and provisions of the Western Australian Planning Commission *State Planning Policy 3.6 Development Contributions for Infrastructure*.

Administrative items include the administrative matters required to be carried out by or on behalf of the Council in order to prepare and (with respect to standard infrastructure items) implement the development contribution plan, including legal, accounting, planning engineering, and other professional advice.

Infrastructure costs to be included in a DCP include costs reasonably incurred for the acquisition and construction of infrastructure. Administrative costs to be included in a DCP include costs reasonably incurred for the preparation and (with respect to standard infrastructure items) implementation of the development contribution plan.

DCP inclusions must clearly result from a need for that infrastructure based on analysis of the demand created by the CBACP. There must be an established nexus between the infrastructure and demand created by the new development within the CBACP area. Where demand for infrastructure cannot be reasonably attributed to the CBACP area, it will be difficult to justify its inclusion within a DCP.

In identifying DCP inclusions, there must be a clear differentiation between district infrastructure requirements – the demand for which is generated by broader sub-regional growth – and local infrastructure requirements - the demand for which is generated only by growth within the CBACP area. Infrastructure required to manage sub-regional or district demand, whilst it may be located within or influenced by the CBACP area, is unlikely to meet tests of need and nexus for a local DCP.

An indication of infrastructure within and required for delivery of the CBACP is shown in table 19 (right).

Table 19 Development Contribution Plan Items

*	Table 19 Development Contribution Plan Items			
Local Infrastructure	District or Sub-Regional Infrastructure			
These items should be considered within a DCP for the CBACP area.	These items are unlikely to meet policy requirements in relation to need and nexus within a DCP for the CBACP area.			
Transport Infrastructure				
Public Transport Boulevards	Canning Bridge Station Interchange			
Local Connectors	Canning Highway			
Local Access ways	Canning River Bridge			
Active Pathways	Manning Road			
	Manning Road southbound freeway onramp			
	Cassey Street Link to bus station			
	Ferry terminals and services			
Services Infrastructure				
Wastewater				
Local distribution network upgrades	Upgrade of South Perth main sewer			
Local pump station upgrades	Potential upgrade of downstream infrastructure including pump stations and end of catchment wastewater treatment plants			
Decentralised wastewater systems				
Water				
Local reticulation upgrades	Upgrade existing 610mm water pressure main			
Decentralised non-drinking water systems	Potential upgrade to local storage at Melville Reservoir			

cont.)	Power	
0)		
	Local upgrades - including	
	additional transformers, switch	C
	gear and low voltage distribution (Western Power)	System capacity upgrades (Western Power)
	Decentralised energy systems	
	Community Infrastructure	
	Urban spaces	
	Linking pathways	
	Public open space upgrades	
	Community centres, libraries,	
	meeting places	
	Administration Costs	
	Preparation of Canning Bridge Activity Centre Plan	
	Planning of decentralised infrastructure systems	
	Preparation of developer	
	contribution plan, including all	
	infrastructure design and costings.	
	The inability to finance district and sub-	regional infrastructure upgrades

The inability to finance district and sub-regional infrastructure upgrades through developer contributions gives a financial incentive for governments to explore decentralised infrastructure. With decentralised systems, the need for district and sub-regional upgrades is reduced. The decentralised infrastructure costs can be managed through a DCP as the demand and nexus is clear - the decentralised infrastructure would only service the CBACP area.

8.6.3 Recommended development contribution areas

Individual development contribution plans are required for the Cities of Melville and South Perth. Each development contribution plan would be incorporated into the relevant local planning scheme.

In calculating both the area of an owner's land and the total area of land in a development contribution area, the following areas would be excluded:

- roads designated under the Metropolitan Region Scheme as primary regional roads and other regional roads (i.e. Kwinana Freeway and Canning Highway);
- b. existing public open space;
- c. existing government primary and secondary schools; and
- d. such other land as is set out in the development contribution plan;

8.6.4 Guiding principles for development contribution plans

The development contribution plan(s) for the CBACP should be prepared in accordance with the following principles:

- Need and the nexus; the need for the infrastructure included in the plan
 must be clearly demonstrated (need) and the connection between the
 development and the demand created should be clearly established (nexus).
- *Transparency*; both the method for calculating the development contribution and the manner in which it is applied should be clear, transparent and simple to understand and administer.
- Equity; development contributions should be levied from all developments within a development contribution area, based on their relative contribution to need.
- Certainty; all development contributions should be clearly identified and methods of accounting for cost adjustments determined at the commencement of a development.





- Efficiency; development contributions should be justified on a whole of life capital cost basis consistent with maintaining financial discipline on service providers by precluding over recovery of costs.
- Consistency; development contributions should be applied uniformly
 across a development contribution area and the methodology for applying
 contributions should be consistent.
- Right of consultation and review; owners have the right to be consulted on
 the manner in which development contributions are determined. They also
 have the opportunity to seek a review by an independent third party if they
 believe the calculation of the costs of the contributions is not reasonable.
- Accountable; there must be accountability in the manner in which development contributions are determined and expended.

8.6.5 Recommended content of development contribution plan

Development contribution plan(s) for the CBACP should specify:

- the development contribution area to which the development contribution plan applies (most likely based upon infrastructure catchments);
- the infrastructure and administrative items to be funded through the development contribution plan;
- the method of determining the cost contribution of each owner; and
- the priority and timing for the provision of infrastructure.

8.6.6 Development contribution plan report and cost apportionment schedule

Once a development contribution plan comes into effect, the Council is to adopt and make available a development contribution plan report and cost apportionment schedule to all owners in the development contribution area.

The development contribution plan report and the cost apportionment schedule

should set out in detail the calculation of the cost contribution for each owner in the development contribution area, based on the methodology provided in the development contribution plan, and should take into account any proposed staging of the development. The development contribution plan report and the cost apportionment schedule would not form part of the scheme, but once adopted by the Council will be subject to review.

8.6.7 Determination of cost contributions

The determination of infrastructure and administrative costs would be based on amounts expended by Council/agencies in delivering infrastructure. However, when expenditure has not occurred, determination would be based on the best and latest estimated costs available to the local governments. These costs would be included in the cost apportionment schedule and reviewed at least annually by the Council, until the expenditure on the relevant item of infrastructure or administrative costs has occurred. Costs should be independently certified.

Development contribution plan(s) for the CBACP should include clear processes for the review and arbitration of individual cost contributions, should there be disagreement between an owner and the cost contribution determined in the cost apportionment schedule.

8.6.8 Owner liability for cost contributions

At the time of development, an owner must make a cost contribution in accordance with the applicable development contribution plan. Appropriate trigger points for requiring cost contributions include:

- the Western Australian Planning Commission endorses its approval on the deposited plan or survey strata plan of the subdivision of the owner's land within the development contribution area;
- the commencement of any development on the owner's land within the development contribution area;

- the approval of any strata plan by the Council or Western Australian Planning Commission on the owner's land within the development contribution area; or
- the approval of a change or extension of use by the Council on the owner's land within the development contribution area.

The liability to pay a cost contribution will only occur once. The amount of any cost contribution for which an owner is liable, but has not paid, is a charge on the owner's land to which the cost contribution relates, and the Council may lodge a caveat, at the owner's expense, against the owner's certificate of title to that land. If the cost contribution is paid in full, the Council, if requested to do so by the owner and at the expense of the owner, is to withdraw any caveat lodged to guarantee payment.

8.6.9 Administration of funds

To administer development contributions, each local government will be required to establish and maintain a reserve account in accordance with the Local Government Act 1995 for each development contribution area. The purpose of such a reserve account or the use of money in such a reserve account is limited to the application of funds for that development contribution area.

8.6.10 Shortfall or excess in cost contributions

If there is a shortfall in the total of cost contributions when all cost contributions have been made or accounted for in a particular development contribution area, the Council may elect to:

- fund the shortfall;
- enter into agreements with owners to fund the shortfall; or
- raise loans or borrow from a financial institution.

Where Council elects to fund any shortfall, they have the ability to impose a differential rate to a specified development contribution area to recoup investment.

If there is an excess in funds available to the development contribution area when all cost contributions have been made or accounted for in a particular development contribution area, the Council is to refund the excess funds to contributing owners for that development contribution area. To the extent, if any, that it is not reasonably practicable to identify owners and/or their entitled amount of refund, any excess in funds can be applied to the provision of additional facilities or improvements in the development contribution area.











