



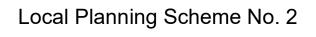
Whilst all care has been taken to accurately portray the current Scheme provisions, no responsibility shall be Department of **Planning**, taken for any omission or errors in this documentation. Lands and Heritage

Consultation with the respective Local Government L should be made to view a legal version of the Scheme. Please advise the Department of Planning, Lands and Heritage of any omissions or errors in the document at Spatialdata@dplh.wa.gov.au

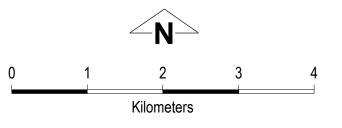
Produced by GeoSpatial Research and Modelling, Department of Planning, Lands and Heritage.

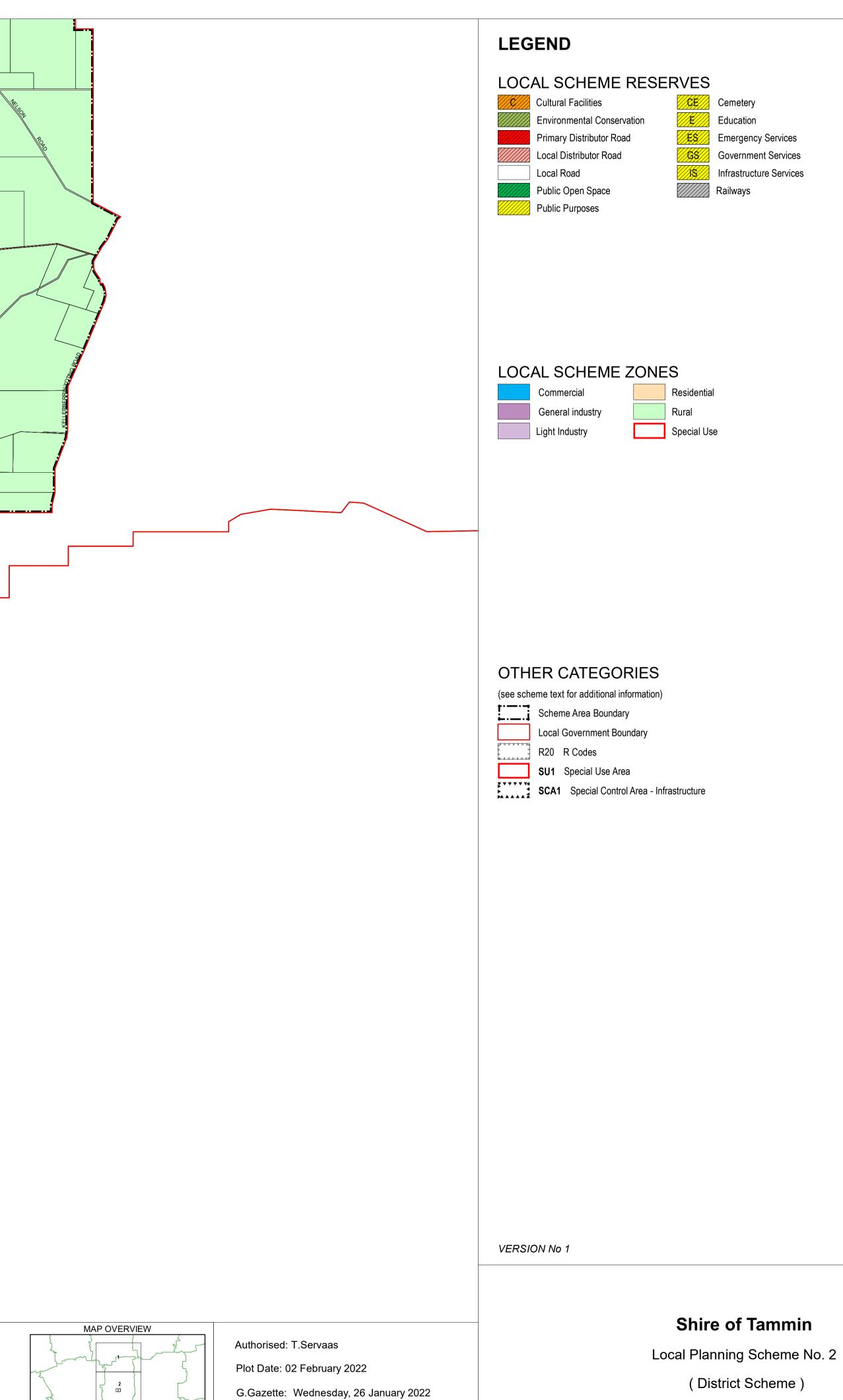
Base Information Supplied by the Western Australian Land Information Authority, SLIP 1180-2020-1





(District Scheme)





Local Planning Scheme Map No. 3 of 4 MAP: Tammin South