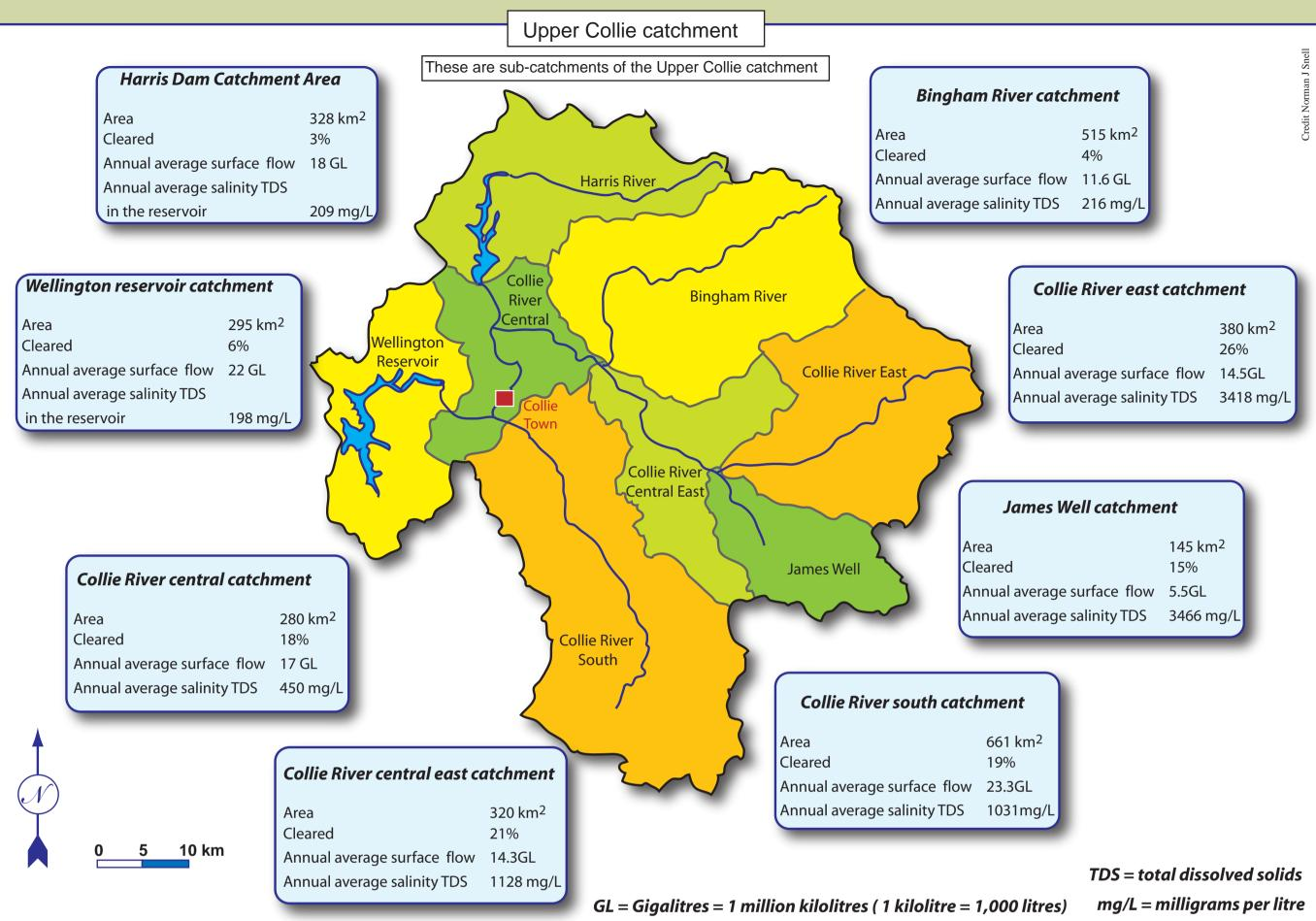


Built-up area; National route marker	31		
Principal road and highway; Cutting			
Secondary road; Embankment			
Minor road; Road bridge			
Vehicular track			
Gate: Cattle grid	<b>X</b> 0		
Railway, multiple track; Station; Railway bridge			
Railway, single track; Railway tunnel	,,,		
Light railway or tramway			
Power transmission line			

Fence; Levee or bank		- +++	******
Mine; Windmill; Yard; Quarry*		8	0
Building/s; Church; Ruin; Drive-in theatre			nin 😪
Trig station; Bench mark; Spot elevation	.BM	306	. 220
Cliff: Contour with value: Depression contour	rerie	400	-0
Forest, dense ; medium ; scattered	4.1	4.2	222
Scrub, dense; medium; scattered	17	19. 19	13
Tropical rainforest; Pine plantation		N.	121
Orchard, plantation or vineyard; Mangrove			
Windbreak	_		

Lake, perennial; Stream, perennial	0
Lake, intermittent; Stream, intermittent	( and
Lake, mainly dry; Stream, mainly dry	
Swamp, perennial; intermittent	
Land subject to inundation; Rice field	
Bore or well; Spring; Tank or small dam	*
Breakwater; Pier; Waharf,	
Wreck, exposed; Lighthouse	1
Rock, bare or awash; Foreshore flat; Sand	• .
Reef; Rock ledge	





1. Harris dam wall



4. Harris reservoir and pump station



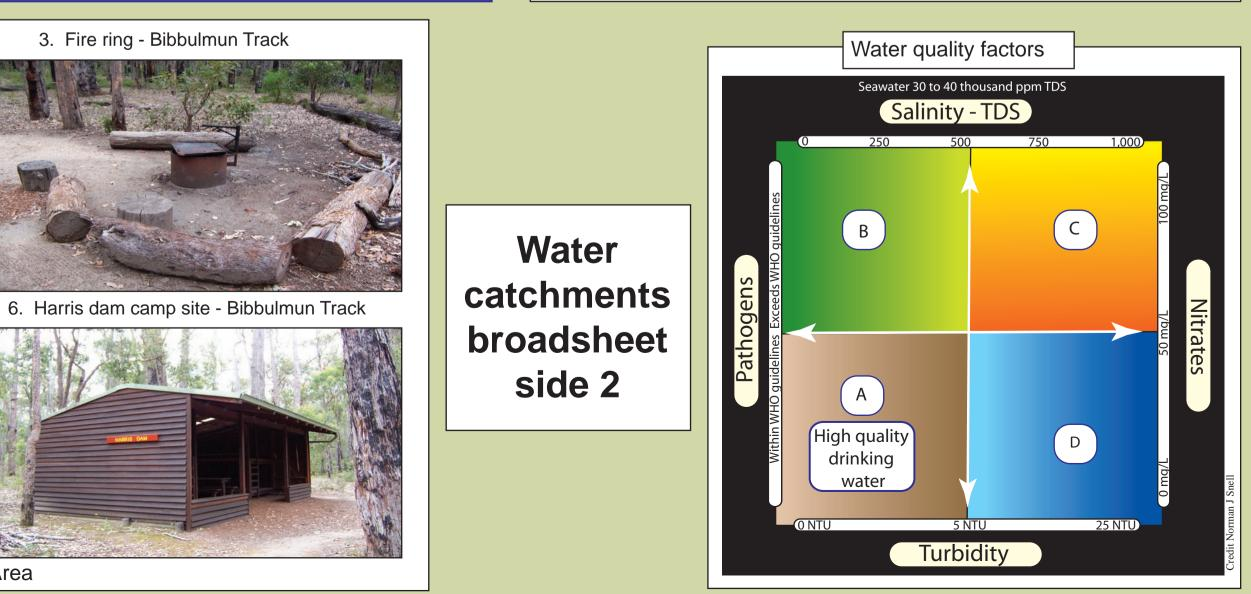



2. Muja power transmission line

5. Harris Dam Catchment Area gravel road



Built features found in the Harris Dam Catchment Area



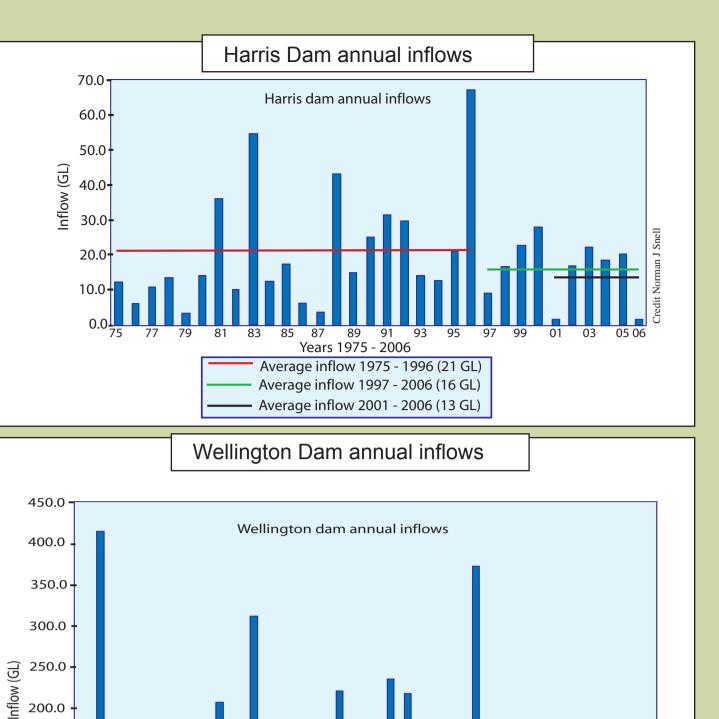


150.0 -

100.0

50.0

0.0



85 87

89

Average inflow 1975 - 1996 (135 GL)

Average inflow 1997 - 2006 (89 GL)

Average inflow 2001 - 2006 (74 GL)

Years 1975 - 2006