

# Jurien

## groundwater allocation plan



Looking after all our water needs

Water resource allocation planning series Report no 27 August 2010

# Jurien

groundwater allocation plan

Department of Water Water resource allocation planning series Report no 27 August 2010 Department of Water

168 St Georges Terrace Perth Western Australia 6000 Telephone +61 8 6364 7600 Facsimile +61 8 6364 7601 www.water.wa.gov.au

© Government of Western Australia 2010

August 2010

This work is copyright. You may download, display, print and reproduce this material in unaltered form only (retaining this notice) for your personal, non-commercial use or use within your organisation. Apart from any use as permitted under the *Copyright Act 1968*, all other rights are reserved. Requests and inquiries concerning reproduction and rights should be addressed to the Department of Water.

ISSN 1327-8428 (print) ISSN 1834-2620 (online)

ISBN 978-1-921468-12-4 (print) ISBN 978-1-921468-13-1 (online)

#### Acknowledgements

The Department of Water would like to acknowledge the following for their contribution to this publication: Rebecca Palandri, Katherine Bozanich, Craig Scott, Natalie Lauritsen, Lazarus Leonhard and Sally Bowman.

For more information about this report, contact:

Regional Manager, Mid West Gascoyne Region Department of Water 94 Sanford Street Geraldton, Western Australia 6531 Telephone 08 9965 7400 Facsimile 08 9964 5983

#### Disclaimer

This document has been published by the Department of Water. Any representation, statement, opinion or advice expressed or implied in this publication is made in good faith and on the basis that the Department of Water and its employees are not liable for any damage or loss whatsoever which may occur as a result of action taken or not taken, as the case may be in respect of any representation, statement, opinion or advice referred to herein. Professional advice should be obtained before applying the information contained in this document to particular circumstances.

This publication is available at our website <<u>www.water.wa.gov.au</u>> or for those with special needs it can be made available in alternative formats such as audio, large print, or Braille.





# Foreword

The Jurien groundwater allocation plan provides the Department of Water's direction for the allocation and licensing of the groundwater resources in the Jurien groundwater area.

The department allocates groundwater that is used for a wide range of purposes. Our aim is to ensure that the use of our groundwater resources is efficient and fit for purpose. We also balance current uses and future demand, while maintaining our water-dependent ecosystems and the water resource. This is important for the state's Mid West region because demand for water from competing industries is likely to rapidly change this balance unless it is carefully managed.

Our goal is to manage the groundwater resources in the Jurien groundwater area in the best interests of the whole community, considering the water needs of regional development while maintaining the region's natural water assets.

Your input through the submissions we received on the Jurien groundwater area allocation plan: for public comment has helped us to improve the plan. Our responses to the submissions are described in Statement of response – Arrowsmith and Jurien groundwater allocation plans.

Dr Graham Jacobs MLA Minister for Water; Mental Health



# Contents

Foreword		iii
Summary		vii
1	Introduction	1
1.1	Purpose of the plan	2
1.2	Scope of the plan	2
1.3	The plan area	2
1.4	Water resources covered by this plan	3
1.5	When and for how long will this plan apply?	7
1.6	Updating legislation and this plan	7
2	What we want this plan to achieve and how we will measure it	8
2.1	Objectives	8
2.2	How will the plan achieve its objectives?	8
3	Allocation limits	9
3.1	Components of the allocation limit	9
4	Allocation and licensing policies	12
4.1	Approach to allocating water	12
4.2	Groundwater licensing	13
4.3	Licensing policies	15
5	Monitoring program	22
5.1	Program description	22
5.2	Current program	22
5.3	Review of the monitoring program	23
6	Implementing and evaluating the plan	25
6.1	Implementing the plan	25
6.2	Evaluating and reviewing the plan	27
Appendices		
Appendix A	— Summary of the hydrogeology in the Jurien groundwater area	30
Glossary		37
Shortened fo	orms	39
References		40
Recommend	led reading	42



## Figures

Figure 1	The plan area (Jurien groundwater area) and subareas	4
Figure 2	Unconfined aquifer boundaries in the Jurien groundwater area	5
Figure 3	Confined aquifer boundaries in the Jurien groundwater area	6
Figure 4	The department's monitoring bores in the Jurien groundwater area	24

## Tables

Table 1	Groundwater allocation limits and water available for licensing	11
Table 2	Main strategic and operational policies that apply to the Jurien groundwater area	16
Table 3	Licensing policies that apply to the plan area	17
Table 4	Department of Water monitoring bores in the Jurien groundwater area	22
Table 5	Actions for implementing this plan	26
Table 6	Actions for future planning	26
Table 7	Performance indicators to measure the plan's performance	27

# Summary

Jurien groundwater allocation plan

The Department of Water uses water allocation plans to manage how water is taken from groundwater and surface water systems.

We manage our groundwater systems in the context of the whole of water cycle. Our challenge is to meet existing and future demand while maintaining the productive base of the natural resource and its dependent ecosystems, now and into the future.

#### Need for a plan in this area

The Jurien groundwater area extends from the coast to the Darling Scarp in the Northern Perth Basin. Agricultural production, public water supply and mining are the major water uses in the Jurien groundwater area. The distribution of groundwater resources and the competition for groundwater is such that careful management is required.

This allocation plan builds on and supersedes previous allocation plans established for this area (see WRC 2002; WAWA 1995).

This allocation plan provides:

• an update on how we allocate and licence groundwater in the Jurien groundwater area

- our approach to managing the effects of abstraction on groundwater quality and groundwater-dependent ecosystems
- how we will implement and review the allocation plan.

The plan will be used to manage the allocation of groundwater for a variety of industries including mining and agriculture, and for the expected growth in population along the coast as the region expands.

## Finalising the plan using the public submissions

This plan has been finalised by using the public submissions received on the Jurien groundwater area allocation plan: for public comment (DoW 2009a). We received eight submissions from a range of individuals and groups. Our response to the comments received and how they have improved this plan are described in Statement of response – Arrowsmith and Jurien groundwater allocation plans (DoW 2010a).

#### Water use and availability

The department considered the current groundwater resources and their quality in determining the amount of water available for allocation in this plan. The total volume of water available for take annually from all groundwater resources in the Jurien groundwater area is 94.6 GL. Of this total, 91.6 GL of groundwater can be allocated for licensing from all aquifers and subareas annually, with approximately 3.0 GL exempt from licensing for stock and/or domestic purposes.

The volume of licensed entitlements in the Jurien groundwater area in April 2010 was 18.7 GL for general consumption and 1.5 GL for public water supply. We have reserved 7.0 GL for public water supply to meet demand until 2040. There is approximately 64.4 GL from all resources available for new users.

The Jurien groundwater area contains eight sedimentary aquifer systems and fractured rock aquifer systems. The Superficial, Yarragadee and Leederville-Parmelia aquifers are the main groundwater resources used. Other sedimentary aquifers are localised and have lower yields which makes them less useful as a water resource.

Although groundwater is available throughout the plan area, complex hydrogeology, naturally variable water quality and the distribution of each aquifer may restrict possibilities for abstraction in particular cases.

Future groundwater use in the Jurien groundwater area will be constrained by the quality and quantity of groundwater available for licensing. The high demand will result in competition for groundwater between various industries.

Once the allocation limits have been reached, meeting further demand will only be possible by increasing water use efficiency, by trading or by developing alternative sources.

## Allocation and licensing approach

The plan sets out the department's approach to water allocation in the Jurien groundwater area. The plan directs how the department allocates groundwater through the licensing process. This includes how we manage the impacts of use and the policies for granting licence entitlements. All licensing decisions will be made in accordance with the objectives of the plan.

# Chapterone

Introduction

This water allocation plan provides the Department of Water's direction on how groundwater in the Jurien groundwater area will be allocated and managed under the current *Rights in Water and Irrigation Act 1914.* 

This plan updates and replaces Managing the water resources of Jurien groundwater area WA – Interim sub-regional allocation strategy (WRC 2002).

This plan applies to all groundwater users in the Jurien groundwater area.

The plan provides a systematic and transparent approach to groundwater licensing and promotes the responsible and efficient use of groundwater.

The department developed this plan in response to:

- demand for groundwater to meet population growth along the coastal areas
- growth and competing demand for groundwater between industries, particularly in high water use areas
- the existing and potential environmental impacts resulting from groundwater abstraction.

The challenge for water allocation in the Jurien groundwater area is promoting efficient and fit-for-purpose use of groundwater resources that have variable quality and capacity within the limits set by the department. The complex nature of the groundwater resources and their location means that the groundwater is not always present in sufficient quantities or of a particular quality to meet demand.

This has led to many water use sectors being concentrated in areas where there is water of appropriate quantity and quality. Industries wanting to use groundwater should be matched with the appropriate source and quality of water to achieve the highest and best use of the groundwater resources.

A number of technical documents have informed the development of this plan, and explain the reason for the plan and background to the decisions made in it. They include:

- Statement of response Arrowsmith and Jurien groundwater allocation plans (DoW 2010a)
- Jurien groundwater area allocation plan: for public comment (DoW 2009a)
- Review of the Jurien and Arrowsmith groundwater allocation limits (DoW 2009b)
- Jurien groundwater area subarea reference sheets (DoW 2009c)
- Environmental considerations for groundwater management in the Northern Perth Basin (Del Borrello and Benton, 2009)
- Groundwater vision Northern Perth Basin (NACC and DoW 2007)

The references section contains other environmental and planning related references that have been used to develop this plan.



The purpose of the plan is to guide sustainable groundwater allocation decisions, while promoting efficient use of the resources to optimise water use for regional growth.

#### 1.1.1 Visions for water management in the Northern Perth Basin area

Our broader visions and directions for water resource management in the Jurien groundwater area will be communicated through the forthcoming Mid West Regional water plan. This strategic water plan will provide guidance for the management, conservation and development of all water resources in the region for the next 20 years. It will describe the challenges we face and the action needed to respond to these challenges.

### 1.2 Scope of the plan

The department has developed this plan using a level two allocation planning response (R2). For an R2 response, the department develops an allocation plan, including setting allocation limits (see DoW 2009b) using available information and uses these limits as the main instrument for protecting the water-dependent environment. This is appropriate for a category two (C2) level of use (where resources in the plan area are generally less than 70% allocated). The plan provides:

 the allocation planning boundaries, by subarea and groundwater resource Jurien

groundwater allocation plan

- the amount of groundwater available for allocation
- our approach to managing groundwater including:
  - the objectives for the water resource and water management
  - policies for allocating water licence entitlements
  - how we will implement, evaluate and review the plan.

#### 1.3 The plan area

#### 1.3.1 Location

The Jurien groundwater area is located in the Northern Perth Basin, 150 km to 210 km north of Perth and covers an area of about 5012 km<sup>2</sup>. The plan area is located between the Gingin groundwater area (south) and the Arrowsmith groundwater area (north). The Jurien groundwater area covers half of the Shire of Dandaragan and part of the Shire of Moora (Figure 1).

#### 1.3.2 Proclamation

The groundwater resources in the Jurien groundwater area were originally proclaimed in 1978, and varied in 1990 under the *Rights in Water and Irrigation Act 1914.* The proclamation authorised the licensing of groundwater abstraction to protect the water resources for all users.

Introduction

# 1.4 Water resources covered by this plan

For allocation planning and licensing purposes, the department has divided the Jurien groundwater area into five subareas (Figure 1). Their boundaries are based on hydrogeological information, such as fault lines or major aquifer features.

The department defines a groundwater resource as an aquifer in a given subarea, and sets an allocation limit for each resource (see Section 3).

The plan covers the unconfined and confined (including semi-confined) groundwater resources of the Jurien groundwater area. The aquifer boundaries that the department has used to define the resources for this plan are shown in Figure 2 (unconfined) and Figure 3 (confined).

Each aquifer has different groundwater characteristics that are associated with a saturated hydrogeological formation, location and groundwater recharge.

A brief summary of the hydrogeology of the Jurien groundwater area is given in Appendix A. The following aquifers have been identified based on the geology and hydrogeology in the Jurien groundwater area. They are listed according to age and depth

1	Superficial
2	Surficial
3	Mirrabooka
4	Leederville-Parmelia
5	Yarragadee
6	Cattamarra
7	Eneabba
8	Lesueur

Of the eight aquifers, the Superficial, Leederville-Parmelia and Yarragadee aquifers currently provide most of the water abstraction (for public water supply, agriculture, horticulture and mining).

Many of the groundwater resources in the Jurien groundwater area have naturally variable water quality (ranging from fresh to saline) and several of the confined aquifers are present only in small areas of a particular subarea (see Figure 3 and Appendix A).

To find out which subarea a particular property is located in see *Jurien* groundwater area subarea reference sheets (DoW 2009c) or contact the department's Mid West Gascoyne regional office in Geraldton.

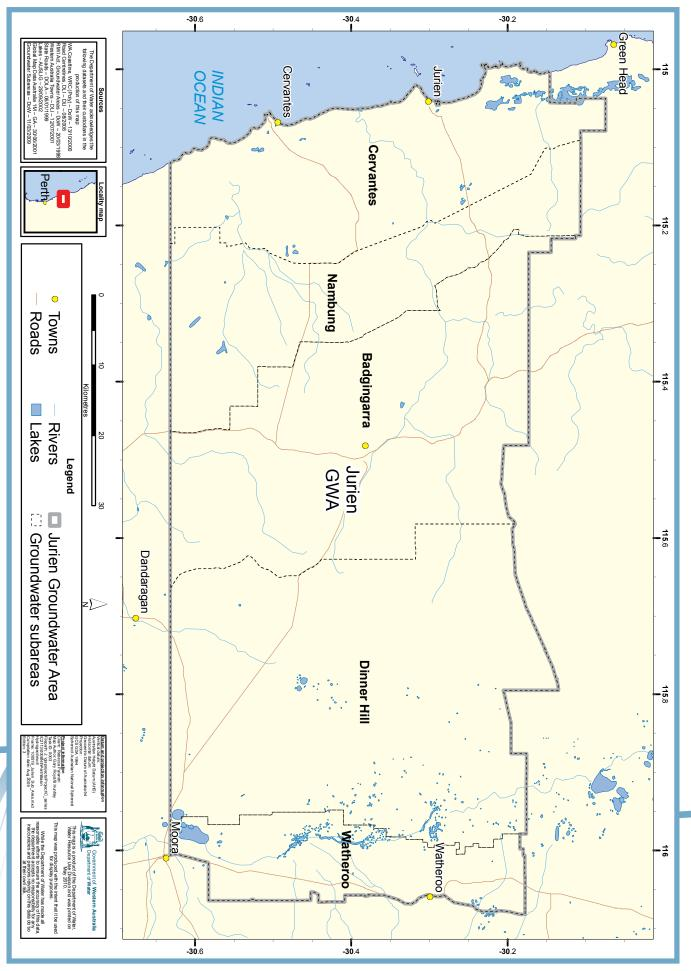


Figure 1 The plan area (Jurien groundwater area) and subareas Jurien groundwater allocation plan

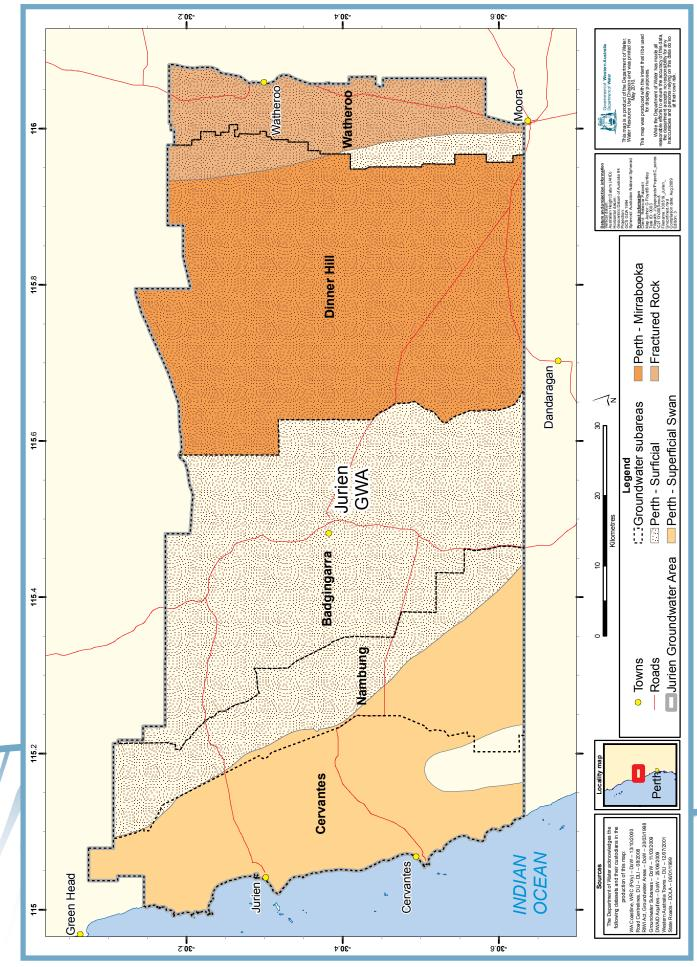


Figure 2 Unconfined aquifer boundaries in the Jurien groundwater area Jurien groundwater allocation plan

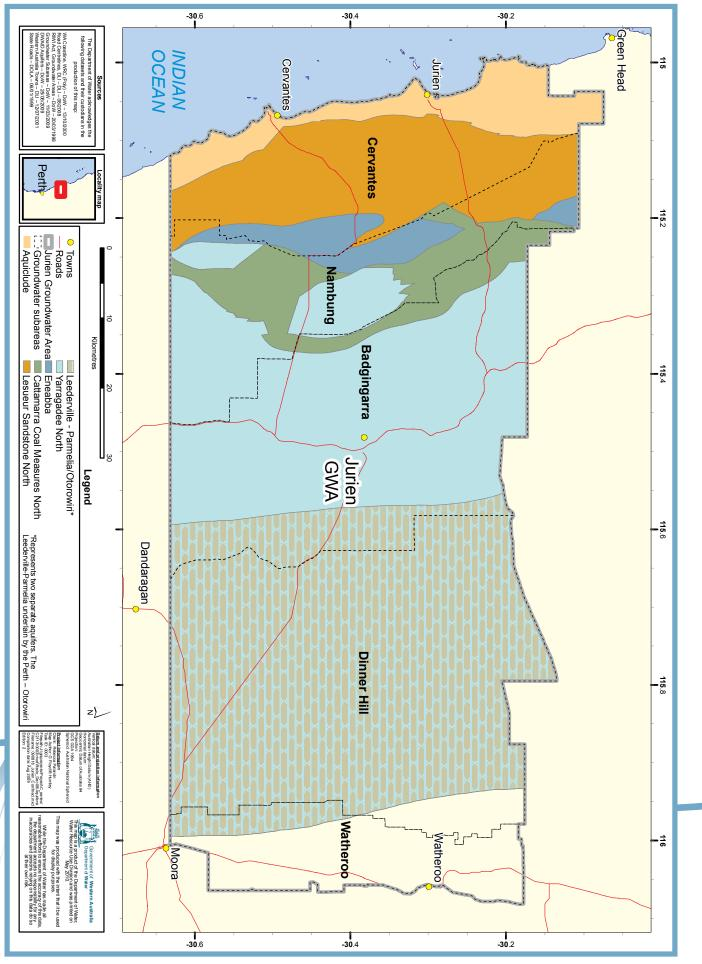


Figure 3 Confined aquifer boundaries in the Jurien groundwater area Jurien groundwater allocation plan Jurien groundwater allocation plan

Introduction

# 1.5 When and for how long will this plan apply?

The Jurien groundwater allocation plan will come into effect from the day that the Minister for Water endorses this plan.

This plan is scheduled to be reviewed after 2017. The plan will be reviewed earlier if the plan evaluation process recommends a review.

# 1.6 Updating legislation and this plan

The government of Western Australia is currently reviewing and updating its legislation for the state's water resources.

The approach and structure of this plan is consistent with the requirements of the *Rights in Water and Irrigation Act 1914* and, as far as possible, with the intent and purpose of the new legislation.

Once new legislation is enacted a future update of this plan will incorporate the appropriate changes and mechanisms for allocating water.

# Chaptertwo

What we want this plan to achieve and how we will measure it

In the Jurien groundwater area the department aims to achieve sustainable allocation of groundwater to support local economic development, where it does not affect groundwater-dependent ecosystems or water supply to existing water users.

### 2.1 Objectives

The water resource objectives of this plan are:

- a To maintain adequate groundwater levels to sustain the renewable capacity of the water resource.
- b To manage the needs of the groundwater-dependent ecosystems by maintaining adequate groundwater levels in unconfined and semi-confined aquifers.
- c To manage water quality (salinity) of both fresh and saline groundwater resources for fit-forpurpose use.

The water management objective of this plan is:

d To increase the efficiency of use of groundwater.

# 2.2 How will the plan achieve its objectives?

To meet the objectives of this plan we will:

- apply the department's approach for allocating (Section 4.1) and licensing water (Section 4.2)
- licence water according to the licensing policies in Section 4.3
- carry out the actions in Section 6.1.

# Chapterthree

Allocation limits

An allocation limit is the total volume of water that the department sets aside to be used annually from a resource. This includes licensed and unlicensed use. The department allocates water up to the allocation limits for each of the groundwater resources.

The methodology we used to review and update the allocation limits is documented in Allocation limit review for the Arrowsmith and Jurien groundwater areas (DoW 2009b).

While the plan sets the total amount of water available for use annually from each groundwater resource, the actual volume of water available for licensing varies as licensed entitlements are issued or amended. Water availability is therefore subject to change, so licence applicants are encouraged to contact the department's Mid-West Gascoyne region office in Geraldton for current information.

The allocation limits and status of water availability (as at April 2010) are presented in Table 1. We have not set allocation limits for the fractured rock aquifers, as they are assessed on an impact management basis, as described in the licensing policies of this plan.

We may revise allocation limits in the future if important new information becomes available.

Drilling investigations and monitoring (water levels and quality trends) may provide more information on how the resource performs and changes over time, and this may require the limits to be reviewed. Any changes to allocation limits will be reported in the annual evaluation statement.

## 3.1 Components of the allocation limit

The allocation limit consists of three components:

- licensable components (including general licensing and licensed public water supply)
- unlicensable components (including water for exempt unlicensed use)
- reserves (including future public water supply reserves).

The allocation limit, its components, and the status of water availability for licensing for each resource in the Jurien groundwater area is shown in (Table 1).

#### Allocation limits

The water set aside for general licensing in the Jurien groundwater area is the allocation limit minus the water set aside for unlicensed use and reserves. The status of water availability for licensing shows whether there is water available from the general licensing component (Table 1). Water availability and licensed use information is provided on a subarea basis, and in some cases specific licensing policies apply (see Section 4 and DoW 2009c).

It is important to note that although an allocation limit has been assigned to a groundwater resource this does not automatically mean that volume of water can be abstracted from a single point. For example, if there is a total of 5 GL/yr of water available from the aquifer, abstraction of this volume may only be possible if distributed over a number of sites. Jurien

groundwater allocation plan

## Table 1

Groundwater allocation limits and water available for licensing

Resource		Allocation limit <sup>1</sup> kL/yr	I I I I I I I I I I I I I I I I I I I		Licensable component	Status of water availability for licensing <sup>2</sup>	
Subarea	Aquifer		Public water supply reserve kL/yr	Exempt unlicensed kL/yr	General licensing kL/yr	incenting	
Badgingarra	Cattamarra	400 000	0	0	400 000	water available	
	Leederville- Parmelia	300 000	0	0	300 000	water available	
	Otorowiri	(100 000)	0	0	(100 000)	unknown	
	Yarragadee	27 500 000	0	940 000	26 560 000	water available	
Cervantes	Cattamarra	(100 000)	0	0	(100 000)	unknown	
	Eneabba	600 000	0	0	600 000	water available	
	Lesueur	3 000 000	2 450 000	550 000	0	no water available – fully allocated	
	Superficial	30 000 000	3 000 000	280 000	26 720 000	water available	
Dinner Hill	Leederville- Parmelia	12 600 000	1 500 000	0	11 100 000	limited water available	
	Mirrabooka	(500 000)	0	0	(500 000)	unknown	
	Otorowiri	(100 000)	0	0	(100 000)	unknown	
	Surficial	(1 000 000)	0	530 000	(470 000)	unknown	
Nambung	Cattamarra	1 600 000	0	0	1 600 000	water available	
	Eneabba	300 000	0	0	300 000	water available	
	Lesueur	2 700 000	0	0	2 700 000	water available	
	Superficial	4 000 000	0	370 000	3 630 000	limited water available	
	Yarragadee	8 800 000	0	0	8 800 000	water available	
Watheroo	Leederville- Parmelia	100 000	0	90 000	10 000	limited water available	
	Surficial	(300 000)	35 000	0	(265 000)	unknown	
	Fractured rock	(600 000)	0	270 000	(330 000)	unknown	
Total		94 600 000	6 985 000	3 030 000	84 585 000		

1 Allocation limits show in brackets are an estimate only. Applications to obtain water from these aquifers will require a comprehensive hydrogeological investigation before the water can be allocated. Contact the Mid West Gascoyne Regional office in Geraldton for more information.

2 The resource status for licensing is the amount of water available for licensing as of April 2010. Water available = ≤ 70% allocated, no water available = ≥ 100% allocated, limited = ≥ 70% allocated, unknown = applies to resources with an estimated volume of water available for licensing as the current capacity of the resource is unknown.

# Chapterfour

Allocation and licensing policies

Water licences are the regulatory instrument the department uses under the *Rights in Water and Irrigation Act 1914* to manage individual take and use. Allocation plans contain positions to address water allocation and licensing issues in the plan area and direct the assessment and conditions of licences.

The department uses relevant policies to assess licence applications and direct water take and use where water users legally require a licence.

# 4.1 Approach to allocating water

The objectives set out in Section 2.1, provide the structure for the department's approach to allocating water in the Jurien groundwater area. They are designed to maintain the sustainability of the groundwater resources while maximising water use.

The department uses the licensing process to share the available water, up to the allocation limits set in Section 3.1.

The department applies the first-in first-served approach to assessing applications for a water licence. Where a resource approaches the allocation limit, (generally where less than 30% of the licensable component remains to be allocated for licensing) the department may consider alternative mechanisms to the first-in first-served approach. The alternative mechanisms to the first-in first-served approach will be applied at the department's discretion, using one of the following approaches:

- merit select
- sale, auction or tender process
- other methods as determined by the department.

We will provide justification for our choice of a particular mechanism in our correspondence with existing and prospective licensees and where any additional work is required to apply for a licence.

We will announce (by advertising or listing on the department's website) the process to be used and the volume of water to be allocated. The announcement will:

- provide directions to interested parties on how to apply for the water
- specify the timeframe in which an application should be submitted
- specify the redistribution mechanism that will be used.

## Recouping unused groundwater entitlements

In the Jurien groundwater area the department recoups unused portions of licensed entitlements in accordance with Statewide policy no. 11 – Management of unused licensed water entitlements (WRC 2003b).

The department returns the recouped volume of water to the general licensing pool to be redistributed through the licensing process, except for resources that are over-allocated or where trading has commenced.

In areas that are over-allocated the department will not re-allocate the recouped water until the resource returns to below full allocation.

In areas where trading has begun, the recouped volume of water may be reallocated using one of the alternative mechanisms listed above.

### 4.2 Groundwater licensing

#### 4.2.1 Legislative requirements

Water users in the Jurien groundwater area may require a water licence to lawfully take groundwater from a well under section 5C of the *Rights in Water and Irrigation Act 1914*. The granting of a water licence is at the department's discretion. We always consider the sections of Clause 7 (2) of Schedule 1 of the *Rights in Water and Irrigation Act*, *1914* in exercising this discretion.

Clause 15 of Schedule 1 of the *Rights in Water and Irrigation Act 1914* enables the department to include terms, conditions and restrictions to licences. Conditions may refer to attachments or other documents that the licence must abide by. Clause 24 (1) of Schedule 1 in the *Rights in Water and Irrigation Act 1914* specifies the department's requirements for altering any licence condition and Clause 26 covers the rights of licensees. Any decision made on a licence application can be appealed through the State Administrative Tribunal (SAT).

The department has developed the policies in Section 4.3 to provide further detail and direction associated with licence conditions.

#### Exemptions

Private domestic water supply from the watertable (unconfined) aquifer is managed through the Rights in Water and Irrigation Act Exemption and Repeal (Section 26C) Order 2007, and *Strategic policy no. 2.03 – Managing unlicensed groundwater use* (DoW 2009f). The taking of groundwater from the watertable aquifer in the Jurien groundwater area is not licensed where it is used for:

- fire fighting purposes
- watering of stock, other than those raised under intensive conditions
- domestic garden and lawn irrigation (not exceeding 0.2 ha).

The Rights in Water and Irrigation Exemption (Dewatering) (Section 26C) Order 2005 applies in the Jurien groundwater area. This order exempts small short-term dewatering projects.

## 4.2.2 Approach to licensing groundwater

A water licence provides a legal and secure access to water. The department uses water licences to manage water take and use at an individual scale to:

- protect other users
- protect water dependent ecosystems
- support economic growth.

The department undertakes the licensing process in accordance with the requirements of:

- the Rights in Water and Irrigation Act 1914
- the strategic and operational policies that apply statewide
- local policies that apply to the plan area.

#### Auditing licensed use

The department carries out regular licence compliance audits to ensure that water abstraction and use is in accordance with licences and their conditions. During auditing, the department reviews monitoring data and metering data and assesses whether there are any local impacts, to ensure that the licence conditions are appropriate for that particular abstraction.

#### Fit-for-purpose use of groundwater

Jurien

groundwater allocation plan

Industries that can use lower-quality groundwater should be matched with appropriate lower-quality sources, providing that the impacts of use are in accordance with this plan. In areas of limited groundwater availability, alterations to proposals may be required to allow the use of lower-quality water such as high nutrient, saline, recycled water or dewater.

#### Public water supply reserves

The department has reserved water for public water supply (see Table 1). The highest priority for use of this water is to meet the future regional drinking water supply needs in Mid West towns.

All information submitted by a licensed water service provider as part of a source development plan is used by the department to assess and adjust, where appropriate, the reserve volume for public water supply.

The department will only temporarily allocate reserved water for another purpose if there is no evidence that the reserve is needed for public water supply in a ten-year time frame.

## Moving water between management areas

The department generally supports the movement of groundwater (piping or transport of water) between management areas (groundwater area, subarea or plan area) when there is a deficit of water supply in an area that requires water to meet state development commitments. Applications to move water outside of a management area will be assessed using the normal licensing process and must be consistent with the objectives and policies in this plan.

## Trading (water entitlement transactions)

Where a groundwater resource becomes fully allocated, new applications for water will only be considered if the water is made available through water entitlement transactions (trading, transfer or leasing) from existing licensees in accordance with Operational policy no. 5.13 – Water entitlement transactions for Western Australia (DoW 2010d).

## 4.3 Licensing policies

## 4.3.1 Policies that apply statewide

The department's statewide strategic and operational policies apply to the Jurien groundwater area. Table 2 outlines the main strategic and operational policies that apply to the Jurien groundwater area. They are listed by published date.

## An updated list can be found on our website:

<www.water.wa.gov.au> Doing business
with us > Water licensing>.

## Table 2

Main strategic and operational policies that apply to the Jurien groundwater area

Jurien

groundwater allocation plan

Policy	Points to note
Statewide policy no. 11 - Management of unused licensed water entitlements (WRC 2003)	To maximise development opportunities, the department may recoup portions of licensed entitlements that are consistently unused.
Strategic policy no. 5.03 – Metering the taking of water (DoW 2009e) Guidelines for water meter installation (DoW 2009d) Rights in Water and Irrigation (Approved Meters) Order 2009	Outlines the department's position on metering the taking of water in Western Australia. The policy also documents the updated metering thresholds that trigger the implementation of metering for individual licensees.
Operational policy no. 5.12 – Hydrogeological reporting associated with a groundwater well licence (DoW 2009g)	<ul> <li>Describes:</li> <li>hydrogeological information the department may request from the licence applicant to complete the assessment of the licence application</li> <li>when and where monitoring bores may be required</li> <li>the structure of monitoring reports that the licensee may be required to regularly submit to the department.</li> <li>This policy applies to all applicants requesting water from a fractured rock resource and for dewatering purposes.</li> </ul>
Operational policy no. 5.11 – Timely submission of required further information (DoW 2009h)	Describes how the department manages the time lines that a licensee has for submitting any additional requested information as part of their licence application.
Operational policy no. 1.2 – Policy on water conservation and efficiency plans: achieving water use efficiency gains through water licensing (DoW 2009i)	Under this policy the department may require water use efficiency plans to be implemented by licensees.
Operational policy no. 5.13 – Water entitlement transactions for Western Australia, (DoW 2010d)	This policy contains the department's rules for a trade, transfer or lease of all, or part of, a licence's water entitlement.
Operational policy no. 5.08 - Use of operating strategies in the water licensing process (DoW 2010e)	<ul> <li>Describes:</li> <li>which water licence applicants are likely to require operating strategies</li> <li>how operating strategies form part of the conditions of a water licence</li> <li>how licence applicants should develop an operating strategy</li> <li>the licensee's responsibilities in complying with an operating strategy.</li> </ul>
Guidelines for assessing the potential impacts on groundwater-dependent ecosystems when applying for a groundwater licence (DoW 2010b)	These guidelines are used in conjunction with <i>Operational policy no. 5.12</i> to determine a licensee's requirements where the application is likely to affect a groundwater-dependent ecosystem.

Allocation and licensing policies

### 4.3.2 Local licensing policies for the Jurien groundwater area

The local licensing policies that apply to the Jurien groundwater area are set out in Table 3. Local policies complement the department's statewide strategic or operational policies. The local policies take precedence over statewide policies if there is an inconsistency between them.

### Table 3

Jurien

groundwater allocation plan

### Licensing policies that apply to the plan area

Group		Policy
1	Groundwater licen	sing and water use
1.1	Stock and domestic use	<ul> <li>1.1.1 Applications for domestic bores (in-house and garden use) from a confined aquifer will be refused where there is an alternative water supply, unless there are extenuating circumstances. Alternative water supply options include: <ul> <li>the unconfined aquifer</li> <li>scheme water</li> <li>private rainwater tanks.</li> </ul> </li> </ul>
		1.1.2 Aquaculture is considered as stock raised under intensive conditions in the Jurien groundwater area and hence it is not exempt from licensing.
1.2	2 26D licence conditions on bore construction	<ul> <li>1.2.1 Applications for bores to be drilled into the Cattamarra, Eneabba, Lesueur, Leederville-Parmelia or Yarragadee aquifers deeper than 50 m below ground level or for a volume &gt; 500 000 kL/yr require submission of: <ul> <li>a detailed description of the lithology</li> <li>survey level of bore</li> <li>geophysical logs</li> </ul> </li> <li>Additionally palynology analysis may also be required for these aquifers where they are in a recharge area.</li> </ul>
		1.2.2 The department may request the applicant to relocate the proposed site for drilling a new bore to manage the spatial distribution of the draw from an aquifer.
1.3	3 Operating strategies	<ul> <li>1.3.1 In addition to the requirements of Operational policy no. 5.08 - Use of operating strategies in the water licensing process (DoW 2010e) all new groundwater licences require an operating strategy where they are: <ul> <li>requesting groundwater as part of a state agreement</li> <li>requesting to access a public water supply source (see Section 4.2.2 and policy 3.1)</li> <li>applying to move water (see policy 1.4)</li> <li>abstracting groundwater as part of a licensable dewatering activity that is likely to affect an existing user or the environment.</li> </ul> </li> </ul>
		1.3.2 Contingency options for back-up water supplies, emergency situations or drought proofing related to a licence application should be included in the operating strategy.

Allocation and licensing policies

# **Table 3** ContinuedLicensing policies that apply to the plan area

4

Group	Policy
1.4 Moving water between management areas	<ul> <li>1.4.1 Moving water between management areas is only acceptable where:</li> <li>there is no local water supply that is suitable for meeting the demand in the delivery area</li> <li>all reasonable measures for reducing water demand in the delivery area have been undertaken by the applicant</li> <li>any water quality and level issues associated with the movement, use or disposal of the water in the delivery and source area are addressed</li> <li>the environment, existing users and the local community of the source area will not be unacceptably affected.</li> </ul>
	<ul> <li>1.4.2 Depending upon the scale and scope of an application to move water out of a management area the licence applicant may be required to: <ul> <li>advertise their intention to move water between areas in both state and local newspapers</li> <li>consult the communities from the source area who are likely to be affected (see policy 1.5)</li> <li>submit a project description (see policy 1.6)</li> <li>submit an hydrogeological report, which should include: <ul> <li>evidence that there is insufficient water available in the area the water is to be moved to</li> <li>proof that the proposed volume of water can be sustainably abstracted from the water source</li> </ul> </li> <li>submit an operating strategy, which should include: <ul> <li>how any environmental impacts identified will be managed (at both the source and delivery area)</li> <li>contingency options for back-up supplies if the supply at the source is altered</li> <li>exit strategies if the supply is no longer needed.</li> </ul> </li> </ul></li></ul>
1.5 Public consultation associated with a groundwater licence	<ul> <li>1.5.1 A public consultation process may be required if an application is submitted for a licence that: <ul> <li>requires &gt; 1 000 000 kL/yr</li> <li>and/or</li> <li>involves the movement of water out of a management area or over a distance of more than 100 km (see policy 1.4).</li> </ul> </li> <li>Applicants required to undertake community consultation as part of another agency's approvals process may be granted an exemption, where the consultation has included water as part of the development proposal.</li> </ul> 1.5.2 Applicants required to undertake a public consultation process should submit the following documentation to the department: <ul> <li>a public consultation plan (prior to commencing consultation)</li> <li>a public consultation report (following completion of the consultation) identifying:</li> <li>all issues raised during the consultation process</li> <li>documentation of the public meetings held and submissions received</li> <li>a summary of any social or cultural research undertaken</li> <li>a summary of the potential effect on the community (e.g. on recreational areas, water use, lifestyle)</li> <li>a summary of outcomes from any economic analysis or feasibility study undertaken.</li> </ul>

# **Table 3** ContinuedLicensing policies that apply to the plan area

Grou	цр	Policy		
1.6	Project descriptions associated with a water licence	<ul> <li>1.6.1 A project description may be required for groundwater licence applications requesting:</li> <li>&gt;1 000 000 kL/yr and/or</li> <li>any volume of water to be moved out of a management area (see policy 1.4). Applicants may be granted an exemption to providing this information if they already hold a valid groundwater licence or the requested volume of water is associated with an existing development.</li> </ul>		
		1.6.2 Depending upon the scale and scope of the application and the information contained in the project description an applicant may be required to carry out community consultation as per policy 1.5.		
2	Environmental pol	icies		
2.1	Water level criteria	In areas where the department has defined water level criteria or trigger levels for a specific site, the department may:		
		restrict abstraction (e.g. timing, rate of abstraction)		
		<ul> <li>require production bores to be located away from these sites</li> <li>require the development of operating strategies with monitoring programs.</li> </ul>		
2.2	River baseflow systems	Where a new licence application is submitted that has the potential to decrease the groundwater contribution to the river baseflow during low flow periods (generally summer months) the department may:		
		<ul> <li>request the undertaking of hydrogeological studies</li> </ul>		
		<ul> <li>require relocation of the proposed draw point away from the river</li> <li>restrict the volume of water drawn during a particular time period.</li> </ul>		
interface restricted to minimise the risk of moving the saltwater inter		Groundwater abstraction from the Superficial aquifer adjacent to the coast may be restricted to minimise the risk of moving the saltwater interface. The department may require licensees to construct and monitor bores if their abstraction is likely to result in the interface moving inland.		
3	3 Public water supply			
3.1	Accessing the public water	3.1.1 Water from the public water supply reserve will only be allocated for a maximum of ten years and cannot be traded. The licence will be non-renewable.		
	supply reserve for other purposes	3.1.2 A maximum of 75 % of the volume of a public reserve can be temporarily allocated at any one time for each resource.		

Allocation and licensing policies

## 4.3.3 Additional information for groundwater users

#### Alternative water supplies

In groundwater areas where all the available resources have been allocated, applicants should consider the use of alternative supplies such as recycled wastewater, drainage and stormwater re-use, desalination or managed aquifer recharge to meet their water requirements. The department may be contacted to discuss any allocation or licensing issues where alternative sources are part of a licence application.

## Public consultation associated with a groundwater licence

Licensees requesting guidance for developing and completing public consultation associated with a licence application can contact the department's Mid West Gascoyne regional office in Geraldton.

All consultation processes associated with a groundwater licence should be conducted in the presence of a representative from the department.

Information from public consultations is used to assess the application and produce a statement of response to any submissions received from the public. The statement of response will be sent to the licence applicant and those who made submissions, upon completion of the assessment process.

As part of our licensing process the department will only refer licence applications to other government agencies for advice on technical information outside the department's area of expertise.

## Project descriptions associated with a groundwater licence

Licensees requesting guidance for developing and completing a project description document associated with a licence application can contact the department's Mid West Gascoyne regional office in Geraldton for more information.

A project description document may include:

- a project description, including a detailed description of the wateruse activity
- a development timetable if the project is to be developed over several years
- a statement of how water use will be managed including any:
  - water efficiency mechanisms
  - efficiency targets
  - summary of water balance options for water recycling and reuse
- a summary of any site investigations or studies done to date, including:
  - hydrogeological reports
  - feasibility study or economic analysis
  - environmental studies
  - community consultation.

The aim of this information is to ensure that the water requested is in the interests of the whole community and will be used efficiently.

Allocation and licensing policies

4

Information submitted should not contain confidential or commercially sensitive information, since all material submitted to the department can be requested through the freedom of information process.

#### Dewatering

Water users undertaking dewatering should consult the following documents to ensure the risks of these activities are minimised:

- Better managing the urban water cycle – the urban drainage initiative (DoW 2007)
- Better urban water management (WAPC 2008)
- Mining and mineral processing, Water quality protection guidelines numbers 1–11 (WRC 2000)
- Dewatering of soils at construction sites, Water quality protection note no. 13 (DoW 2010c).

#### Domestic bore use

The unconfined (watertable) aquifers in the Jurien groundwater area have patches of poor water quality and are usually low yielding. If a domestic bore is required please contact the department to check if this aquifer is suitable, or for alternative options. The department does not recommend drinking bore water in the Jurien groundwater area. If groundwater is used for private drinking-water supplies, it is advisable to filter, treat and test the water according to public health advice from the Department of Health. Also see the department's water quality protection notes, *Australian drinking water guidelines 2004* (Australian Government 2004) and the *Australian fresh and marine water quality* guidelines (ANZECC & ARMCANZ 2000) for more information.

# Chapterfive

Monitoring program

### 5.1 **Program description**

The department uses the monitoring bores in the state reference network in the Jurien groundwater area to assess the performance of the various aquifers and to check that groundwater abstraction is sustainable.

The current monitoring bore network in the Jurien groundwater area consists of 80 bores, in each of the major aquifers (Table 4 and Figure 4). The monitoring bores have been used to record changes in water level since the mid 1970s.

Water quality sampling at a regional scale has not been conducted since the monitoring bores were constructed.

### 5.2 Current program

Water level measurements from monitoring bores are the main source of information about the hydraulic stresses acting on aquifers and how they affect groundwater recharge, storage and discharge. This is particularly important in the Jurien groundwater area given the high likelihood of increased abstraction.

As part of the current monitoring program, the department measures water levels twice a year – once at the end of summer and once at the end of winter. We use the information collected through the groundwater monitoring network to assess the groundwater resources, including water level and quality trends (Table 5).

### Table 4

### Department of Water monitoring bores in the Jurien groundwater area

Monitoring bore series <sup>1</sup>	Aquifer						Total	
	Superficial	Leederville – Parmelia	Parmelia	Yarragadee	Cattamarra	Eneabba	Lesueur	
Agaton (A)	0	0	19	0	0	0	0	19
Cataby shallow (CS)	4	0	0	5	0	0	3	12
Leeman shallow (LS)	3	0	0	3	3	2	10	21
Moora line (ML)	0	7	2	1	0	0	0	10
Watheroo line (WL)	1	0	2	9	3	0	3	18
Total	8	7	23	18	6	2	16	80

1 Monitoring bore series short name, listed in brackets, refers to the naming of the bores in Figure 4.

This assessment helps us to:

groundwater allocation plan

Jurien

- review licence conditions
- review regional and local impacts on the groundwater resource
- assess performance against the plan's objectives to evaluate the plan (Section 6.2).

The department may request that licensees install private monitoring bores where abstraction has the potential to affect groundwater-dependent ecosystems and other users at a local scale.

# 5.3 Review of the monitoring program

The department will review the current monitoring program as part of implementing this plan. The review will assess whether the monitoring program supports the needs of this plan to:

- meet the objectives of this plan (Section 2.1)
- measure performance indicators (Section 6.2)
- evaluate whether our approach is appropriate for managing the groundwater resources.

The review of the monitoring program will take place after the investigations into groundwater-dependent ecosystems and social and cultural water requirements in 2011 have been completed (see Table 5). The review will:

- assess whether the frequency of water level measurements in all aquifers is adequate
- assess whether the frequency of water quality measurements are adequate to monitor the saltwater interface along the coast, particularly near Jurien
- identify areas where new bores may be required to monitor critical features such as the saltwater interface and groundwater-dependent ecosystems
- recommend any changes, including priorities for measurement for this plan.

The revised monitoring program will:

- determine criteria sites for monitoring groundwaterdependent ecosystems
- set the critical levels for the criteria sites.
- specify what groundwater quality measurements are required and where. This includes identifying which analytes to be monitored.

During the review of the monitoring program any monitoring associated with implementing the plan will be included in the changes. This program will be updated as required in accordance with any relevant changes in the plan.

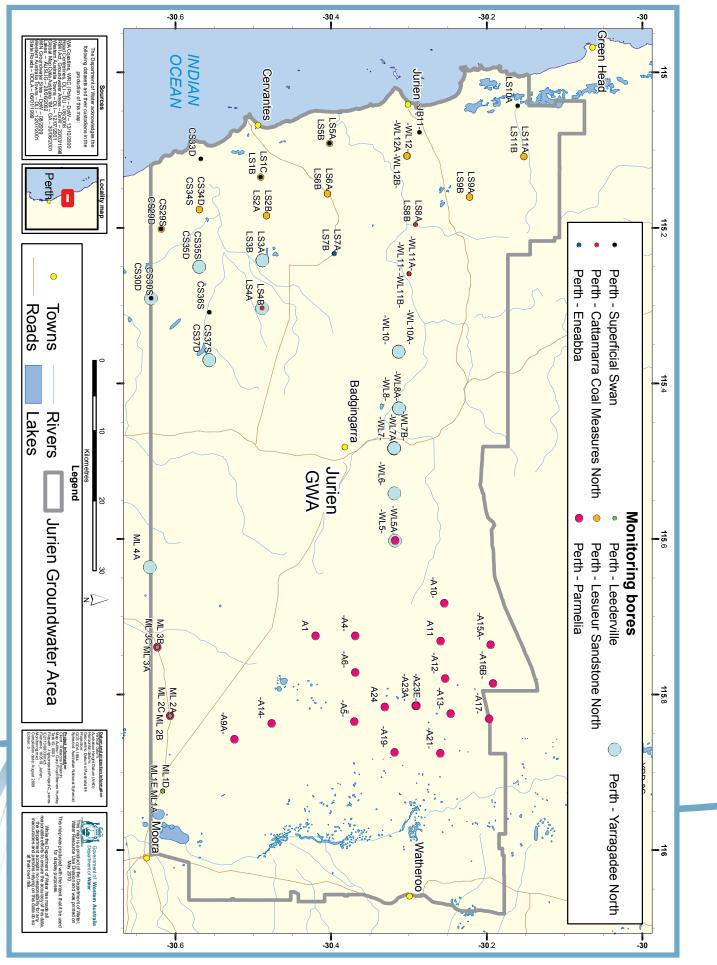


Figure 4 The department's monitoring bores in the Jurien groundwater area Jurien groundwater allocation plan

# Chaptersix

Implementing and evaluating the plan

This section describes how the department will implement, evaluate and review the *Jurien groundwater allocation plan.* 

### 6.1 Implementing the plan

We have committed to a list of actions that will enable us to implement this plan (Table 5) and improve planning in the future (Table 6). We have developed these actions by:

- identifying the gaps in our current knowledge and information
- reviewing current management arrangements
- assessing what information we need for future planning.

6

Implementing and evaluating the plan

## Table 5

#### Actions for implementing this plan

Act	ion	Responsibility <sup>1</sup>	Timeline
Res	ource assessment		
1	Assess the condition and performance of the groundwater resources.	Water Resource Assessment	Annually
Мо	nitoring		
2	Review, and amend where appropriate, the current groundwater monitoring program.	Water Resource Assessment and Mid West Gascoyne region	2011
3	Develop appropriate threshold levels for groundwater levels at groundwater- dependent criteria sites .	Water Allocation Planning	2011
Lic	ensing		
4	Review the reserved allocations for public water supply.	Water Allocation Planning and Mid West Gascoyne region	Every five years from release of the plan or when > 50% of the current reserve is licensed to a water service provider
Co	mmunication and evaluation statement		
5	Release an annual evaluation statement on the plan and its implementation.	Mid West Gascoyne region and Water Allocation Planning	Annually

1 Departmental branch responsible for the action.

### Table 6

#### Actions for future planning

Act	ion	Responsibility <sup>1</sup>	Timeline
Res	ource assessment		
6	Review and update the hydrogeological knowledge of the Northern Perth Basin following completion of current groundwater investigations and modelling.	Water Resource Assessment	2012
7	Investigate representative groundwater-dependent ecosystems and their water requirements for the review of this plan.	Water Allocation Planning	2012
8	Investigate social and cultural values of groundwater- dependent ecosystems for the review of this plan.	Water Allocation Planning	2011

1 Departmental branch responsible for the action.

Implementing and evaluating the plan

## 6

### 6.2 Evaluating and reviewing the plan

Table 7 summarises the performance indicators that we will use to measure the performance of this plan against its objectives.

#### Table 7

Performance indicators to measure the plan's performance

Performance indicator	Objectives	How will we assess it?
Maintain groundwater levels in high use (>70% allocated) areas	a and b	<ul> <li>Review spatial distribution of production bores and groundwater level data to determine if local or regional abstraction is causing any impacts</li> <li>Review licensees' annual monitoring reports</li> <li>Minimum groundwater levels in monitoring bores in unconfined or connected aquifers (provide baseflow to surface water features and/or support groundwater-dependent ecosystems) do not continuously decline by more than 0.1 m/yr over three years</li> </ul>
Minimise movement of saltwater interface	С	<ul> <li>Review groundwater salinity data collected from licensee and department monitoring bores along the coast in the Superficial aquifer to determine if local or regional abstraction is causing any impacts</li> <li>Review licensees' annual monitoring reports</li> </ul>
Groundwater is allocated to within the allocation limits	a, b and d	<ul> <li>Compare changes in the amount of water licensed for different use categories across each resource over time</li> <li>Compare the volume of water licensed against the allocation limit (general licensing component) for each resource</li> <li>Compare the volume of water moved for use outside of a management area with the total volume of water licensed for use within the same management area</li> <li>Report on the volume of unused water entitlements recouped</li> </ul>
Volume of water abstracted is less than or equal to the volume of licensed water entitlements	a, b and d	<ul> <li>Compare licensees' metered use against the volume of water licensed</li> <li>Licensee metering reports show use is not more than 10% over the licensed entitlement</li> <li>Review licensees' annual reports to assess whether water efficiency targets are being met</li> </ul>

6

Implementing and evaluating the plan

The department will release an annual evaluation statement each year to identify whether the plan is achieving its objectives and meeting the performance indicators. To prepare the statement we will:

- assess the allocation status for each resource and compare it with previous years
- summarise the status of actions required by the plan in the evaluation period
- assess the status and trends of the groundwater resources
- assess performance against the plan objectives
- assess if there is a need to amend or replace the plan.

The annual evaluation statement will be publicly released and available on the department's website or by contacting the Mid West Gascoyne regional office in Geraldton.

# Appendices

Jurien groundwater allocation plan

#### Appendix A

Summary of the hydrogeology in the Jurien groundwater area

The Jurien groundwater area is located in the coastal mid-west of Western Australia and contains significant groundwater resources that are stored in a thick succession of sedimentary aquifers. It is part of the Northern Perth Basin which extends from Geraldton (in the north) to Gingin (in the south). The Darling Fault between Gingin and Mullewa marks the eastern boundaries of the basin.

Most knowledge of the hydrogeology in the Jurien groundwater area has been acquired through regional groundwater investigations by the Geological Survey of Western Australia between 1967 (Agaton and Watheroo line series) and 1993 (Leeman shallow series).

This hydrogeological summary of the Jurien groundwater area has been compiled from the reports on these investigations. These reports include regional groundwater investigations, geological reports and structural reports based on drilling and geophysical work. Many of the bores drilled as part of these investigations form the basis of the regional monitoring network (see Section 5).

The physiography and sub-crop geology of the Jurien groundwater area are presented in Figures A1, A2 and A3. The figures show where the physiographic units and geological formations are located. A conceptual geological crosssection (Figure A3) has been included to show the depth, location and layering of aquifer formations across the Jurien region from just north of Jurien across to just north of Watheroo.

Table A1 presents the groundwater salinity threshold categories used in Tables A2 and A3. Tables A2 and A3 contain a brief summary of the unconfined and confined aquifer systems respectively, that are present in the Jurien groundwater area.

#### Table A1

### Groundwater salinity threshold categories (DoW 2009g)

Salinity type	TDS range mg/L
Fresh	< 500
Marginal	501-1500
Brackish	1 501-5 000
Saline	5 001-50 000
Hypersaline	> 50 000

> **Appendix A** Summary of the hydrogeology in the Jurien groundwater area

## Table A2Summary of unconfined aquifer systems

Aquifer	Formation	Groundwater subarea and location	Estimated bore yields <sup>1</sup>	Groundwater quality <sup>2</sup>
Superficial	Safety Bay Sands (Quindalup Dunes)	Cervantes Green Head to south of Cervantes – Coastal Belt	Generally small supply < 100 kL/day	Generally fresh to marginal, salinity increases with depth.
	Tamala Limestone (Spearwood Dunes)	Cervantes Along the interface of the Quindalup dunes - Coastal Belt	Generally small to moderate < 250 kL/ day	Generally marginal to brackish, commonly > 1500 mg/L TDS
		Cervantes Along the coast between the Quindalup dune interface and eastern edge of the Coastal Belt	Small to moderate < 250 kL/day	Generally fresh to marginal, commonly < 1000 mg/L TDS. Groundwater quality in vicinity of Hill River is generally fresh.
	Bassendean Sands (Bassendean Dunes)	Cervantes and Nambung Between the Gingin Scarp and the Coastal Belt	Small to moderate	Near the confluence of the Bibby and Mount Jetty creeks the salinity increases to > 7000 mg/L TDS. Elsewhere in the area salinity is generally fresh to marginal, with salinity decreasing towards the scarp.
	Colluvium (Eneabba Plains)	Cervantes and Nambung Between the Gingin Scarp and Coastal Belt	Generally small supply <100 kL/day Largely unsaturated	Generally marginal
Surficial	surficial sediments	Nambung and Badgingarra From Gingin Scarp to the Dandaragan Scarp – Arrowsmith Region	Generally small supply < 100 kL/day	Marginal to brackish
		Badgingarra and Dinner Hill – Dandaragan Plateau	Generally small supply < 100 kL/day	Marginal to brackish
		Dinner Hill and Watheroo –Yarra Yarra Region	Generally small supply < 50 kL/day	Marginal to brackish
	Palaeochannels	Dinner Hill in the northern corner and Watheroo	Variable	Marginal to brackish

#### Appendix A

Summary of the hydrogeology in the Jurien groundwater area

### **Table A2** ContinuedSummary of unconfined aquifer systems

Aquifer	Formation	Groundwater subarea and location	Estimated bore yields <sup>1</sup>	Groundwater quality <sup>2</sup>
Yarragadee	Yarragadee outcrop	Badgingarra Area between the Warradarge and Eneabba faults – Arrowsmith Region	Large supplies > 1000 kL/day	Commonly fresh to marginal, locally brackish
Leederville- Parmelia	Parmelia outcrop	Dinner Hill – Dandaragan Plateau	Moderate supplies > 500 kL/day	Fresh to marginal
Fractured rock	Proterozoic rocks – Yilgarn	Dinner Hill in the northern corner and Watheroo east of the Darling Fault – Darling Plateau	Generally small < 50 kL/day	Marginal to saline

1 Bore yields represent an estimation of likely sustainable groundwater abstraction. Bore yields may vary due to local characteristics and groundwater recharge potential.

2 See Table A1 for salinity threshold categories.

#### Table A3

#### Summary of confined aquifer systems

Aquifer	Formation	Groundwater subarea and location	Estimated bore yields <sup>1</sup>	Groundwater quality <sup>2</sup>
Mirrabooka	Mirrabooka Member	Dinner Hill	Unknown	Unknown
Leederville- Parmelia	Leederville and Parmelia	Dinner Hill, Badgingarra and Watheroo	Moderate supplies > 500 kL/day.	Commonly fresh to marginal, saline along the Darling Fault
Otorowiri	Otorowiri	Dinner Hill and Badgingarra	unknown	unknown
Yarragadee	Yarragadee	Nambung and Badgingarra	Large supplies > 1000 kL/day.	Commonly fresh to marginal, locally brackish
Cattamarra	Cattamarra Coal Measures	Nambung	Moderate supplies > 500 kL/day.	Brackish to saline, increasing salinity with depth
Eneabba	Eneabba	Nambung	Moderate supplies 500–1000 kL/day.	Fresh-brackish
Lesueur	Lesueur Sandstone	Cervantes and Nambung	Large supplies up to 2000 kL/day.	Fresh-brackish in the underlying outcrop area

1 Bore yields represent an estimation of likely sustainable groundwater abstraction. Bore yields may vary due to local characteristics and groundwater recharge potential.

2 See Table A1 for salinity threshold categories.

#### **Appendix A** Summary of the hydrogeology in the

Jurien groundwater area

## A

#### Water level trends

Monitoring data from departmental and licensee bores is used to assess the change in water levels in an aquifer. The water level trends will vary according to the type of aquifer system, recharge rates and effects of local and regional abstraction.

Water levels in all aquifers across the groundwater area are generally stable, with several areas rising. The rise in water levels may be a result of increased recharge in cleared areas (rising watertables east of the groundwater area) or increased recharge in floodplain areas (through extreme rainfall events). A regional increase in water levels has been observed in the unconfined Leederville-Parmelia aquifer and where the Yarragadee aquifer outcrops east of the Brand Highway.

There are some areas showing localised declines in water levels, close to abstraction points. This can be observed in some bores in the Cervantes subarea in the Lesueur and Cattamarra aquifers. However, as the monitoring has been infrequent in these areas, detailed measurements over the next few years will be required to determine at what rate they are changing.

#### Groundwater recharge

Recharge to confined aquifer systems occurs via rainfall in areas where the formation outcrops, or is exposed near the surface, and in some cases through leakage from overlying and underlying aquifer systems. In general, recharge to the unconfined aquifers is from direct rainfall infiltration.

Rainfall recharge has been estimated by calculating a percentage of local mean annual rainfall (5%–10%) that falls over the land area where the soil types allow vertical seepage to occur. There has been no direct measurement of recharge rates in the Jurien aroundwater area, hence the current recharge rates are based on extrapolation from estimates elsewhere in the Northern Perth Basin and an understanding of hydrogeological principles. These rates are conservative, and will remain so until new information is available from ongoing and proposed hydrogeological studies of the Northern Perth Basin.

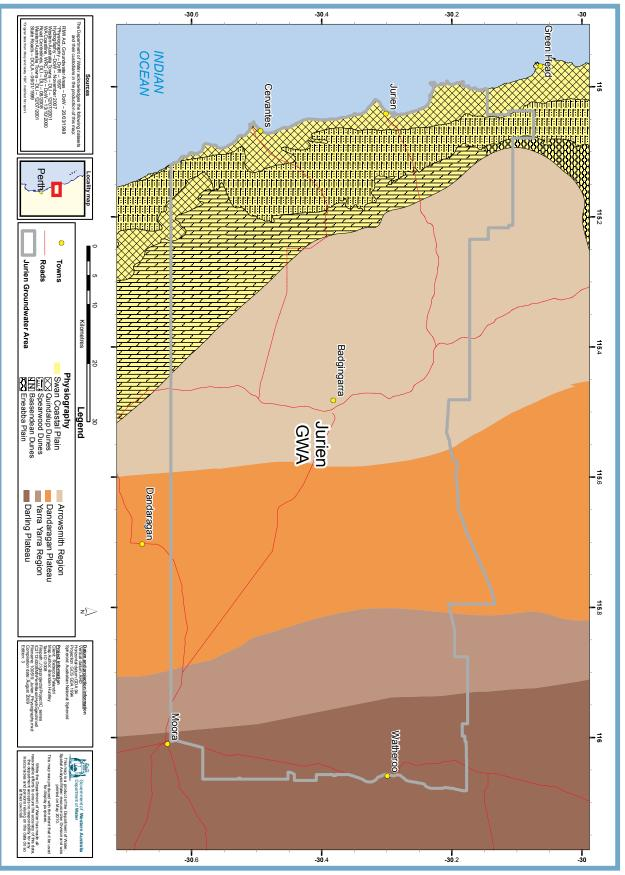
To achieve long-term sustainability of our water resources the department only uses the renewable component in calculating the amount of water that can be sustainably abstracted from any given resource. This ensures that the rate of usage will not be continuously greater than the rate of recharge.

#### Future investigations

The department has initiated a compilation of all hydrogeological and relevant geological work across the Northern Perth Basin, which will be published as the Northern Perth Bulletin in 2011. This work will form the basis for the development of a hydrogeological model that will assist in the understanding of groundwater interactions and the impact of abstraction in the Jurien groundwater area.

Appendix A

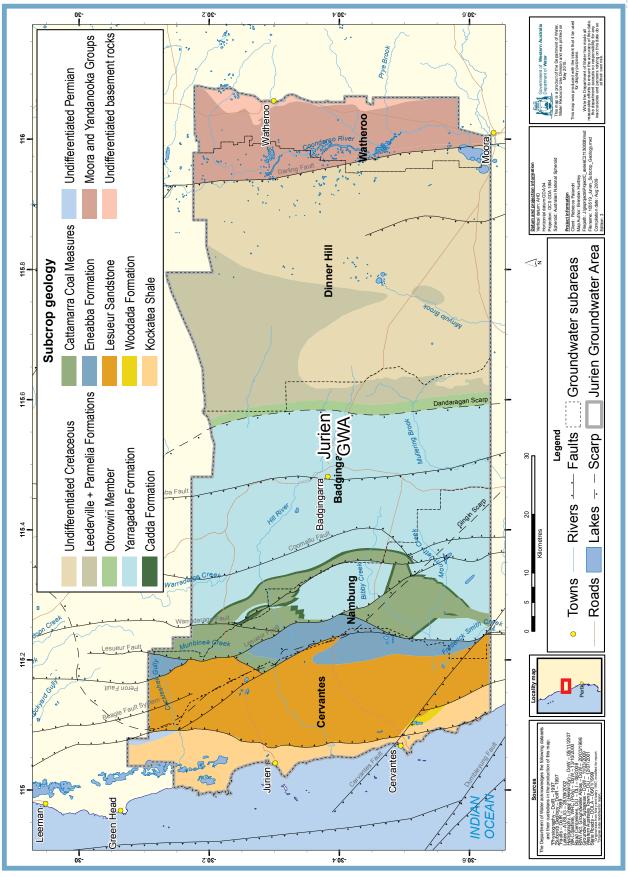




**Figure A1** Physiography of the Jurien groundwater area Jurien groundwater allocation plan

#### Appendix A

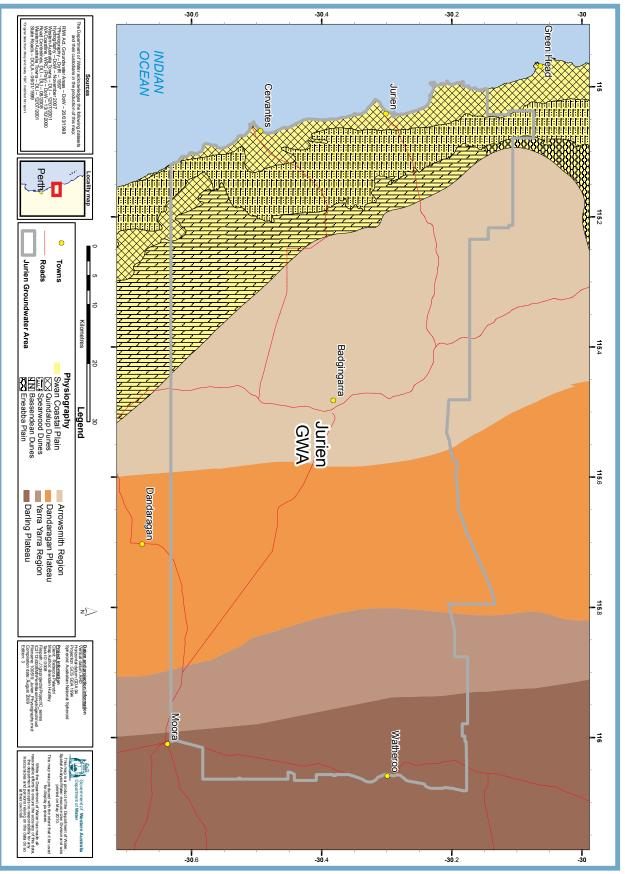
Summary of the hydrogeology in the Jurien groundwater area



**Figure A2** Subcrop geology of the Jurien groundwater area Jurien groundwater allocation plan

Appendix A





**Figure A3** Conceptual geological cross-section of the Jurien groundwater area Jurien groundwater allocation plan

Abstraction	The permanent or temporary withdrawal of water from any source of supply, so that it is no longer part of the resources of the locality.
AHD	Australian height datum – mean sea level at Fremantle + 0.026 m.
Allocation limit	Annual volume of water set aside for licensed and unlicensed use from a water resource.
Aquifer	A geological formation or group of formations capable of receiving, storing and transmitting water.
Artesian aquifer	A confined aquifer in which the hydraulic pressure will cause water to rise in a bore or spring above the land surface. If the pressure is insufficient to cause the well to flow at the surface, it is called a sub-artesian aquifer.
Artesian bore	A bore, including all associated works, from which water flows, or has flowed, naturally to the surface.
Baseflow	The component of streamflow supplied by groundwater discharge.
Bore	An opening in the ground, normally vertical hole drilled in soil or rock, made or used to obtain access to underground water. This is equivalent to the description of a 'well' in the <i>Rights In Water and Irrigation Act 1914</i> .
Confined aquifer	An aquifer lying between confining layers of low permeability strata (such as clay, coal or rock) so that the water in the aquifer cannot easily flow vertically.
Consumptive use	The use of water for private benefit consumptive purposes including irrigation, industry, urban and stock and domestic use.
Dewatering	Removing underground water to facilitate construction or other activity. It is often used as a safety measure in mining below the watertable or as a preliminary step to development in an area.
Discharge	The water that moves from the groundwater to the ground surface or above, such as a spring. This includes water that seeps to the ground surface, evaporation from soil, and water extracted from groundwater by plants (evapotranspiration) or engineering works (groundwater pumping).
Domestic bore	A bore used for providing the household and household garden watering requirements.
Drawdown	The lowering of a watertable resulting from the removal of water from an aquifer or reduction in hydraulic pressure.
Exempt use	Water use that is not required to be licensed under the <i>Rights in Water and Irrigation Act 1914.</i> This is sometimes referred to as stock and domestic use or a riparian right.
First-in first-served	A process by which groundwater entitlements are allocated consistent with the order in which licence applications are received by the Department of Water.
Groundwater	The water that occurs in pore spaces and fractures in rocks beneath the ground surface. Also see aquifer, confined and unconfined aquifer.
Groundwater area	An area proclaimed under the <i>Rights in Water and Irrigation Act 1914</i> for the purposes of licensing and managing water use.
Groundwater- dependent ecosystem	An ecosystem that is dependent on groundwater for its existence and health.
Hydrogeology	The hydrological and geological science concerned with the occurrence, distribution, quality and movement of groundwater, especially relating to the distribution of aquifers, groundwater flow and groundwater quality.
Licence	A formal authorisation which entitles the licence holder to 'take' water from a watercourse, wetland or underground source for a specified quantity and period of time.

Management area	A proclaimed groundwater area or subarea. See definitions for proclaimed area and subarea for more information.
Moving water	The department defines moving water between proclaimed groundwater area or subarea as the physical transport of water (piping) outside of the area the water was sourced from
Non-artesian well	A well, including all associated works, from which water does not flow, or has not flowed, naturally to the surface but has to be raised, or has been raised, by pumping or other artificial means.
Proclaimed area	An area proclaimed for licensing under the Rights in Water and Irrigation Act 1914.
Public water supply reserve	Reservation of a volume of water, from the allocation limit, to supply drinking water for human consumption.
Recharge	Water that infiltrates into the soil to replenish an aquifer.
Resource	In the Jurien groundwater area a resource is a given aquifer in a particular groundwater subarea.
Salinity	The measure of total soluble salt or mineral constituents in water. Water resources are classified based on salinity in terms of total dissolved solids (TDS) or total soluble salts (TSS) Measurements are usually in milligrams per litre (mg/L) or parts per thousand (ppt).
Subarea	A smaller area determined by the Department of Water in a proclaimed area used for water allocation planning and management purposes, the boundaries of which are primarily defined by the location of the water resource.
Surface water	Water flowing over or held in streams, rivers and wetlands on the surface of the land.
Throughflow	The flow of water in an aquifer.
Unconfined aquifer	Is the aquifer nearest the surface, having no overlying confining layer. The upper surface of the groundwater in the aquifer is called the watertable. An aquifer containing water with no upper non-porous material to limit its volume or to exert pressure.
Unconformity	A discontinuity in rock sequence indicating interruption of sedimentation, commonly accompanied by erosion of rocks below the break or the interface between such strata.
Water entitlement	The quantity of water that a person is entitled to take on an annual basis in accordance with the <i>Rights in Water and Irrigation Act 1914</i> and a licence.
Water entitlement transaction	A water entitlement transaction can be a trade, transfer or lease of a licensed entitlement. <b>Trade:</b> Sale of part or all of a licensed entitlement, by a licensee (vendor) to a second party (purchaser). This involves moving the point of abstraction from one property to another.
	<b>Transfer</b> : A transfer is a change in ownership of the water licence associated with the sale of the property to which the licence applies. There is no change in the location of the abstraction.
	Lease: A lease is where part or all of a licensed entitlement is leased for a price to another licensee. The abstraction point can be from either the vendor's or the lessee's bore.
Watertable	The saturated level of the unconfined groundwater. Wetlands in low-lying areas are often seasonal or permanent surface expressions of the watertable.
Water use efficiency	Increasing water supply efficiency and water demand efficiency to minimise the taking and use of water.
Wetland	An area that is permanently, seasonally or intermittently waterlogged or inundated with water that may be fresh, saline, flowing or static (taken from Ramsar Convention definition).
Yield	The volume of water that may be drawn from a well or water supply system.

One thousand million litres

Shortened forms					
ANZECC	Australian and New Zealand Environmental Conservation Council				
ARMCANZ	Agriculture and R	Agriculture and Resource Management Council of Australia and New Zealand			
DoW	Department of W	Department of Water			
NACC	Northern Agricultural Catchments Council				
TDS	Total dissolved solids				
WAPC	Western Australian Planning Commission				
WAWA	Water Authority o	Water Authority of Western Australia			
WRC	Water and Rivers Commission				
Volumes of water					
One litre		1 litre	1 litre	(L)	
One thousand litres		1000 litres	1 kilolitre	(kL)	
One million litres		1 000 000 litres	1 megalitre	(ML)	

1 gigalitre

(GL)

1 000 000 000 litres

#### References

Jurien groundwater allocation plan

ANZECC & ARMCANZ 2000, Australian and New Zealand guidelines for fresh and marine water quality, Australian and New Zealand Environment and Conservation Council & Agriculture and Resource Management Council of Australia and New Zealand, Commonwealth of Australia, Canberra.

Australian Government 2004, *Australian drinking water guidelines 6*, National Water Quality Management Strategy, National Health and Medical Research Council and the Natural Resource Management Ministerial Council, Commonwealth of Australia, Canberra.

Del Borrello NJ and Benton K 2009, *Environmental considerations for groundwater management in the Northern Perth Basin*, Environmental water report series no. 7, Department of Water, Government of Western Australia, Perth.

Department of Water 2007, Better managing the urban water cycle - the urban drainage initiative, Department of Water, Government of Western Australia, Perth

——2009a, Jurien groundwater area allocation plan: for public comment, Department of Water, Government of Western Australia, Perth.

——2009d, Guidelines for water meter installation, Department of Water, Government of Western Australia, Perth.

——2010a, Statement of response – Arrowsmith and Jurien groundwater allocation plans, Department of Water, Government of Western Australia, Perth.

---2010b, Guidelines for assessing the potential impacts on groundwater-dependent ecosystems when applying for a groundwater licence, Department of Water, Government of Western Australia, Perth.

---2010c, *Dewatering of soils at construction sites*, Water quality protection note no. 13, Department of Water, Government of Western Australia, Perth.

Water and Rivers Commission, 2000, *Mining and mineral processing*, Water quality protection guidelines numbers 1-11, Water and Rivers Commission, Government of Western Australia, Perth.

——2002, Managing the water resources of the Jurien groundwater area, WA – interim sub-regional allocation strategy, Water and Rivers Commission, Government of Western Australia, Perth.

——2003, Statewide policy no. 11 - Management of unused licensed water entitlements, Water and Rivers Commission, Government of Western Australia, Perth.

Northern Agricultural Catchments Council and Department of Water 2007, *Groundwater vision – Northern Perth Basin*, Northern Agricultural Catchments Council and Department of Water, Government of Western Australia, Geraldton.

Water Authority 1995, *Jurien groundwater area management plan*, report no. WG202, Water Resources Division, Water Resources Planning and Allocation Branch, Water Authority, Government of Western Australia, Perth.

Western Australian Planning Commission 2008, *Better urban water management*, report prepared in partnership with Department of Water, Department of Planning and Infrastructure, Western Australia Local Government Association and the Commonwealth of Australia, Perth.

#### Legislation

Government of Western Australia 1914, Rights in Water and Irrigation Act, Author, Perth, Western Australia

#### Policies

Department of Water 2009e, *Strategic policy 5.03 – Metering the taking of water*, Department of Water, Government of Western Australia, Perth.

——2009f, Strategic policy no. 2.03 - Managing unlicensed groundwater use, Department of Water, Government of Western Australia, Perth.

——2009g, Operational policy no. 5.12 - Hydrogeological reporting associated with a groundwater well licence, Department of Water, Government of Western Australia, Perth.

——2009h, Operational Policy 5.11 – Timely submission of further required information, Department of Water, Government of Western Australia, Perth.

——2009i, Operational policy no 1.2 – Policy on water conservation/efficiency plans: achieving water use efficiency gains through water licensing, Department of Water, Government of Western Australia, Perth.

——2010d, Operational policy no. 5.13 - Water entitlement transactions for Western Australia, Department of Water, Government of Western Australia, Perth.

——2010e, Operational policy no. 5.08 – Use of operating strategies in the water licensing process, Department of Water, Government of Western Australia, Perth.

Balleau WP and Passmore JR 1972, Agaton project, Perth Basin geology and groundwater at the Agaton exploratory bore field, Western Australia, Western Australia Geological Survey, record 1972/11, Government of Western Australia, Perth.

groundwater allocation plan

Bekele EB, Salama RB, Commander DP, Otto CJ, Hick WP, Watson GD, Pollock DW and Lambert PA 2003, *Estimation of groundwater recharge to the Parmelia aquifer in the Northern Perth Basin 2001–2003*, CSIRO Land and water, technical report 10/03, Commonwealth of Australia, Perth.

Carter JD and Lipple SL 1982, *Moora, Western Australia, Sheet SH / 50-10* 1:250 000 Geological series – explanatory notes, International Index, Western Australia Geological Survey, Government of Western Australia, Perth.

Commander DP 1994, *Groundwater, in Geology of the Hill River – Green Head 1:100 000 sheet by AJ Mory,* 1:100 000 Geological series explanatory notes p. 27, Western Australia Geological Survey, Government of Western Australia, Perth.

Commander DP and McGowan RJ 1991, *Perenjori*, 1:250 000 Hydrogeological series, explanatory notes, Western Australia Geological Survey, Government of Western Australia, Perth.

Department of Water 2004, *Private drinking water supplies,* Water quality protection note no. 41, Department of Water, Government of Western Australia Perth.

— 2008, Jurien water reserve drinking water source protection plan – Jurien town water supply, Water resource protection series no. 93, Department of Water, Government of Western Australia, Perth.

Dundon PJ 1984, *Groundwater assessment, Hill River area, WA*, Australian Groundwater Consultants Pty Limited, Report to Western Mining Corporation Limited, (unpublished).

Harley AS 1974, *The hydrogeology of the Watheroo–Jurien Bay line, Perth Basin,* record 1974/23, Western Australia Geological Survey, Government of Western Australia, Perth.

Johnson SL and Commander DP 2006, *Mid West regional minerals study – groundwater resource appraisal*, Hydrogeological record series HG 17, Department of Water, Government of Western Australia, Perth.

Kern AM 1997, Hydrogeology of the coastal plain between Cervantes and Leeman, Perth Basin, Hydrogeological record series HG 3, Water and Rivers Commission, Government of Western Australia, Perth.

Lindsay RP 2004, *The relationship between Hill River and groundwater, Jurien region*, Hydrogeology report no. 232, Department of Environment, Government of Western Australia, Perth.

Mory AJ 1994, *Geology of the Hill River-Green Head* 1:100 000 sheet, explanatory notes, Western Australia Geological Survey, Government of Western Australia, Perth.

Mory AJ and lasky RP 1996, *Stratigraphy and structure of the onshore northern Perth Basin*, Report 46, Western Australia Geological Survey, Government of Western Australia, Perth.

Parsons Brinckerhoff 2008, *Mid West mining water use and demand projection study*, prepared for Department of Water, Parsons Brinckerhoff Australian Pty Ltd, Perth.

Playford PE, Cockbain AE and Low GH 1976, *Geology of the Perth Basin Western Australia*, Bulletin 124, Western Australia Geological Survey, Government of Western Australia, Perth.

Rutherford J, Roy V and Johnson SL 2005, *The hydrogeology of groundwater-dependent ecosystems in the Northern Perth Basin*, Hydrogeological record series, HG11, Department of Environment, Government of Western Australia, Perth.

Water and Rivers Commission 1999, *Badgingarra water reserve water source protection plan – Badgingarra town water supply*, Water resource protection series no 11, Water and Rivers Commission, Government of Western Australia, Perth. —— 1999, Cervantes water reserve water source protection plan – Cervantes town water supply, Water resource protection series no. 8, Water and Rivers Commission, Government of Western Australia, Perth.

—— 1999, Coomberdale water reserve water source protection plan – Coomberdale town water supply, Water resource protection series no. 1, Water and Rivers Commission, Government of Western Australia, Perth.

—— 1999, Jurien water reserve water source protection plan –Jurien town water supply, Water resource protection series no. 9, Water and Rivers Commission, Government of Western Australia, Perth.

—— 1999, Watheroo water reserve water source protection plan – Watheroo town water supply, Water resource protection series no. 21, Water and Rivers Commission, Government of Western Australia, Perth.

—— 1999, Moora water reserve water source protection plan – Moora town water supply, Water resource protection series no. 20, Water and Rivers Commission, Government of Western Australia, Perth.

— 2000, Statewide policy no. 5 - Environmental water provisions policy for Western Australia, Water and Rivers Commission, Government of Western Australia, Perth.

Notes



Department of Water 168 St Georges Terrace, Perth, Western Australia PO Box K822 Perth Western Australia 6842 Phone: 08 6364 7600 Fax: 08 6364 7601 www.water.wa.gov.au