

Department of **Planning**, Lands and Heritage

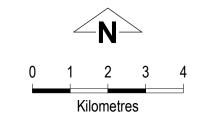
This electronic planning map has been prepared and made available for public inspection by the Western Australian Planning Commission pursuant to section 267B of the Planning and Development Act 2005. Whilst all care has been taken to accurately portray the original map, spatial data can be subject to modification over time. If you wish to use a copy of this map in any proceedings, a copy certified by the Commission (or its delegates) under section 267C is evidence of the contents of the electronic map or a part of the map.

If you have questions about the publication or certification of a map, or suspect any omissions or errors in this electronic planning map, please advise the Department of Planning, Lands and Heritage at spatialdata@dplh.wa.gov.au

Produced by Data Analytics,

Department of Planning, Lands and Heritage. Base Information Supplied by the Western Australian Land Information Authority, SLIP 1180-2020-1





# Shire of Coolgardie

Jilbadji Nature Reserve

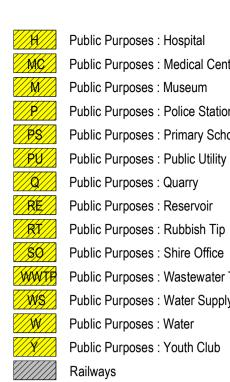
Local Planning Scheme No. 5

(District Scheme)


## LEGEND

### LOCAL SCHEME RESERVES

Environmental Conservation Reserve Primary Distributor Road Public Open Space Public Purposes Public Purposes : Airstrip Public Purposes : Ambulance Depot Public Purposes : Cemetery D Public Purposes : Depot Public Purposes : Drainage Public Purposes : Electricity Purposes Public Purposes : Experimental Farm **FS** Public Purposes : Fire Station **GR** Public Purposes : Government Requirements Public Purposes : Hall Public Purposes : High School



### LOCAL SCHEME ZONES



СР	Sp
MC	Sp
MIP	Sp
RH	Sp
TD	Sp
VP	Sp
WA	Sp
W	Sp

#### OTHER CATEGORIES

(see scheme text for additional information)

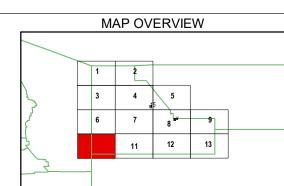
<u> </u>	Scheme Area Boundary	
	Local Government Boundary	
	R20 R Codes	
	RR1 Rural Residential Area	
	SCA1 Special Control Area - General	

No Zone

VERSION No 1

## Shire of Coolgardie

Local Planning Scheme No. 5 (District Scheme)



Authorised: T.Servaas

Plot Date: 22 July 2019

G.Gazette: Wednesday, 8 March 2017

Local Planning Scheme Map No. 10 of 18 MAP: Victoria Rock Locality South West

rposes : Hospital
rposes : Medical Centre
rposes : Museum
rposes : Police Station
rposes : Primary School
rposes : Public Utility
rposes : Quarry
rposes : Reservoir
rposes : Rubbish Tip
rposes : Shire Office
rposes : Wastewater Treatment Plant
rposes : Water Supply
rnaaaa : Matar

Special Use : Caravan Park pecial Use : Motor Club Special Use : Mungari Industrial Park pecial Use : Roadhouse pecial Use : Truck Depot Special Use : Vehicle Parking pecial Use : Workforce Accommodation pecial Use : Worship