

Department of **Planning,** Lands and Heritage

This electronic planning map has been prepared and made available for public inspection by the Western Australian Planning Commission pursuant to section 267B of the Planning and Development Act 2005. Whilst all care has been taken to accurately portray the original map, spatial data can be subject to modification over time. If you wish to use a copy of this map in any proceedings, a copy certified by the Commission (or its delegates) under section 267C is evidence of the contents of the electronic map or a part of the map.

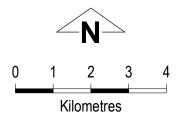
If you have questions about the publication or certification of a map, or suspect any omissions or errors in this electronic planning map, please advise the Department of Planning, Lands and Heritage at spatialdata@dplh.wa.gov.au

Produced by Data Analytics, Department of Planning, Lands and Heritage. Base Information Supplied by the Western Australian Land Information Authority, SLIP 1180-2020-1

## Shire of Coolgardie

Local Planning Scheme No. 5

(District Scheme)

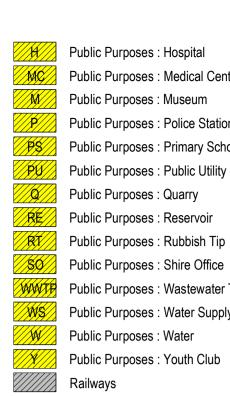





## LEGEND

## LOCAL SCHEME RESERVES

Environmental Conservation Reserve Primary Distributor Road Public Open Space Public Purposes AS Public Purposes : Airstrip Public Purposes : Ambulance Depot Public Purposes : Cemetery D Public Purposes : Depot DR Public Purposes : Drainage Public Purposes : Electricity Purposes EF Public Purposes : Experimental Farm FS Public Purposes : Fire Station **GR** Public Purposes : Government Requirements Hall Public Purposes : Hall Public Purposes : High School



### LOCAL SCHEME ZONES



#### OTHER CATEGORIES

(see scheme text for additional information)

Scheme Area Boundary
Local Government Boundary
R20 R Codes
RR1 Rural Residential Area
SCA1 Special Control Area - General

VERSION No 1

# Shire of Coolgardie

Local Planning Scheme No. 5 (District Scheme)

MAP OVERVIEW 

Authorised: T.Servaas

Plot Date: 22 July 2019

G.Gazette: Wednesday, 8 March 2017

Local Planning Scheme Map No. 11 of 18 MAP: Victoria Rock Locality South East

rposes : Hospital
rposes : Medical Centre
rposes : Museum
rposes : Police Station
rposes : Primary School
rposes : Public Utility
rposes : Quarry
rposes : Reservoir
rposes : Rubbish Tip
rposes : Shire Office
rposes : Wastewater Treatment Plant
rposes : Water Supply
rnaaaa : Matar

CP Special Use : Caravan Park Special Use : Motor Club Special Use : Mungari Industrial Park pecial Use : Roadhouse Special Use : Truck Depot Special Use : Vehicle Parking Special Use : Workforce Accommodation pecial Use : Worship