


Department of **Planning**, Lands and Heritage

This electronic planning map has been prepared and made available for public inspection by the Western Australian Planning Commission pursuant to section 267B of the Planning and Development Act 2005. Whilst all care has been taken to accurately portray the original map, spatial data can be subject to modification over time. If you wish to use a copy of this map in any proceedings, a copy certified by the Commission (or its delegates) under section 267C is evidence of the contents of the electronic map or a part of the map.

If you have questions about the publication or certification of a map, or suspect any omissions or errors in this electronic planning map, please advise the Department of Planning, Lands and Heritage at spatialdata@dplh.wa.gov.au

Produced by Data Analytics,

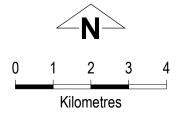
Department of Planning, Lands and Heritage. Base Information Supplied by the Western Australian Land Information Authority, SLIP 1180-2020-1




Shire of Coolgardie

Local Planning Scheme No. 5

(District Scheme)



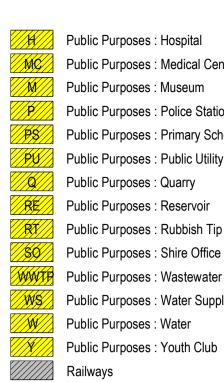
*




LEGEND

LOCAL SCHEME RESERVES

	Environmental Conservation Reserve
	Primary Distributor Road
	Public Open Space
	Public Purposes
AS	Public Purposes : Airstrip
A	Public Purposes : Ambulance Depot
<u> </u>	Public Purposes : Cemetery
	Public Purposes : Depot
DR	Public Purposes : Drainage
E	Public Purposes : Electricity Purposes
EF//	Public Purposes : Experimental Farm
F \$	Public Purposes : Fire Station
GR	Public Purposes : Government Requirements
Hall	Public Purposes : Hall
HS	Public Purposes : High School



LOCAL SCHEME ZONES



MC Sp MIP Sp RH Sp TD Sp VP Sp WA Sp W Sp	CP	Sp
RH Sp TD Sp VP Sp WA Sp	MC	Sp
TD Sp VP Sp WA Sp	MIP	Sp
VP Sp WA Sp	RH	Sp
WA Sp	TD	Sp
	VP	Sp
W Sp	WA	Sp
	W	Sp

OTHER CATEGORIES

(see scheme text for additional information)

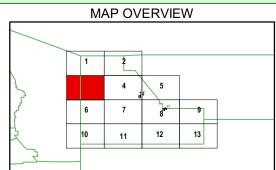
<u> </u>	Scheme Area Boundary
	Local Government Boundary
	R20 R Codes
	RR1 Rural Residential Area
	SCA1 Special Control Area - General

No Zone

VERSION No 1

Shire of Coolgardie

Local Planning Scheme No. 5 (District Scheme)



Authorised: T.Servaas

Plot Date: 22 July 2019

G.Gazette: Wednesday, 8 March 2017

Local Planning Scheme Map No. 3 of 18 MAP: Walleroo Locality South

rposes : Hospital
rposes : Medical Centre
rposes : Museum
rposes : Police Station
rposes : Primary School
rposes : Public Utility
rposes : Quarry
rposes : Reservoir
rposes : Rubbish Tip
rposes : Shire Office
rposes : Wastewater Treatment Plant
rposes : Water Supply
rnaaaa : Matar

CP Special Use : Caravan Park Special Use : Motor Club Special Use : Mungari Industrial Park Special Use : Roadhouse Special Use : Truck Depot Special Use : Vehicle Parking Special Use : Workforce Accommodation Special Use : Worship