

1 GOVERNMENT OF WESTERN AUSTRALIA

Department of **Planning**, Lands and Heritage

Planning and Development Act 2005. Whilst all care has been taken to accurately portray the original map, spatial data can be subject to modification over time. If you wish to use a copy of this map in any proceedings, a copy certified by the Commission (or its delegates) under section 267C is evidence of the contents of the electronic map or a part of the map.

Heritage at spatialdata@dplh.wa.gov.au

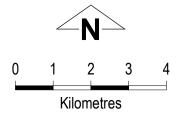
Produced by Data Analytics,

Department of Planning, Lands and Heritage. Base Information Supplied by the Western Australian Land Information Authority, SLIP 1180-2020-1

Shire of Coolgardie

Local Planning Scheme No. 5

(District Scheme)




LEGEND

LOCAL SCHEME RESERVES

| | Environmental Conservation Reserve |
|----------|--|
| | Primary Distributor Road |
| | Public Open Space |
| | Public Purposes |
| AS | Public Purposes : Airstrip |
| <u> </u> | Public Purposes : Ambulance Depot |
| | Public Purposes : Cemetery |
| Ø | Public Purposes : Depot |
| DR | Public Purposes : Drainage |
| E | Public Purposes : Electricity Purposes |
| EF// | Public Purposes : Experimental Farm |
| F\$ | Public Purposes : Fire Station |
| GR | Public Purposes : Government Requirement |
| Hall | Public Purposes : Hall |
| HS | Public Purposes : High School |
| | |

| | Public Purposes : Hospital |
|------------|--|
| MC | Public Purposes : Medical Centre |
| M | Public Purposes : Museum |
| // | Public Purposes : Police Station |
| P S | Public Purposes : Primary School |
| PU | Public Purposes : Public Utility |
| | Public Purposes : Quarry |
| RE | Public Purposes : Reservoir |
| R | Public Purposes : Rubbish Tip |
| SO | Public Purposes : Shire Office |
| WWTF | Public Purposes : Wastewater Treatment Plant |
| XWS | Public Purposes : Water Supply |
| ××/ | Public Purposes : Water |
| | Public Purposes : Youth Club |
| | Railways |

LOCAL SCHEME ZONES



| CP | Sp |
|-----|----|
| MC | Sp |
| MIP | Sp |
| RH | Sp |
| TD | Sp |
| VP | Sp |
| WA | Sp |
| W | Sp |
| | |

OTHER CATEGORIES

(see scheme text for additional information)

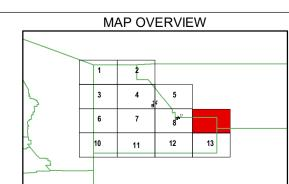
| [] | Scheme Area Boundary |
|----|-------------------------------------|
| | Local Government Boundary |
| | R20 R Codes |
| | RR1 Rural Residential Area |
| | SCA1 Special Control Area - General |

No Zone

VERSION No 1

Shire of Coolgardie

Local Planning Scheme No. 5 (District Scheme)



Authorised: T.Servaas

Plot Date: 22 July 2019

G.Gazette: Wednesday, 8 March 2017

Local Planning Scheme Map No. 9 of 18 MAP: Widgiemooltha Locality North East

CP Special Use : Caravan Park Special Use : Motor Club Special Use : Mungari Industrial Park Special Use : Roadhouse Special Use : Truck Depot Special Use : Vehicle Parking Special Use : Workforce Accommodation pecial Use : Worship