

Department of Planning, Lands and Heritage

GOVERNMENT OF WESTERN AUSTRALIA

This electronic planning map has been prepared and made available for public inspection by the Western Australian Planning Commission pursuant to section 267B of the Planning and Development Act 2005. Whilst all care has been taken to accurately portray the original map, spatial data can be subject to modification over time. If you wish to use a copy of this map in any proceedings, a copy certified by the Commission (or its delegates) under section 267C is evidence of the contents of the electronic map or a part of the map.

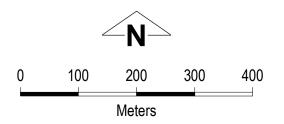
If you have questions about the publication or certification of a map, or suspect any omissions or errors in this electronic planning map, please advise the Department of Planning, Lands and Heritage at spatialdata@dplh.wa.gov.au

Produced by Data Analytics,

Department of Planning, Lands and Heritage. Base Information Supplied by the Western Australian Land Information Authority, SLIP 1180-2020-1

Shire of Ashburton

Town Planning Scheme No. 7 (District Scheme)



LEGEND





OTHER CATEGORIES

Commercial and Civic

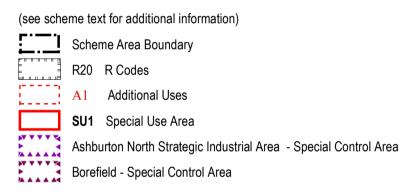
ED Community : Education

Mixed Business

A Community : Airport

C Community

Industry

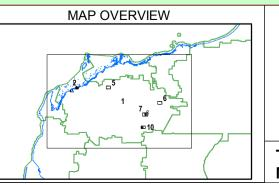




VERSION No 1

Shire of Ashburton

Town Planning Scheme No. 7 (District Scheme)



Authorised: T.Servaas

Plot Date: 27 March 2019

G.Gazette: Friday, 24 December 2004

Town Planning Scheme Map No. 11 of 12 MAP: Paraburdoo Townsite

ED Public Purposes : Education E Public Purposes : Energy Public Purposes : Health Public Purposes : Port Facilities Public Purposes : Telecommunications WDT Public Purposes : Waste Disposal and Treatment WD Public Purposes : Water and Drainage State/Regional Road

Residential Rural Rural Living Special Use Strategic Industry Tourism Urban Development

Cane River Water Reserve Area - Special Control Area Onslow Airport Height Restrictions Area - Special Control Area Onslow Coastal Hazard Area - Special Control Area Tidal Inundation Area - Special Control Area Waste Water Treatment Plant Odour Buffer Special Control Area Wittenoom - Special Control Area

No Zone Waterbodies