



Department of **Planning**, Lands and Heritage

This electronic planning map has been prepared and made available for public inspection by the Western Australian Planning Commission pursuant to section 267B of the Planning and Development Act 2005. Whilst all care has been Heritage at spatialdata@dplh.wa.gov.au taken to accurately portray the original map, spatial data can be subject to modification over time. If you wish to use a copy of this map in any proceedings, a copy certified by the Commission (or its delegates) under section 267C is evidence of the contents of the electronic map or a part of the map.

If you have questions about the publication or certification of a map, or suspect any omissions or errors in this electronic planning map, please advise the Department of Planning, Lands and

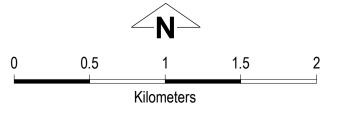
Produced by Data Analytics, Department of Planning, Lands and Heritage. Base Information Supplied by the Western Australian Land Information Authority, SLIP 1180-2020-1

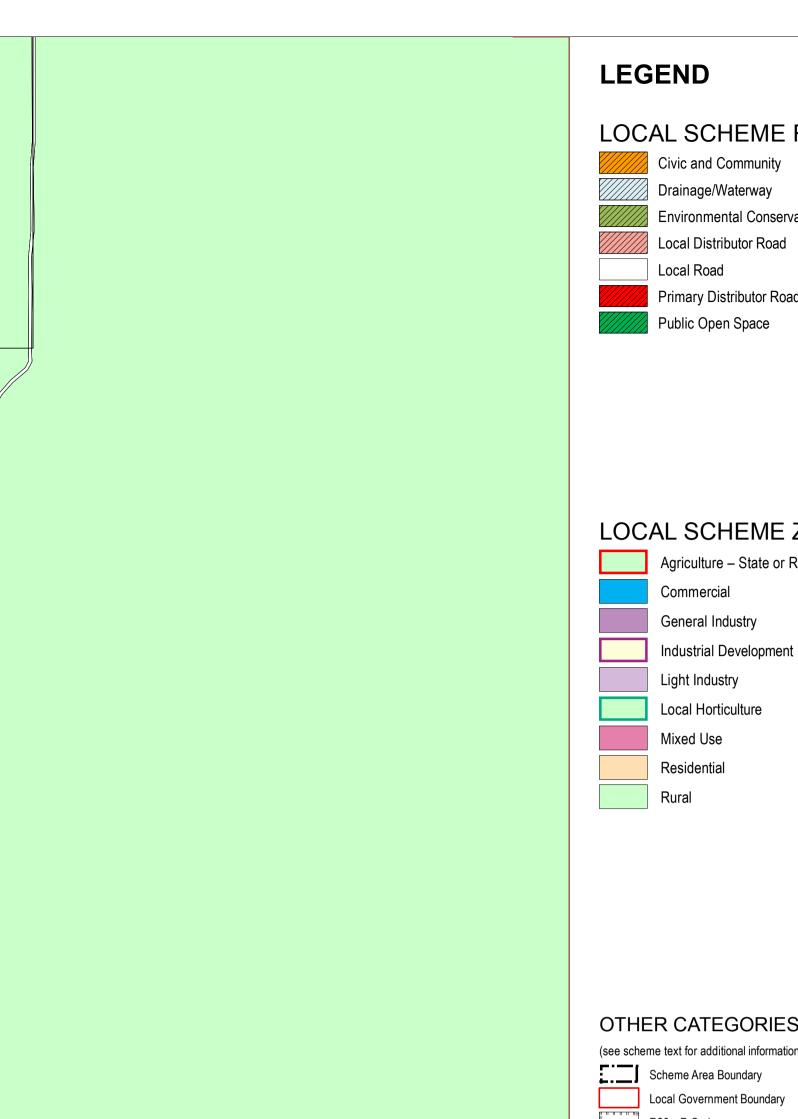


Shire of Wyndham-East Kimberley

Local Planning Scheme No. 9

(District Scheme)







## LOCAL SCHEME RESERVES



Public Purposes CE Cemetery Education H Heritage Infrastructure Services Medical Services

## LOCAL SCHEME ZONES





## OTHER CATEGORIES

(see scheme text for additional information)			
	Scheme Area Boundary		
	Local Government Boundary		
	R20 R Codes		
	A1 Additional Uses		
	SU1 Special Use Area		
	SCA1 Special Control Area - Development Control Area/Plan		

SCA3	Special Special Special
No Zone Waterbodies	

VERSION No 1

## Shire of Wyndham-East Kimberley

Local Planning Scheme No. 9 (District Scheme)

Authorised: T.Servaas Plot Date: 22 February 2019

 $\bigcirc$ 

MAP OVERVIEW

G.Gazette: Tuesday, 19 February 2019

Local Planning Scheme Map No. 11 of 30 MAP: Carton Road Kununurra Locality

- Rural Enterprise
- Rural Residential
- Rural Smallholdings
- Rural Townsite
- Service Commercial
- Settlement

- Urban Development

SCA2 Special Control Area - Public Drinking Water Source Area

- SCA3 Special Control Area Infrastructure
- SCA4 Special Control Area Environment