

LEGEND


LOCAL SCHEME RESERVES




Primary Distributor Road

Public Purposes CE Cemetery Education Heritage Infrastructure Services Medical Services

LOCAL SCHEME ZONES





OTHER CATEGORIES

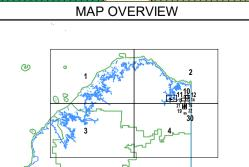
(see scheme text for additional information)		
E:=J	Scheme Area Boundary	
	Local Government Boundary	
	R20 R Codes	
	A1 Additional Uses	
	SU1 Special Use Area	
	SCA1 Special Control Area - Development Control Area/Plan	

SC
SC
sc
No
Wa

VERSION No 1

Shire of Wyndham-East Kimberley

Local Planning Scheme No. 9 (District Scheme)



Authorised: T.Servaas

Plot Date: 13 May 2022

G.Gazette: Tuesday, 19 February 2019

Local Planning Scheme Map No. 25 of 30 MAP: Ironwood Drive Kununurra Townsite

- Rural Enterprise
- Rural Residential
- Rural Smallholdings
- Rural Townsite
- Service Commercial
- Settlement

- Urban Development

SCA2 Special Control Area - Public Drinking Water Source Area

- SCA3 Special Control Area Infrastructure
- SCA4 Special Control Area Environment

Zone Waterbodies