

4 GOVERNMENT OF WESTERN AUSTRALIA

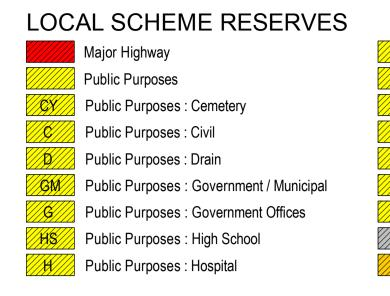
This electronic planning map has been prepared and made available for public inspection by the Western Australian **Department of Planning, Lands and Heritage available for public inspection by the Western Australian** Planning Commission pursuant to section 267B of the *Planning and Development Act 2005.* Whilst all care has been taken to accurately portray the original map, spatial data can be subject to modification over time. If you wish to use a copy of this map in any proceedings, a copy certified by the Commission (or its delegates) under section 267C is evidence of the contents of the electronic map or a part of the map.

If you have questions about the publication or certification of a map, or suspect any omissions or errors in this electronic planning map, please advise the Department of Planning, Lands and Heritage at spatialdata@dplh.wa.gov.au


Produced by Data Analytics, Department of Planning, Lands and Heritage. Base Information Supplied by the Western Australian Land Information Authority, SLIP 1180-2020-1



LEGEND








Industrial Parks and Recreation Residential Residential Development Service Industry Special Additional Use Special Residential Special Restricted Use Special Rural

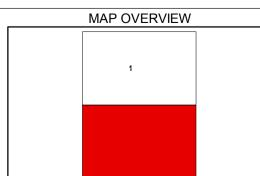
OTHER CATEGORIES



VERSION No 1

Shire of Bridgetown-Greenbushes

Town Planning Scheme No. 3 (District Scheme)



Authorised: T.Servaas

Plot Date: 08 March 2019

G.Gazette: Friday, 18 March 1983

Town Planning Scheme Map No. 2 of 2 MAP: Bridgetown Townsite South

Public Purposes : Municipal Purposes Public Purposes : Place of Worship Public Purposes : Primary School Public Purposes : Private School Public Purposes : Sewerage Treatment Plant Public Purposes : Water Supply Public Purposes : Youth Hostel Railway State Forest and Timber Reserves