

2 GOVERNMENT OF WESTERN AUSTRALIA

Lands and Heritage

Planning and Development Act 2005. Whilst all care has been taken to accurately portray the original map, spatial data can be subject to modification over time. If you wish to use a copy of this map in any proceedings, a copy certified by the Commission (or its delegates) under section 267C is evidence of the contents of the electronic map or a part of the map.

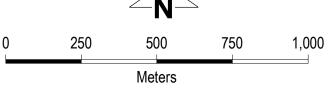
Heritage at spatialdata@dplh.wa.gov.au

Produced by Data Analytics, Department of Planning, Lands and Heritage. Base Information Supplied by the Western Australian Land Information Authority, SLIP 1180-2020-1

## Shire of Wyndham-East Kimberley

Local Planning Scheme No. 9

(District Scheme)



# LEGEND


### LOCAL SCHEME RESERVES




Environmental Conservation Local Distributor Road Local Road Primary Distributor Road Public Open Space

Public Purposes CE Cemetery Education Heritage Infrastructure Services Medical Services







#### OTHER CATEGORIES

or additional information)
Area Boundary
overnment Boundary
Codes
dditional Uses
pecial Use Area
Special Control Area - Development Control Area/Plan

	SC
	SC
	SC
	No
	Wa

VERSION No 1

# Shire of Wyndham-East Kimberley

Local Planning Scheme No. 9 (District Scheme)

MAP OVERVIEW

Authorised: T.Servaas

Plot Date: 25 February 2019

G.Gazette: Tuesday, 19 February 2019

Local Planning Scheme Map No. 30 of 30 MAP: Lake Argyle Inset

- Rural Enterprise
- Rural Residential
- Rural Smallholdings
- Rural Townsite
- Service Commercial
- Settlement

- Urban Development

SCA2 Special Control Area - Public Drinking Water Source Area

- SCA3 Special Control Area Infrastructure
- SCA4 Special Control Area Environment

Zone Vaterbodies