



Department of **Planning**, Lands and Heritage

This electronic planning map has been prepared and made available for public inspection by the Western Australian Planning Commission pursuant to section 267B of the Planning and Development Act 2005. Whilst all care has been taken to accurately portray the original map, spatial data can be subject to modification over time. If you wish to use a copy of this map in any proceedings, a copy certified by the Commission (or its delegates) under section 267C is evidence of the contents of the electronic map or a part of the map.

If you have questions about the publication or certification of a map, or suspect any omissions or errors in this electronic planning map, please advise the Department of Planning, Lands and Heritage at spatialdata@dplh.wa.gov.au

Produced by Data Analytics, Department of Planning, Lands and Heritage. Base Information Supplied by the Western Australian Land Information Authority, SLIP 1180-2020-1

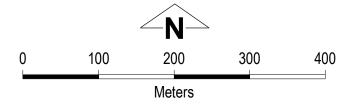


Shire of Wyndham-East Kimberley

IS

R15

Local Planning Scheme No. 9 (District Scheme)




LEGEND


LOCAL SCHEME RESERVES



Public Purposes CE Cemetery Education Heritage Infrastructure Services Medical Services

LOCAL SCHEME ZONES





OTHER CATEGORIES

(see scheme text for additional information)		
E:=J	Scheme Area Boundary	
	Local Government Boundary	
	R20 R Codes	
	A1 Additional Uses	
	SU1 Special Use Area	
	SCA1 Special Control Area - Development Control Area/Plan	

SC
SC
SC
No
Wa

VERSION No 1

Shire of Wyndham-East Kimberley

Local Planning Scheme No. 9 (District Scheme)

MAP OVERVIEW

/HUGO AUSTLA ØRWE

Authorised: T.Servaas

Plot Date: 13 May 2022

G.Gazette: Tuesday, 19 February 2019

Local Planning Scheme Map No. 6 of 30 MAP: Wyndham Port Wyndham Townsite

- Rural Enterprise
- Rural Residential
- Rural Smallholdings
- Rural Townsite
- Service Commercial
- Settlement

- Urban Development

SCA2 Special Control Area - Public Drinking Water Source Area

- SCA3 Special Control Area Infrastructure
- SCA4 Special Control Area Environment

Zone Waterbodies