

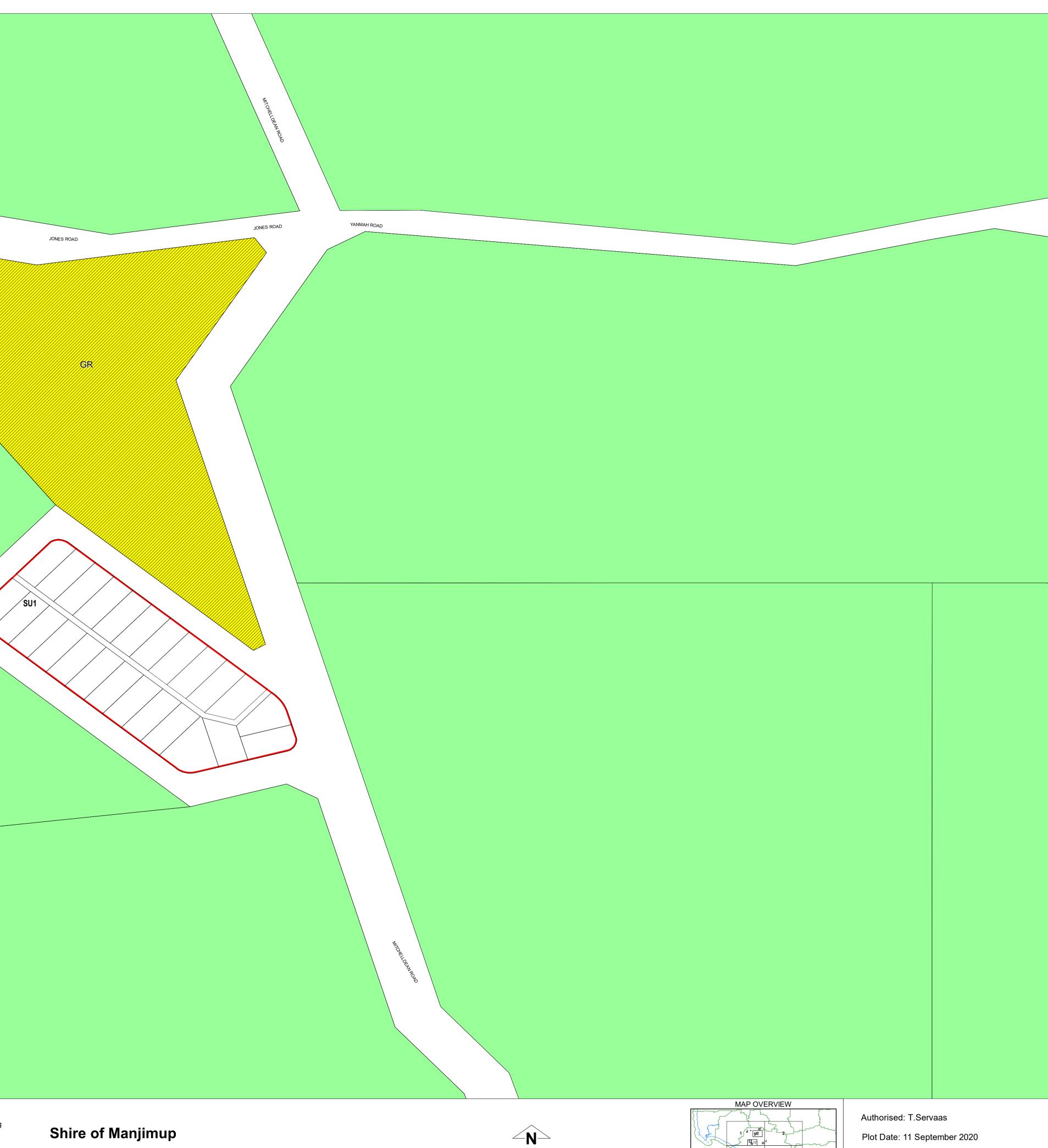
Department of **Planning**, Lands and Heritage

This electronic planning map has been prepared and made available for public inspection by the Western Australian Planning Commission pursuant to section 267B of the Planning and Development Act 2005. Whilst all care has been taken to accurately portray the original map, spatial data can be subject to modification over time. If you wish to use a copy of this map in any proceedings, a copy certified by the Commission (or its delegates) under section 267C is evidence of the contents of the electronic map or a part of the map.

If you have questions about the publication or certification of a map, or suspect any omissions or errors in this electronic planning map, please advise the Department of Planning, Lands and Heritage at spatialdata@dplh.wa.gov.au

Produced by Data Analytics,

Department of Planning, Lands and Heritage. Base Information Supplied by the Western Australian Land Information Authority, SLIP 1180-2020-1

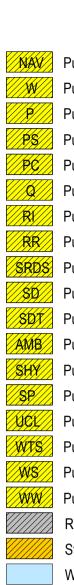


Local Planning Scheme No. 4 (District Scheme)

100 150 200 Meters


LEGEND

LOCAL SCHEME RESERVES		
	Highway/Main Road	
	Local Roads	
	National Park and Other Conservation Reserves	
	Parks and Recreation	
	Public Purposes	
AC	Public Purposes : Access	
APH	Public Purposes : Aged Persons Housing	
	Public Purposes : Airfield	
	Public Purposes : Cemetery	
	Public Purposes : Civic	
	Public Purposes : Crown Lease	
DGE	Public Purposes : Drainage	
EMG	Public Purposes : Emergency Services	
FESA	Public Purposes : Fire and Emergency Services	
// \\	Public Purposes : Fire Station	
GOV	Public Purposes : Government Requirements	
<u>/\$7</u> ///	Public Purposes : Government Timber	
GR	Public Purposes : Gravel	
HALL	Public Purposes : Hall	
	Public Purposes : High School	
14157	Public Purposes : Historical Site	
	Public Purposes : Hospital	




LOCAL SCHEME ZONES





OTHER CATEGORIES

(see sche	eme text for additional information)	
[:_:]	Scheme Area Boundary	
	Local Government Boundary	
	R20 R Codes	
11113	A1 Additional Uses	
11113	R1 Restricted Uses	
	RR1 Rural Residential Area	
	SU1 Special Use Area	
1111	DIA1 Development Investigation Area	
÷	PP1 Planning Precincts	
	SCA1 SCA - Lefroy Brook Catchment Area	



VERSION No 1

Shire of Manjimup

Local Planning Scheme No. 4 (District Scheme)

16 ₁₅

G.Gazette: Wednesday, 8 December 2010

Local Planning Scheme Map No. 7 of 18 MAP: Yanmah Townsite

Public Purposes : Navigational Aid
Public Purposes : Place of Worship
Public Purposes : Police
Public Purposes : Primary School
Public Purposes : Private School
Public Purposes : Quarry
Public Purposes : Religious Institution
Public Purposes : Rifle Range
Public Purposes : Sanitary and Rubbish Disposal Site
Public Purposes : Sewage Disposal
Public Purposes : Shire Depot
Public Purposes : St. John's Ambulance
Public Purposes : Stock Holding Yards
Public Purposes : Swimming Pool
Public Purposes : Unallocated Crown Land
Public Purposes : Waste Transfer Station
Public Purposes : Water Service
Public Purposes : Waterway
Railways
State Forest and Other Forest Reserves

Waterways

SCA2 SCA - Manjimup Dam Catchment Area

SCA3 SCA - Manjimup Phillips Creek Catchment Area

SCA4 SCA - Quinninup/Karri Lake Catchment area

SCA5 SCA - Walpole Weir Catchment Area

SCA6 SCA - Butlers Creek Dam Catchment Area

SCA7 SCA - Northcliffe Catchment Area

SCA8 SCA - Airstrip Obstacle Limitation

SCA9 SCA - Structure Plan Area

SCA10 SCA - Lake Muir Consultation Area TE1 Tourist Enterprise Area