

GOVERNMENT OF WESTERN AUSTRALIA


Department of **Planning**, Lands and Heritage

This electronic planning map has been prepared and made available for public inspection by the Western Australian Planning Commission pursuant to section 267B of the Planning and Development Act 2005. Whilst all care has been taken to accurately portray the original map, spatial data can be subject to modification over time. If you wish to use a copy of this map in any proceedings, a copy certified by the Commission (or its delegates) under section 267C is evidence of the contents of the electronic map or a part of the map.

If you have questions about the publication or certification of a map, or suspect any omissions or errors in this electronic planning map, please advise the Department of Planning, Lands and Heritage at spatialdata@dplh.wa.gov.au

Produced by Data Analytics,

Department of Planning, Lands and Heritage. Base Information Supplied by the Western Australian Land Information Authority, SLIP 1180-2020-1



LEGEND

REGION SCHEME RESERVES (MRS)



c and Cultural
er Regional Roads
ks and Recreation
ks and Recreation - restricted
t Installations
nary Regional Roads
ways
te Forests
erways

	/
	Put
CP	Pul
CG	Pu
HS	Pu
Н	Pu
Р	Pu
SU	Pu
SEC	Pu
TS	Pu
U	Pu
WSD	Pu


LOCAL SCHEME RESERVES

Local Distributor Road Local Road

District Distributor Road


Publi	
Publ	
Publ	<u> </u>

LOCAL SCHEME ZONES



Private Clubs, Institutions and Place of Worship

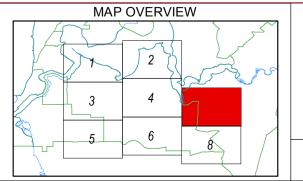
OTHER CATEGORIES



VERSION No 1



Local Planning Scheme No. 6 (District Scheme)



Authorised: T.Servaas

Plot Date: 03 April 2018

G.Gazette: Friday, 27 May 2016

Local Planning Scheme Map No. 7 of 8 MAP: Bull Creek Locaity

Public Purposes Public Purposes - Car Park Public Purposes - Commonwealth Government Public Purposes - High School Public Purposes - Hospital Public Purposes - Prison Public Purposes - Special Uses Public Purposes - State Energy Commission Public Purposes - Technical School Public Purposes - University Public Purposes - Water Authority of WA

Iblic Open Space ublic Purposes : Education ublic Purposes : Infrastructure Services

Residential Service Commercial Special Use Urban Development