This electronic planning map has been prepared and made available for public inspection by the Western Australian Planning Commission pursuant to section 267B of the Planning and Development Act 2005. Whilst all care has been taken to accurately portray the original map, spatial data can be subject to modification over time. If you wish to use a copy of this map in any proceedings, a copy certified by the Commission (or its delegates) under section 267C is evidence of the contents of the electronic map or a part of the map.

If you have questions about the publication or certification of a map, or suspect any omissions or errors in this electronic planning map, please advise the Department of Planning, Lands and Heritage at spatialdata@dplh.wa.gov.au

Produced by Data Analytics,

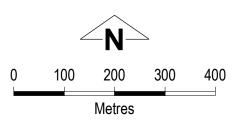
Department of Planning, Lands and Heritage. Base Information Supplied by the Western Australian Land Information Authority, SLIP 1180-2020-1



Department of **Planning,** Lands and Heritage

Shire of Laverton Town Planning Scheme No. 2

(District Scheme)

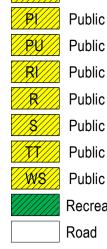




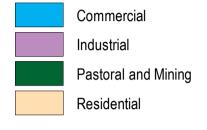
LEGEND

LOCAL SCHEME RESERVES Public Purposes

/AXG//	Public Purposes : Aerial Landing Ground
	Public Purposes : Cemetery
	Public Purposes : Church
	Public Purposes : Community
	Public Purposes : Explosives Depot
	Public Purposes : Heritage
	Public Purposes : Hospital
/HO//	Public Purposes : Hostel
/ PK//	Public Purposes : Parking



LOCAL SCHEME ZONES



Rural Settlement Special Use

OTHER CATEGORIES

(see scheme text for additional information) Scheme Area Boundary

Local Government Boundary

R20 R Codes

MP Special Control Area - Mineral Prospectivity Area

VERSION No 1

Shire of Laverton

Town Planning Scheme No. 2 (District Scheme)

MAP OVERVIEW				
	4 2			

Authorised: T.Servaas

Plot Date: 29 May 2019

G.Gazette: Friday, 29 August 2003

Town Planning Scheme Map No. 8 of 8 MAP: Mount Margaret Townsite

- Public Purposes : Police Public Purposes : Pre School and Infant Health Centre Public Purposes : Public Utility Public Purposes : Radar Installation Public Purposes : Rubbish Disposal Public Purposes : School Public Purposes : TV and Telecommunications Public Purposes : Water Supply
- Recreation and Open Space



SU1 Special Use Reference