



## REGION SCHEME RESERVES (MRS)

Civic and Cultural Other Regional Roads Parks and Recreation Parks and Recreation - restricted Port Installations Primary Regional Roads Railways

Public Purposes - Commonwealth Government Public Purposes - High School Public Purposes - Hospital Public Purposes - Prison Public Purposes - Special Uses

Public Purposes

Public Purposes - Car Park

State Forests Waterways • Water Catchments

Public Purposes - State Energy Commission Public Purposes - Technical School Public Purposes - University VSD Public Purposes - Water Authority of WA

General Industry

Light Industry

Primary Centre Campus

Primary Centre City Centre

Primary Centre City Living

Residential

Special Rural

Service Commercial

Special Commercial

Rural


Primary Centre Urban Living

Primary Centre Urban Village

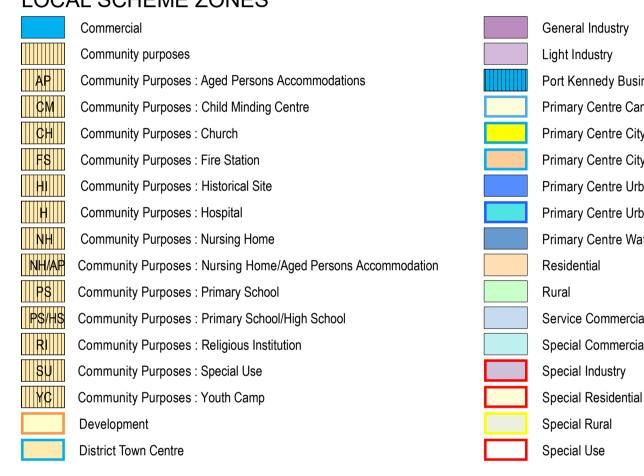
Primary Centre Waterfront Village

Port Kennedy Business Enterprise

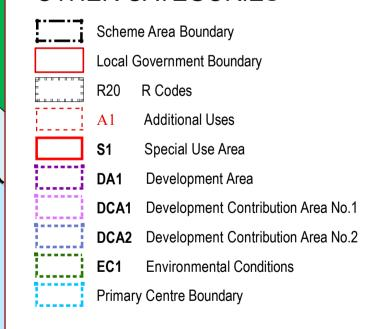
#### LOCAL SCHEME RESERVES



# LOCAL SCHEME ZONES



## OTHER CATEGORIES



VERSION No 1

# City of Rockingham

Town Planning Scheme No. 2 ( District Scheme )

Department of Planning, Lands and Heritage GOVERNMENT OF WESTERN AUSTRALIA

This electronic planning map has been prepared and made available for public inspection by the Western Australian Planning Commission pursuant to section 267B of the Planning and Development Act 2005. Whilst all care has been Heritage at spatialdata@dplh.wa.gov.au taken to accurately portray the original map, spatial data can be subject to modification over time. If you wish to use a copy of this map in any proceedings, a copy certified by the

Commission (or its delegates) under section 267C is evidence

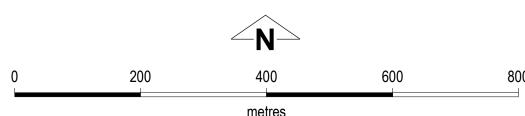
of the contents of the electronic map or a part of the map.

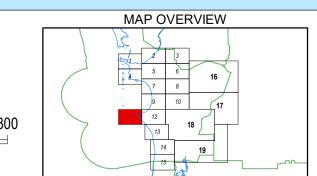
If you have questions about the publication or certification of a map, or suspect any omissions or errors in this electronic planning map, please advise the Department of Planning, Lands and

Produced by Data Analytics, Department of Planning, Lands and Heritage. Base Information Supplied by the Western Australian Land Information Authority, SLIP 1180-2020-1

City of Rockingham Town Planning Scheme No. 2

( District Scheme )





Plot Date: 15 August 2019 G.Gazette: Friday, 19 November 2004 Town Planning Scheme Map No. 11 of 19 MAP: Beacher Point Port Kennedy Locality

Authorised: T.Servaas