Indian

Ocean

DEANE STREET ROSENDO STREET SCA 1 R30 ***** SCA 1 . ▲ /▲ /▲/▲ II -R30 BEACH STREET GIBNEY STREET D С WARTON STREET CIVITIN



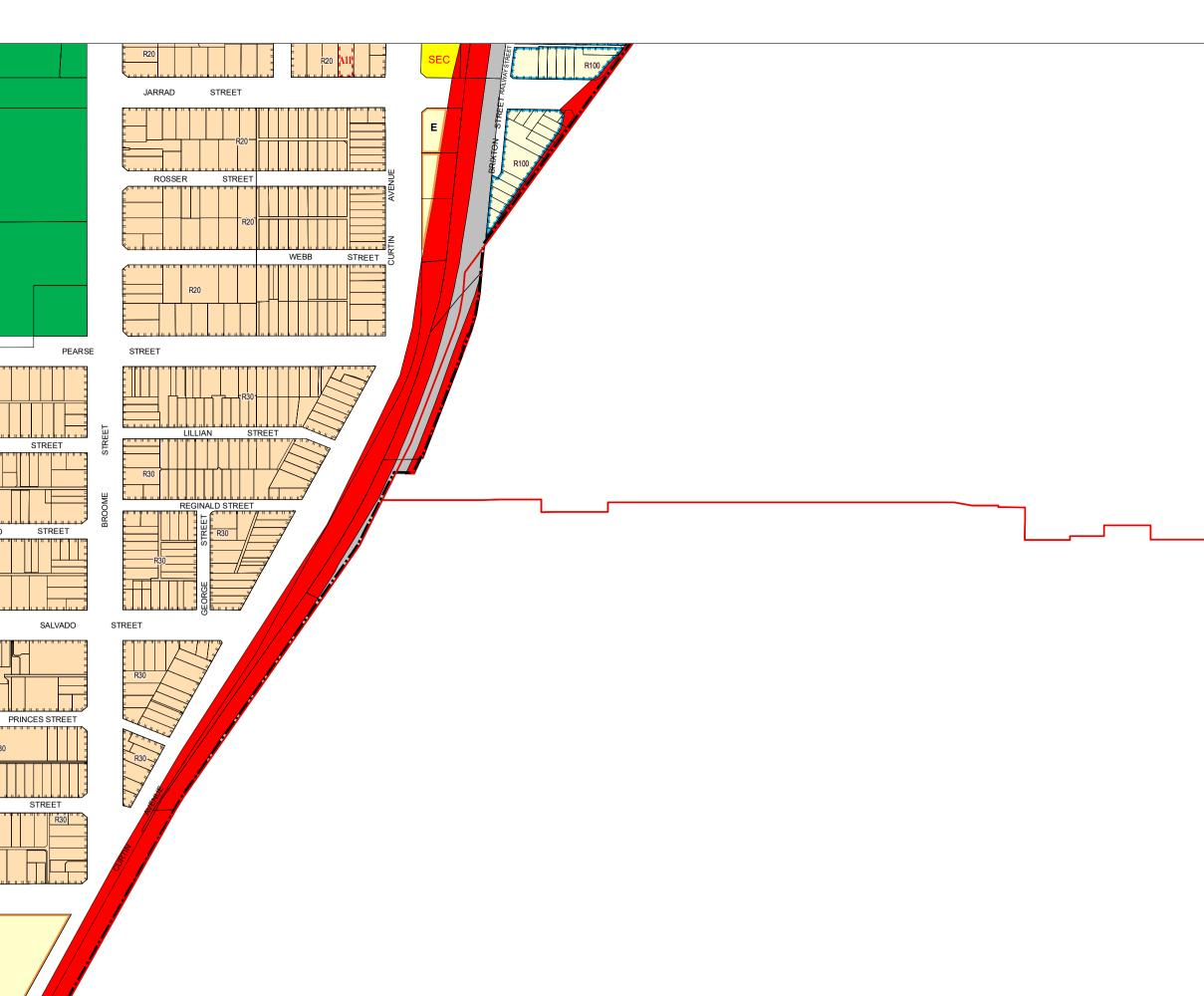
Department of **Planning**, Lands and Heritage

This electronic planning map has been prepared and made available for public inspection by the Western Australian Planning Commission pursuant to section 267B of the Planning and Development Act 2005. Whilst all care has been taken to accurately portray the original map, spatial data can be subject to modification over time. If you wish to use a copy of this map in any proceedings, a copy certified by the Commission (or its delegates) under section 267C is evidence of the contents of the electronic map or a part of the map.

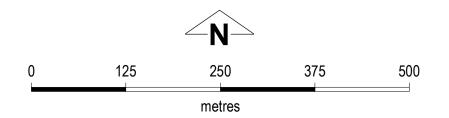
If you have questions about the publication or certification of a map, or suspect any omissions or errors in this electronic planning map, please advise the Department of Planning, Lands and Heritage at spatialdata@dplh.wa.gov.au

Produced by Data Analytics,

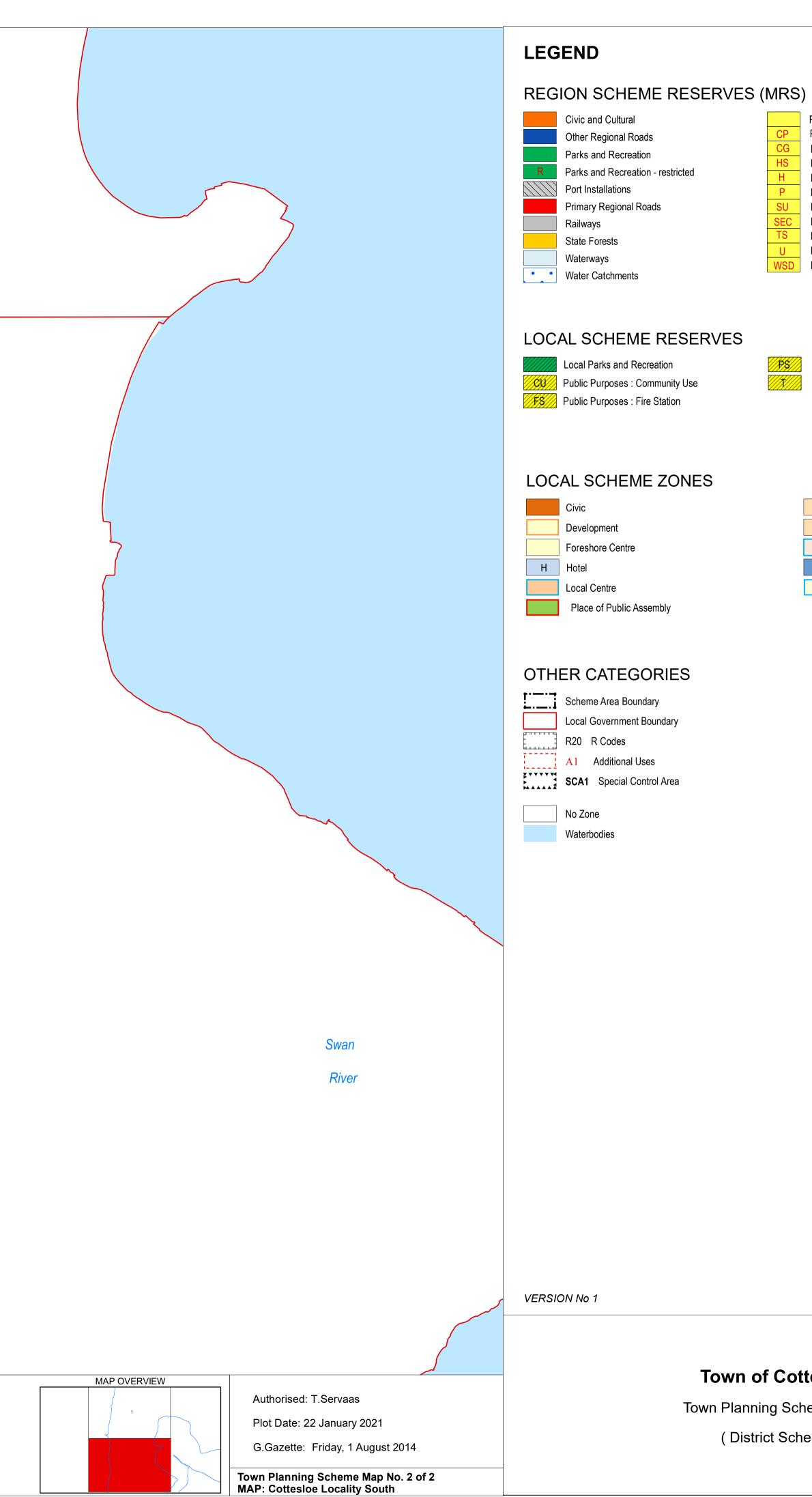
Department of Planning, Lands and Heritage. Base Information Supplied by the Western Australian Land Information Authority, SLIP 1180-2020-1







(District Scheme)



Town of Cottesloe

Town Planning Scheme No. 3 (District Scheme)

•		,
		Public Purposes
	CP	Public Purposes - Car Park
	CG	Public Purposes - Commonwealth Government
	HS	Public Purposes - High School
	Н	Public Purposes - Hospital
	Р	Public Purposes - Prison
	SU	Public Purposes - Special Uses
	SEC	Public Purposes - State Energy Commission
	TS	Public Purposes - Technical School
	U	Public Purposes - University
	WSD	Public Purposes - Water Authority of WA

Public Purposes : Primary School Public Purposes : Telecommunication

Residential



Residential **Residential Office** Restricted Foreshore Centre Town Centre