

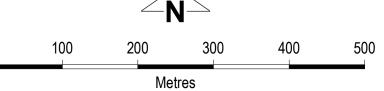
GOVERNMENT OF WESTERN AUSTRALIA

Lands and Heritage

Planning Commission pursuant to section 267B of the *Planning and Development Act 2005.* Whilst all care has been taken to accurately portray the original map, spatial data can be subject to modification over time. If you wish to use a copy of this map in any proceedings, a copy certified by the Commission (or its delegates) under section 267C is evidence of the contents of the electronic map or a part of the map.

Produced by Data Analytics, Department of Planning, Lands and Heritage. Base Information Supplied by the Western Australian Land Information Authority, SLIP 1180-2020-1

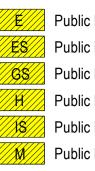
Local Planning Scheme No.2 (District Scheme)



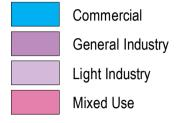
LEGEND

LOCAL SCHEME RESERVES



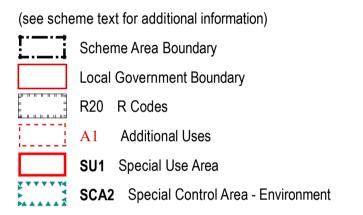


LOCAL SCHEME ZONES

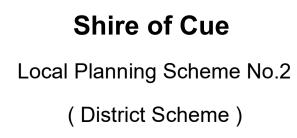


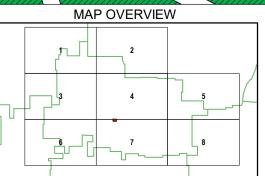
Residential Rural Rural Townsite Special Use

OTHER CATEGORIES



VERSION No 1





G.Gazette: Friday, 23 October 2015

Local Planning Scheme Map No. 9 of 9 MAP: Cue Townsite

Public Purposes : Education **E**S Public Purposes : Emergency Services **GS** Public Purposes : Government Services Public Purposes : Heritage Public Purposes : Infrastructure Services Public Purposes : Medical Services

SCA1 Special Control Area - Heritage SCA3 Special Control Area - Infrastructure Places of Heritage Value

No Zone