

2 GOVERNMENT OF WESTERN AUSTRALIA

Department of Planning, Lands and Heritage

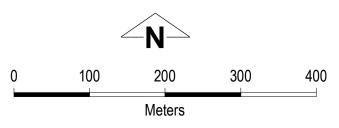
available for public inspection by the Western Australian Planning Commission pursuant to section 267B of the Planning and Development Act 2005. Whilst all care has been taken to accurately portray the original map, spatial data can be subject to modification over time. If you wish to use a copy of this map in any proceedings, a copy certified by the Commission (or its delegates) under section 267C is evidence of the contents of the electronic map or a part of the map.

map, or suspect any omissions or errors in this electronic planning map, please advise the Department of Planning, Lands and Heritage at spatialdata@dplh.wa.gov.au

Produced by Data Analytics,

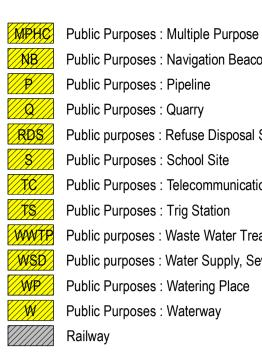
Department of Planning, Lands and Heritage. Base Information Supplied by the Western Australian Land Information Authority, SLIP 1180-2020-1

Shire of Irwin Local Planning Scheme No. 5 (District Scheme)




## LEGEND





## LOCAL SCHEME ZONES



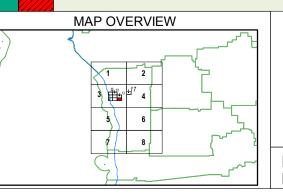
Residential
Rural Residential
Rural Small Holding
Service Commercial
Special Residential
Special Use
Town Centre

## OTHER CATEGORIES

UTHER CATEGORIES	
(see scheme text for additional information)	
Scheme Area Boundary	
Local Government Boundary	
R20 R Codes	
A1 Additional Uses	
SU1 Special Use Area	
WSCA SCA - Water Supply Control Area	
Buffer	
No Zone	
Waterbodies	

VERSION No 1

Shire of Irwin Local Planning Scheme No. 5 (District Scheme)



Authorised: T.Servaas

Plot Date: 12 October 2018

G.Gazette: Wednesday, 7 May 2008

Local Planning Scheme Map No. 16 of 17 MAP: Yardarino Locality South

- MPHC Public Purposes : Multiple Purpose Health Centre NB Public Purposes : Navigation Beacon Public Purposes : Pipeline Public Purposes : Quarry RDS Public purposes : Refuse Disposal Site
- Public Purposes : Telecommunications Site
- WWTP Public purposes : Waste Water Treatment Plant
- WSD Public purposes : Water Supply, Sewerage and Drainage

oldings