GOVERNMENT OF WESTERN AUSTRALIA

Department of **Planning**, Lands and Heritage

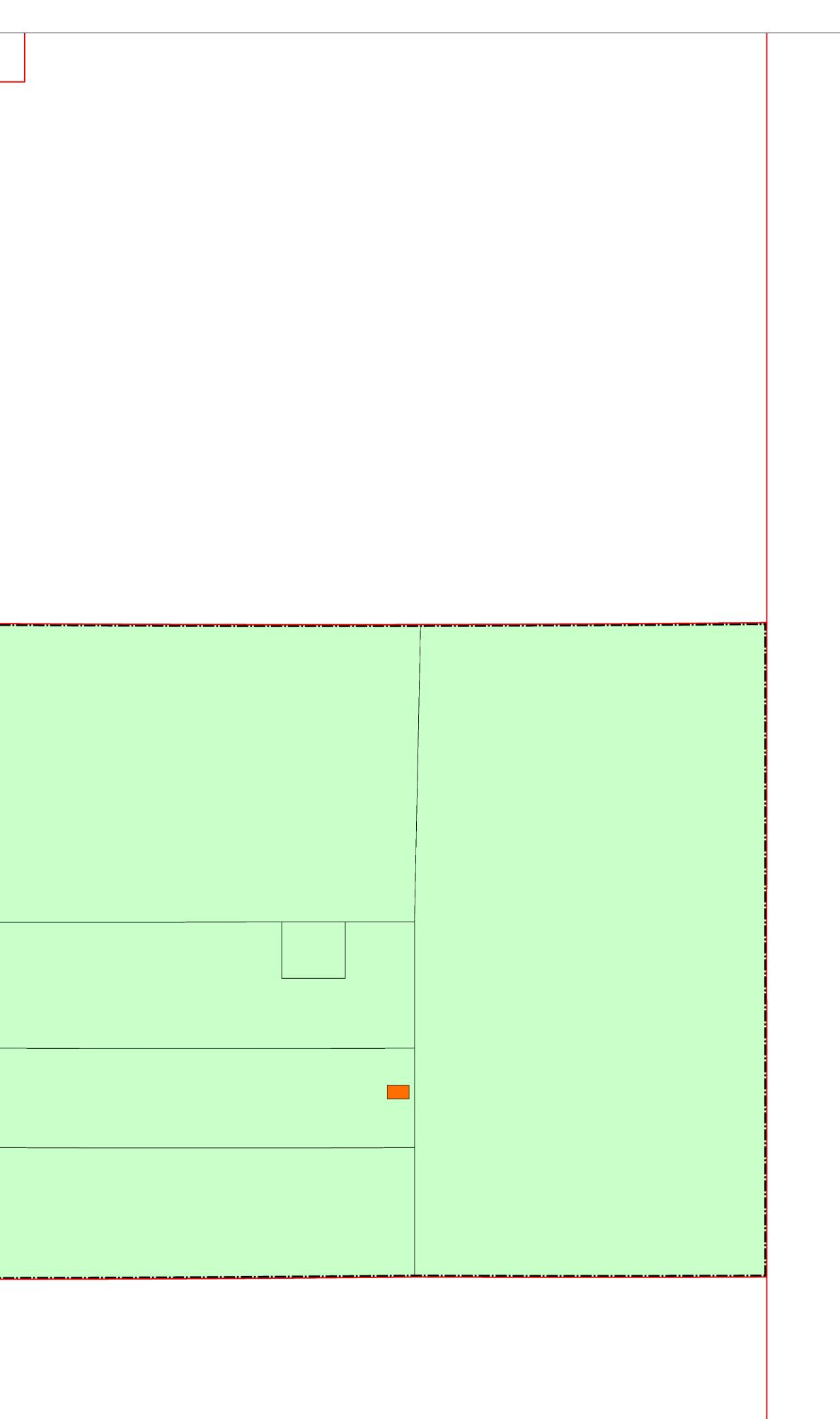
available for public inspection by the Western Australian Planning Commission pursuant to section 267B of the Planning and Development Act 2005. Whilst all care has been taken to accurately portray the original map, spatial data can be subject to modification over time. If you wish to use a copy of this map in any proceedings, a copy certified by the Commission (or its delegates) under section 267C is evidence of the contents of the electronic map or a part of the map.

This electronic planning map has been prepared and made

If you have questions about the publication or certification of a map, or suspect any omissions or errors in this electronic planning map, please advise the Department of Planning, Lands and Heritage at spatialdata@dplh.wa.gov.au

Produced by Data Analytics,

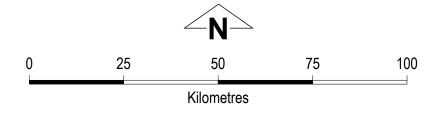
Department of Planning, Lands and Heritage. Base Information Supplied by the Western Australian Land Information Authority, SLIP 1180-2020-1



Shire of East Pilbara

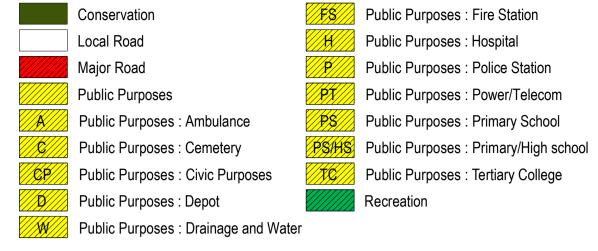
Town Planning Scheme No. 4

(District Scheme)



LEGEND





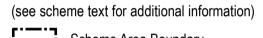
LOCAL SCHEME ZONES







OTHER CATEGORIES



Scheme Area Boundary



Local Government Boundary

R20 R Codes

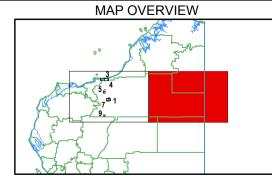
SU1 Special Use Area

Existing Water Reserve Boundary and SCA Boundary

VERSION No 1

Shire of East Pilbara

Town Planning Scheme No. 4 (District Scheme)



Authorised: T.Servaas

Plot Date: 22 February 2019

G.Gazette: Tuesday, 13 December 2005

Town Planning Scheme Map No. 2 of 10 MAP: Gibson Desert North Locality



Priority 3 Water Source Protection Area Boundary Proposed Water Reserve Boundary River and Creek

> No Zone Waterbodies