

Department of **Planning,** Lands and Heritage

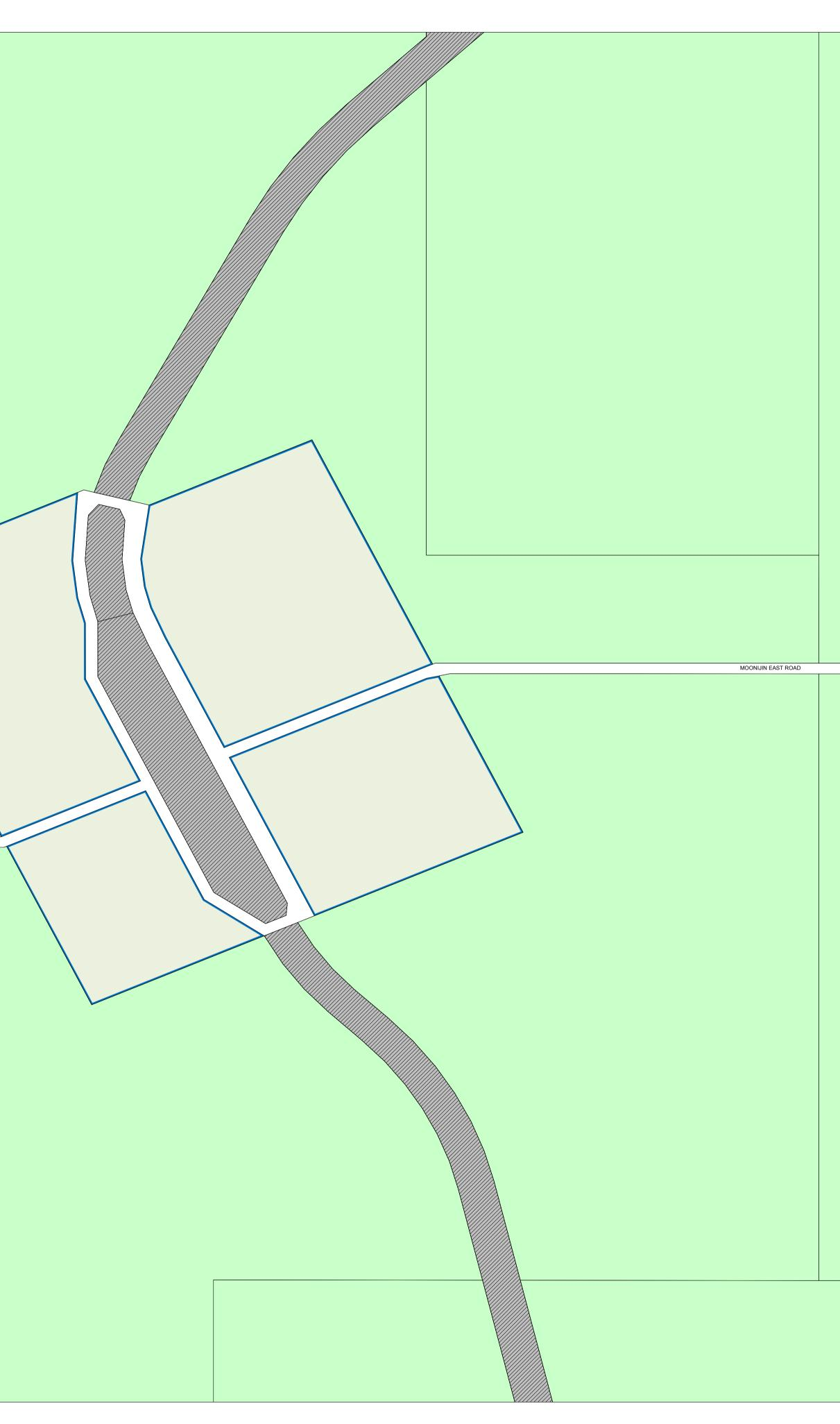
This electronic planning map has been prepared and made available for public inspection by the Western Australian Planning Commission pursuant to section 267B of the Planning and Development Act 2005. Whilst all care has been taken to accurately portray the original map, spatial data can be subject to modification over time. If you wish to use a copy of this map in any proceedings, a copy certified by the Commission (or its delegates) under section 267C is evidence of the contents of the electronic map or a part of the map.

If you have questions about the publication or certification of a map, or suspect any omissions or errors in this electronic planning map, please advise the Department of Planning, Lands and Heritage at spatialdata@dplh.wa.gov.au

Produced by Data Analytics,

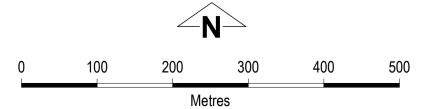
MOONIJIN WEST ROAD

Department of Planning, Lands and Heritage. Base Information Supplied by the Western Australian Land Information Authority, SLIP 1180-2020-1




Shire of Dowerin

Local Planning Scheme No. 2



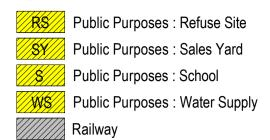
(District Scheme)



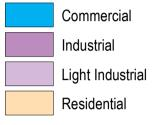
LEGEND

LOCAL SCHEME RESERVES



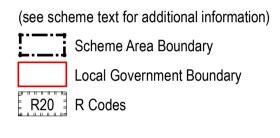


LOCAL SCHEME ZONES



Rural DFD Special Use : Dowerin Field Townsite

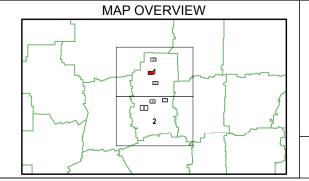
OTHER CATEGORIES



No Zone

VERSION No 1

Shire of Dowerin Local Planning Scheme No. 2 (District Scheme)



Authorised: T.Servaas

Plot Date: 01 February 2019

G.Gazette: Friday, 24 January 2014

Local Planning Scheme Map No. 4 of 8 MAP: Moonjin Townsite