

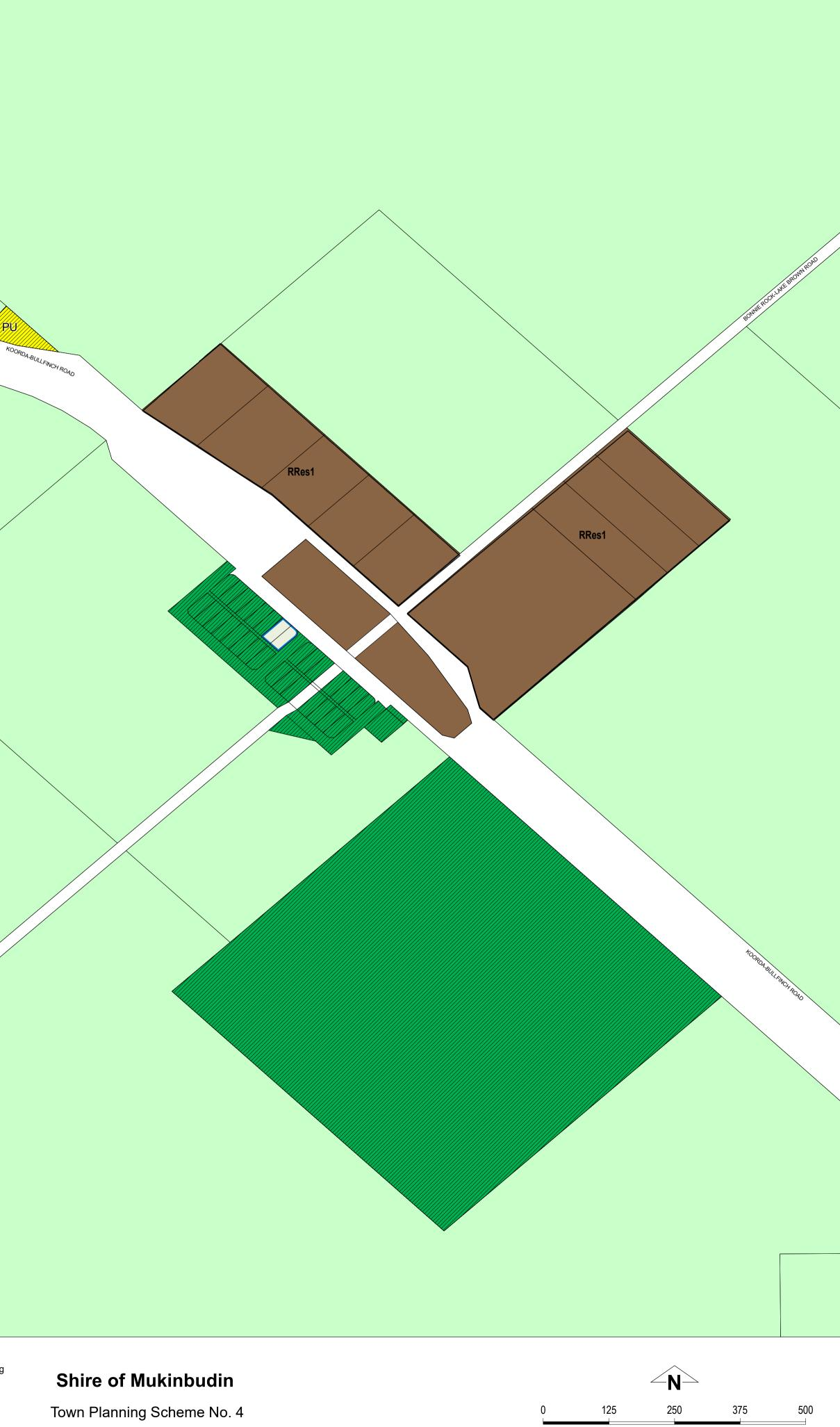
Department of **Planning,** Lands and Heritage

This electronic planning map has been prepared and made available for public inspection by the Western Australian Planning Commission pursuant to section 267B of the Planning and Development Act 2005. Whilst all care has been taken to accurately portray the original map, spatial data can be subject to modification over time. If you wish to use a copy of this map in any proceedings, a copy certified by the Commission (or its delegates) under section 267C is evidence of the contents of the electronic map or a part of the map.

If you have questions about the publication or certification of a map, or suspect any omissions or errors in this electronic planning map, please advise the Department of Planning, Lands and Heritage at spatialdata@dplh.wa.gov.au

Produced by Data Analytics,

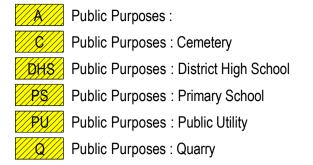
Department of Planning, Lands and Heritage. Base Information Supplied by the Western Australian Land Information Authority, SLIP 1180-2020-1



(District Scheme)

## LEGEND





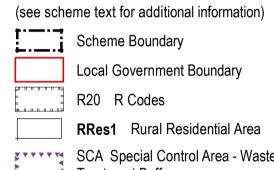


## LOCAL SCHEME ZONES



Special Use Town Centre Townsite

## OTHER CATEGORIES



Local Government Boundary

RRes1 Rural Residential Area

SCA Special Control Area - Wastewater

VERSION No 1

Shire of Mukinbudin

Town Planning Scheme No. 4 (District Scheme)

MAP OVERVIEW 1 <u>\_\_\_\_</u> 

Metres

Authorised: T.Servaas Plot Date: 29 October 2019

G.Gazette: Tuesday, 29 April 2003

Town Planning Scheme Map No. 5 of 5 MAP: Lake Brown Townsite

Public Purposes : Water Supply, Sewerage and Drainage

SU1 Special Use Reference

No Zone