Department of **Planning**, GOVERNMENT OF WESTERN AUSTRALIA Lands and Heritage

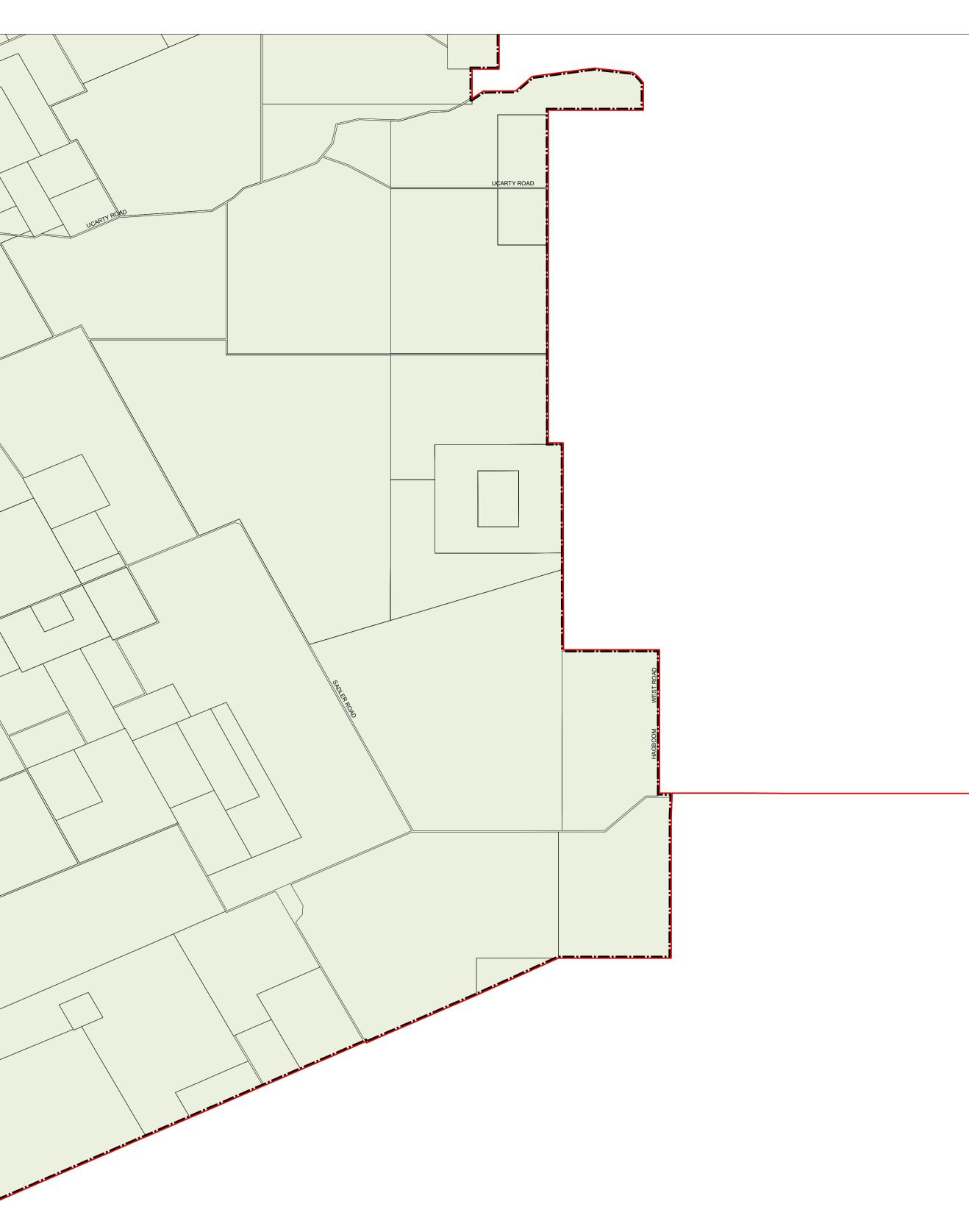
This electronic planning map has been prepared and made available for public inspection by the Western Australian Planning Commission pursuant to section 267B of the Planning and Development Act 2005. Whilst all care has been taken to accurately portray the original map, spatial data can be subject to modification over time. If you wish to use a copy of this map in any proceedings, a copy certified by the Commission (or its delegates) under section 267C is evidence of the contents of the electronic map or a part of the map.

HULONGINE ROAD

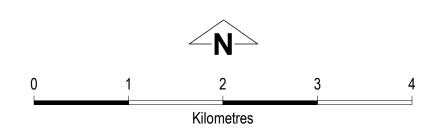
If you have questions about the publication or certification of a map, or suspect any omissions or errors in this electronic planning map, please advise the Department of Planning, Lands and Heritage at spatialdata@dplh.wa.gov.au

Produced by Data Analytics,

Department of Planning, Lands and Heritage. Base Information Supplied by the Western Australian Land Information Authority, SLIP 1180-2020-1




Shire of Goomalling



Town Planning Scheme No. 3

(District Scheme)



G.Gazette: Friday, 14 July 1995

Town Planning Scheme Map No. 6 of 11 MAP: Cunjardine Locality

Public Purposes : Swimming Pool Public Purposes : Telecom WAWA Public Purposes : Western Australian Water Authority