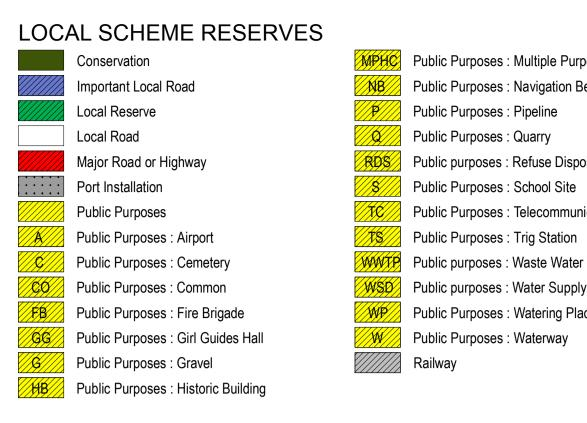



## LEGEND







Marine Based Industry

Neighbourhood Commercial

General Industry

Ocean

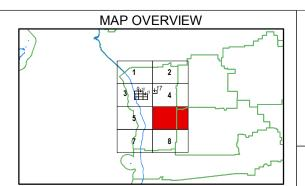
Light Industry

OTH	ER CATEGORIES
(see sche	eme text for additional information)
<u> </u>	Scheme Area Boundary
	Local Government Boundary
	R20 R Codes
	A1 Additional Uses
	SU1 Special Use Area
	WSCA SCA - Water Supply Control Area
	Buffer
	No Zone Waterbodies

VERSION No 1

## Shire of Irwin

Local Planning Scheme No. 5 (District Scheme)



Authorised: T.Servaas

Plot Date: 12 October 2018

G.Gazette: Wednesday, 7 May 2008

Local Planning Scheme Map No. 6 of 17 MAP: Arrowsmith Locality North East

- MPHC Public Purposes : Multiple Purpose Health Centre NB Public Purposes : Navigation Beacon Public Purposes : Pipeline Public Purposes : Quarry RDS Public purposes : Refuse Disposal Site
- Public Purposes : Telecommunications Site
- TS Public Purposes : Trig Station
- WWTP Public purposes : Waste Water Treatment Plant
- WSD Public purposes : Water Supply, Sewerage and Drainage
- Public Purposes : Watering Place