

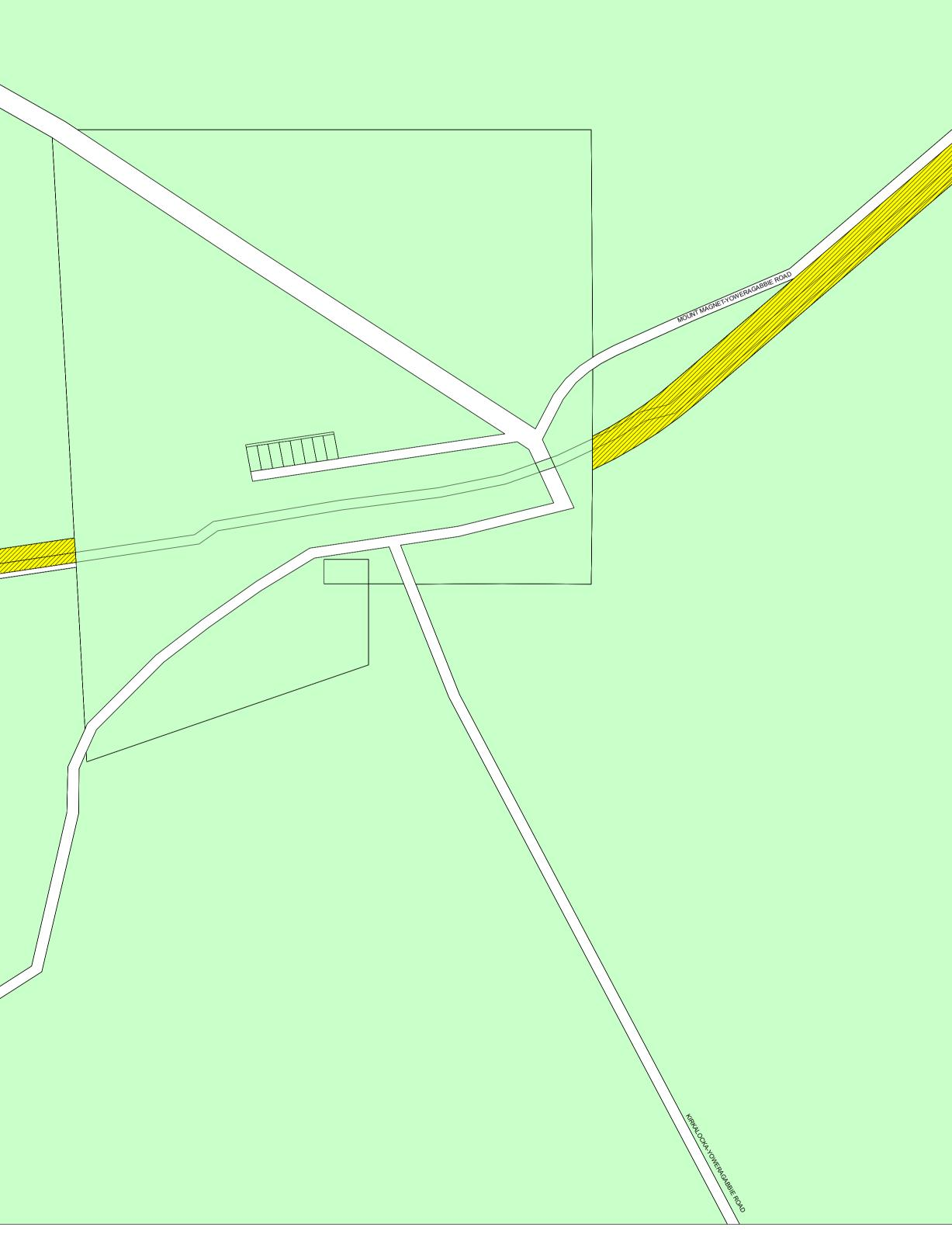
Department of **Planning**, Lands and Heritage

This electronic planning map has been prepared and made available for public inspection by the Western Australian Planning Commission pursuant to section 267B of the Planning and Development Act 2005. Whilst all care has been taken to accurately portray the original map, spatial data can be subject to modification over time. If you wish to use a copy of this map in any proceedings, a copy certified by the Commission (or its delegates) under section 267C is evidence of the contents of the electronic map or a part of the map.

If you have questions about the publication or certification of a map, or suspect any omissions or errors in this electronic planning map, please advise the Department of Planning, Lands and Heritage at spatialdata@dplh.wa.gov.au

Produced by Data Analytics,

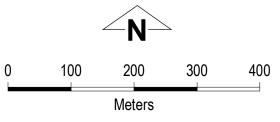
Department of Planning, Lands and Heritage. Base Information Supplied by the Western Australian Land Information Authority, SLIP 1180-2020-1



Shire of Mount Magnet

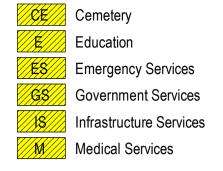
Local Planning Scheme No. 2

(District Scheme)



LEGEND

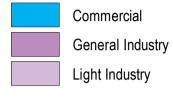
LOCAL SCHEME RESERVES



Public Pulp
Drainage/\
Environme
Primary Di
Public Ope
Special Pu

MU Public Purposes : Museum e/Waterway mental Conservation Reserve Distributor Road Open Space Purpose Reserve

LOCAL SCHEME ZONES



General Industry

Residential Rural Special Use

OTHER CATEGORIES

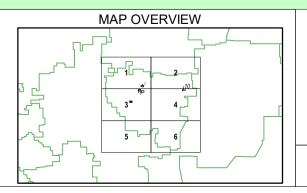
(see scheme text for additional information)			
<u> </u>	Scheme Boundary		
	Local Government Boundary		
	R20 R Codes		
	A1 Additional uses		
	SU1 Special use area		
	SCA1	Special Control Area - Rubbish Tip	
	SCA2	Special Control Area - Airfield	
	SCA3 SCA4	Special Control Area - WWTP	
	SCA5 SCA6	Special Control Area - Quarry	
	SCA7 SCA8	Special Control Area - P1 Water Protection Area	

No Zone

VERSION No 1

Shire of Mount Magnet

Local Planning Scheme No. 2 (District Scheme)



Authorised: T.Servaas

Plot Date: 21 April 2022

G.Gazette: Monday, 2 September 2013

Local Planning Scheme Map No. 11 of 11 MAP: Yowerabbie Townsite