

Department of **Planning**, Lands and Heritage

GOVERNMENT OF WESTERN AUSTRALIA

This electronic planning map has been prepared and made available for public inspection by the Western Australian Planning Commission pursuant to section 267B of the Planning and Development Act 2005. Whilst all care has been taken to accurately portray the original map, spatial data can be subject to modification over time. If you wish to use a copy of this map in any proceedings, a copy certified by the Commission (or its delegates) under section 267C is evidence of the contents of the electronic map or a part of the map.

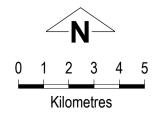
map, or suspect any omissions or errors in this electronic planning map, please advise the Department of Planning, Lands and Heritage at spatialdata@dplh.wa.gov.au

Produced by Data Analytics,

Department of Planning, Lands and Heritage. Base Information Supplied by the Western Australian Land Information Authority, SLIP 1180-2020-1

Shire of Mount Marshall

Local Planning Scheme No. 3 (District Scheme)



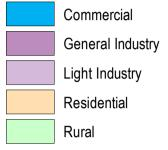
LEGEND

LOCAL SCHEME RESERVES



Public Purposes : Police Railway

LOCAL SCHEME ZONES



Rural Residential CP Special Use : Caravan Park CC Special Use : Country Club GRS Special Use : Garage and Rural Supplies

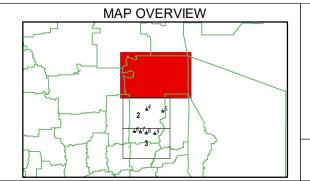
OTHER CATEGORIES

(see scheme text for additional information) Scheme Area Boundary Local Government Boundary

R20 R Codes RR1 Rural Residential Area

No Zone

VERSION No 1



Authorised: T.Servaas

Plot Date: 10 October 2019

G.Gazette: Friday, 27 December 2013

Local Planning Scheme Map No. 1 of 9 MAP: Mount Marshall North Locality

Shire of Mount Marshall

Local Planning Scheme No. 3 (District Scheme)

Public Purposes : Primary School PU Public Purposes : Public Utility WWTP Public Purposes : Wastewater Treatment Plant WS Public Purposes : Water Supply

MVR Special Use : Motor Vehicles Repairs