


GOVERNMENT OF WESTERN AUSTRALIA

taken to accurately portray the original map, spatial data can be subject to modification over time. If you wish to use a copy of this map in any proceedings, a copy certified by the Commission (or its delegates) under section 267C is evidence of the contents of the electronic map or a part of the map.

Department of Planning, Lands and Heritage. Base Information Supplied by the Western Australian Land Information Authority, SLIP 1180-2020-1

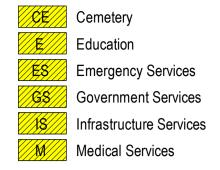
(District Scheme)

Kilometers



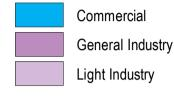
LEGEND

LOCAL SCHEME RESERVES



MU	Public Purposes : Museum
	Drainage/Waterway
	Environmental Conservatior
	Primary Distributor Road
	Public Open Space
	Special Purpose Reserve

LOCAL SCHEME ZONES



General Industry

Residential Rural Special Use

OTHER CATEGORIES

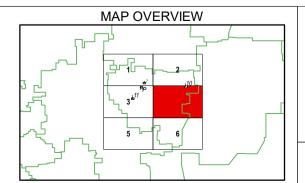
(see scheme text for additional information)			
[]	Scheme Boundary Local Government Boundary		
	R20 R Code	S	
	A1 Additio	nal uses	
	SU1 Special	use area	
	SCA1	Special Control Area - Rubbish Tip	
	SCA2	Special Control Area - Airfield	
	SCA3 SCA4	Special Control Area - WWTP	
	SCA5 SCA6	Special Control Area - Quarry	
	SCA7 SCA8	Special Control Area - P1 Water Protection Area	

No Zone

VERSION No 1

Shire of Mount Magnet

Local Planning Scheme No. 2 (District Scheme)



Authorised: T.Servaas

Plot Date: 21 April 2022

G.Gazette: Monday, 2 September 2013

Local Planning Scheme Map No. 4 of 11 MAP: Collader Hills Locality North

Conservation Reserve