


KOORDA-BULLFINCH ROAD



This electronic planning map has been prepared and made available for public inspection by the Western Australian Planning Commission pursuant to section 267B of the Planning and Development Act 2005. Whilst all care has been taken to accurately portray the original map, spatial data can be subject to modification over time. If you wish to use a copy of this map in any proceedings, a copy certified by the Commission (or its delegates) under section 267C is evidence

of the contents of the electronic map or a part of the map.

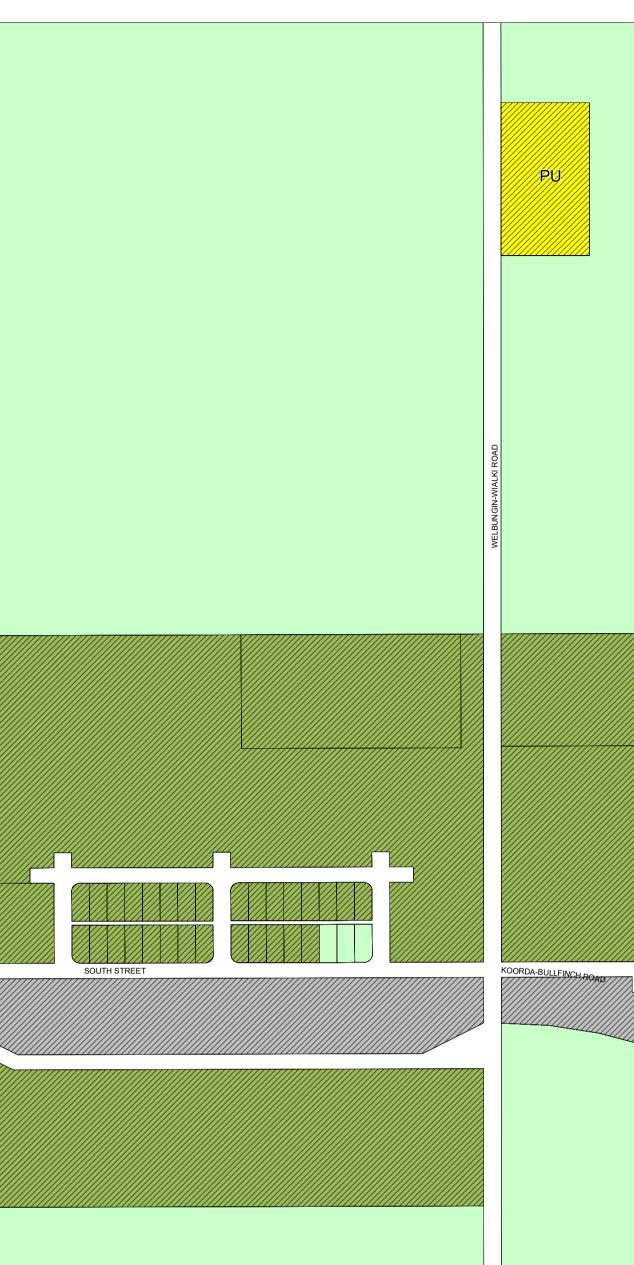
If you have questions about the publication or certification of a map, or suspect any omissions or errors in this electronic planning map, please advise the Department of Planning, Lands and Heritage at spatialdata@dplh.wa.gov.au

Produced by Data Analytics,


Department of Planning, Lands and Heritage. Base Information Supplied by the Western Australian Land Information Authority, SLIP 1180-2020-1



GOVERNMENT OF WESTERN AUSTRALIA



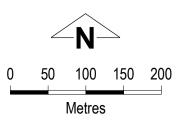
PU

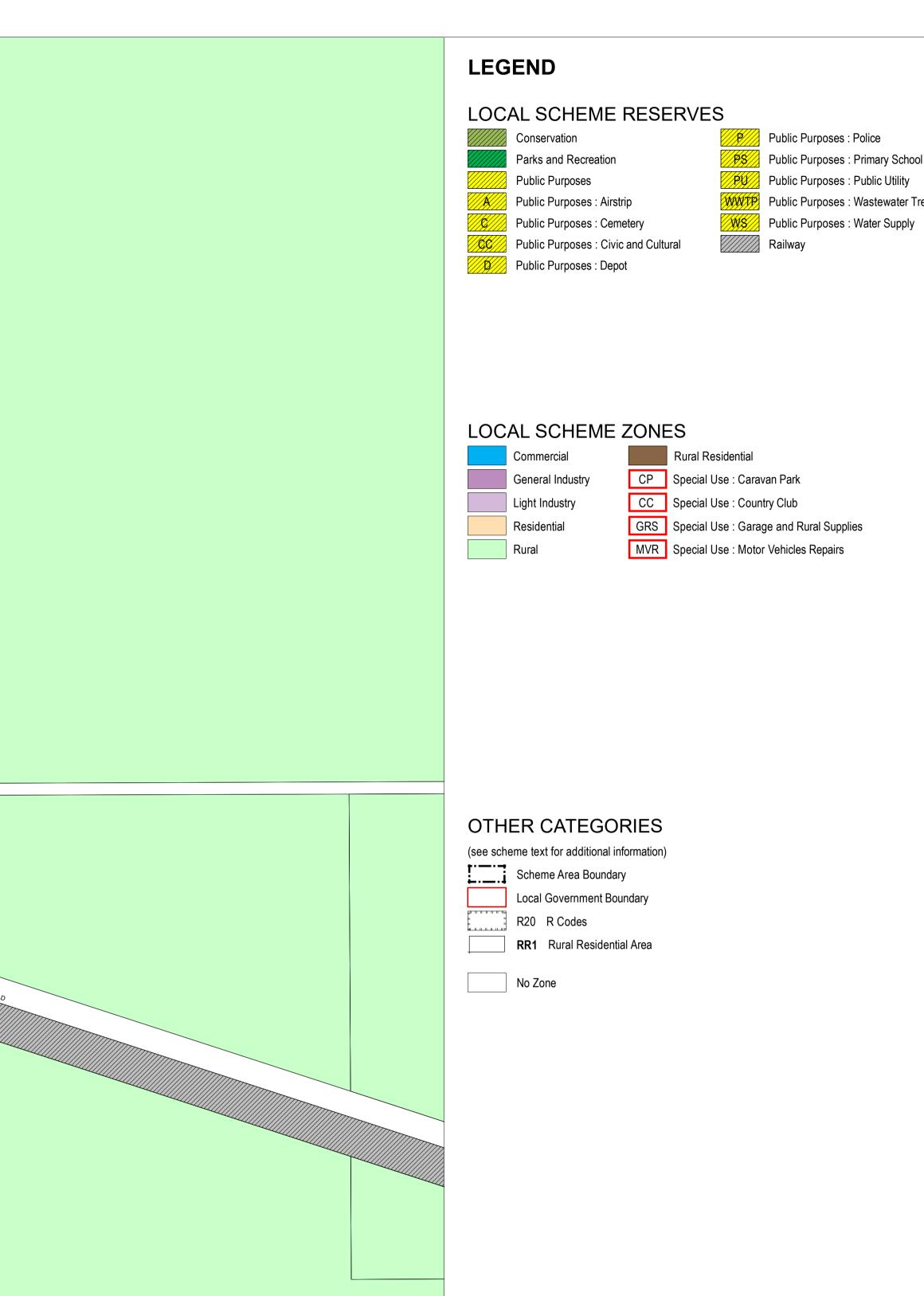


Shire of Mount Marshall

Local Planning Scheme No. 3

(District Scheme)





VERSION No 1

Shire of Mount Marshall

Local Planning Scheme No. 3 (District Scheme)

N	IAP OVERVIEW
-hp-5-	5 1
	2 ⁴⁴ 45

WHYTE ROAD

Authorised: T.Servaas

Plot Date: 10 October 2019

G.Gazette: Friday, 27 December 2013

Local Planning Scheme Map No. 9 of 9 MAP: Welbungin Townsite

Public Purposes : Primary School WWTP Public Purposes : Wastewater Treatment Plant