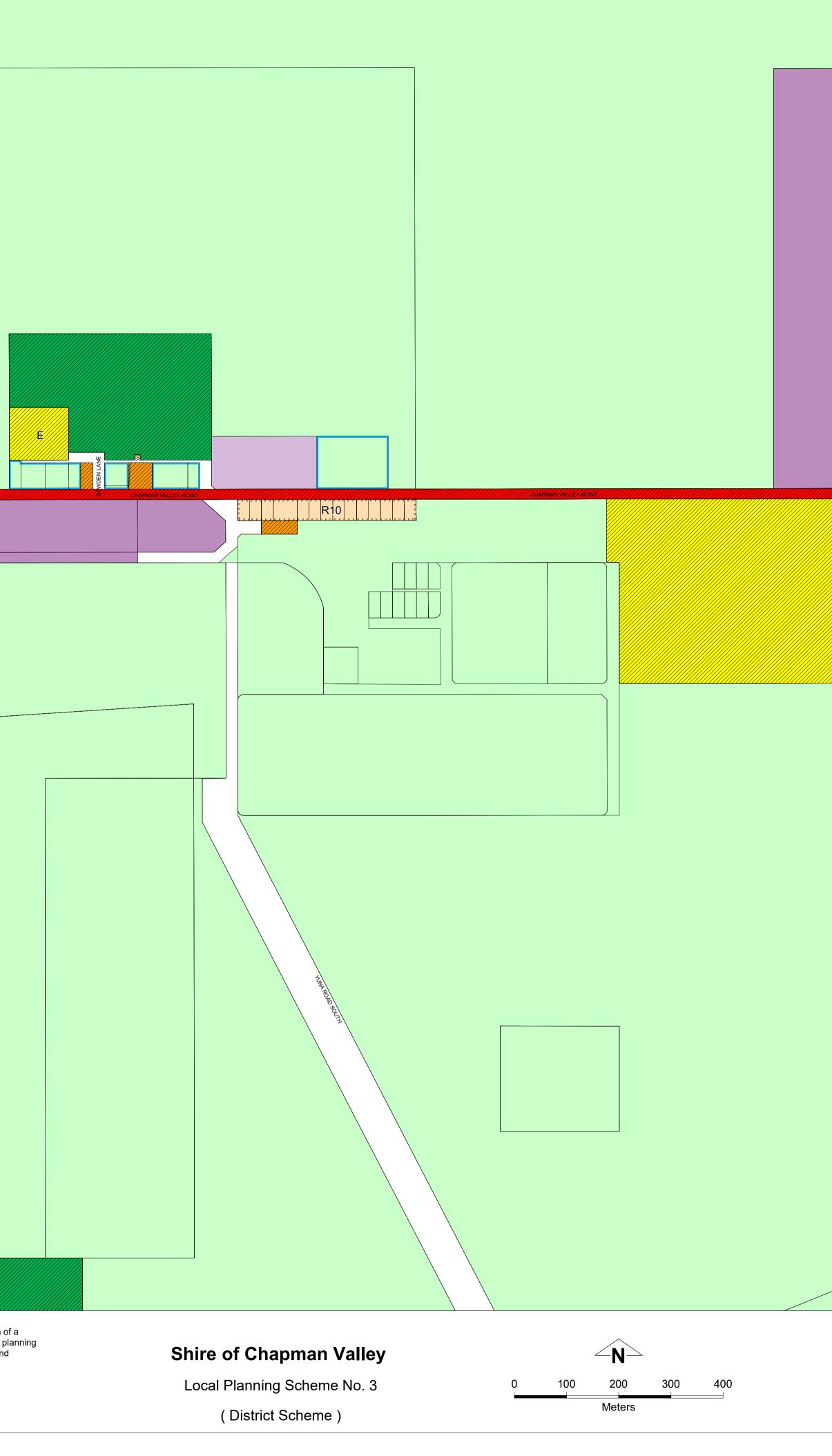



Department of **Planning**, Lands and Heritage

This electronic planning map has been prepared and made available for public inspection by the Western Australian Planning Commission pursuant to section 267B of the Planning and Development Act 2005. Whilst all care has been taken to accurately portray the original map, spatial data can be subject to modification over time. If you wish to use a copy of this map in any proceedings, a copy certified by the Commission (or its delegates) under section 267C is evidence of the contents of the electronic map or a part of the map.

If you have questions about the publication or certification of a map, or suspect any omissions or errors in this electronic planning map, please advise the Department of Planning, Lands and Heritage at spatialdata@dplh.wa.gov.au

Produced by Data Analytics, Department of Planning, Lands and Heritage. Base Information Supplied by the Western Australian Land Information Authority, SLIP 1180-2020-1





YUWA-TENINDEWA ROAD

LEGEND

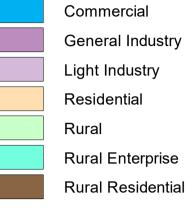
LOCAL SCHEME RESERVES



District Distributor Road Environmental Conservation Local Distributor Road Local Road


CE Cemetery Education

LOCAL SCHEME ZONES



Rural Smallholdings Rural Townsite Urban Development A Strategic Industry B Strategic Industry C Strategic Industry EC Urban Development

OTHER CATEGORIES

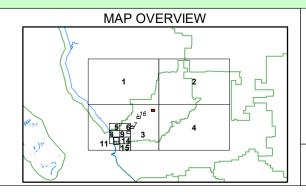


SCA3	Specia
No Zone	
Waterbodies	

VERSION No 1

Shire of Chapman Valley

Local Planning Scheme No. 3 (District Scheme)



Authorised: T.Servaas

Plot Date: 22 June 2023

G.Gazette: Tuesday, 23 July 2019

Local Planning Scheme Map No. 17 of 17 MAP: Yuna Townsite

Public Open Space Public Purposes

Emergency Services

Infrastructure Services

pecial Control Area - Public Drinking Water Source Area