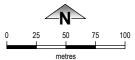


Kunawarritji Layout Plan 1 - Living Area **Amendment 10**

Features	production bore			
Land Administrat	tion			
	cauasue			
63	settlement layout (SL) lot & SL-lot number			
Exclusion Bound	ary (see Aboriginal Settlements Guideline)			
	drinking water source wellhead protection zone			
	industry			
	no-go area			
	power station			
Land Use				
road reserve	road, essential service distribution network			
residential	house, residential quarters			
visitor camping	camping ground, traditional law and culture			
community	child care premises, civic use, corrective institution, educational establishment, health care centre, worship building			
open space	agriculture - extensive, essential service distribution network, traditional law and culture			
rural	rural pursuit, agriculture - extensive, animal husbandry - intensive, agriculture - intensive, essential service distribution network			
recreation	recreation, essential service distribution network			
pedestrian access way	essential service distribution network, pedestrian access way			
drinking water source protection area	any use permitted under the Drinking Water Source Protection Plan			
waterway	$\operatorname{agriculture}-\operatorname{extensive},\operatorname{agriculture}-\operatorname{intensive},\operatorname{traditional}\operatorname{law}\operatorname{and}\operatorname{culture}$			
commercial	art centre, caravan park, motel, office, service station, shop, tourism accommodation			
industrial	fuel depot, industry, motor vehicle repair, storage, vehicle wrecking			
public utility	electricity supply, essential service distribution network, drinking water supply, wastewater disposal, telecommunications, rubbish disposal			



projection : MGA zone 51, GDA 94

This Layout Plan does not constitute development approval. It is the responsibility of the developer to ensure that all relevant consents, approvals, licences and clearances are in place prior to commencing physical works on the site. Organisations responsible for such matters may include land owner, local government, incorporated community council, native title representative body, native title prescribed body corporate, Aboriginal Cultural Materials Committee, Environmental Protection Authority, state and federal government departments, and other relevant regulatory authorities. Go to the <u>PlanWA interactive planning map</u> to view Layout Plans with other spatial layers.

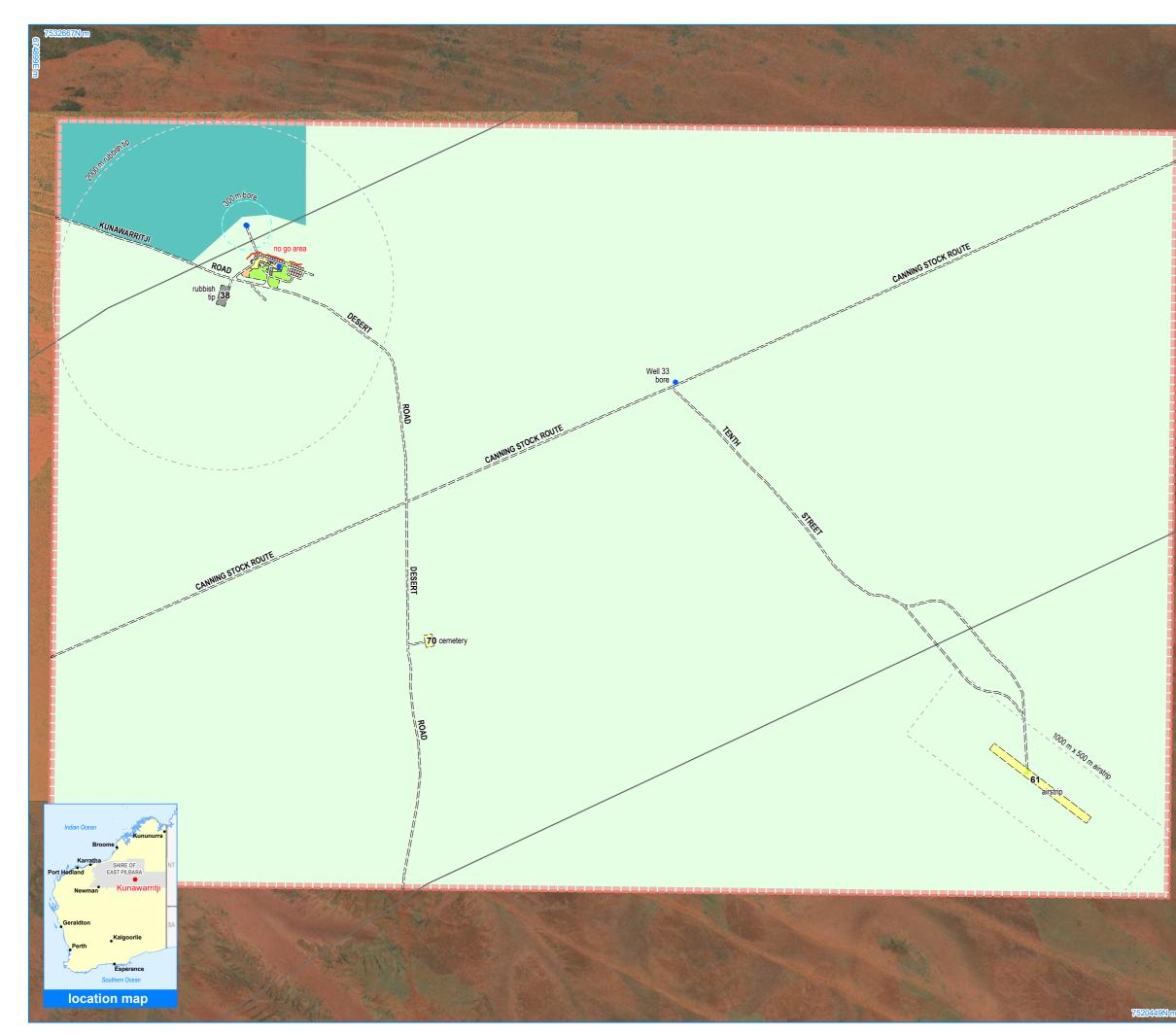
Base information and aerial imagery supplied by the Western Australian Land Information Authority SLIP 1180-2020-1. Cadastre date July 2023. March 2018 aerial image. Drinking water source protection area derived from the Kunawarritij Drinking Water Source Protection Plan May 2019, commissioned by the Dept. of Planning, Lands and Heritage. Settlement layout lots are not derived from calculated dimensions.

Map document : KunawarritjiLP1_Amd10.aprx Produced by Data Analytics, Department of Planning, Lands & Heritage on behalf of the Western Australian Planning Commission. © Western Australian Planning Commission 2023



Kunawarritji Layout Plan 1 Background Report

Layout Plan 1 endorsement				
Community	19 March 204			
Local Government	18 May 2004			
Traditional Owners	-			
WAPC	4 May 2004			
Amendment 7 endorsement				
WAPC	23 June 2023			



Kunawarritji Layout Plan 1 - Context

Amendment 10

Features



production bore

Land Administration

63	

cadastre lodged cadastre settlement zone settlement layout (SL) lot & SL-lot number

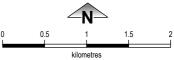
Exclusion Boundary

no-go area

drinking water source wellhead protection zone utility

Land Use

road reserve	road, essential service distribution network	
residential	house, residential quarters	
visitor camping	camping ground, traditional law and culture	
community	child care premises, civic use, corrective institution, educational establishment, health care centre, worship building	
open space	agriculture - extensive, essential service distribution network, traditional law and culture	
rural	rural pursuit, agriculture - extensive, animal husbandry - intensive, agriculture - intensive, essential service distribution network	
recreation	recreation, essential service distribution network	
pedestrian access way	essential service distribution network, pedestrian access way	
drinking water source protection area	any use permitted under the Drinking Water Source Protection Plan	
waterway	agriculture - extensive, agriculture - intensive, traditional law and culture	
commercial	art centre, caravan park, motel, office, service station, shop, tourism accommodation	
industrial	fuel depot, industry, motor vehicle repair, storage, vehicle wrecking	
public utility	electricity supply, essential service distribution network, drinking water supply, wastewater disposal, telecommunications, rubbish disposal	



projection : MGA zone 51, GDA 94

This Layout Plan does not constitute development approval. It is the responsibility of the developer to ensure that all relevant consents, approvals, licences and clearances are in place prior to commencing physical works on the site. Organisations responsible for such matters may include land owner, local government, incorporated community council, native title representative body, native title prescribed body corporate, Aboriginal Cultural Materials Committee, Environmental Protection Authority, state and federal government departments, and other relevant regulatory authorities. Go to the <u>PlanWA interactive planning map</u> to view Layout Plans with other spatial layers.

Base information and aerial imagery supplied by the Western Australian Land Information Authority SLIP 1180-2020-1. Cadastre date July 2023. March 2018 aerial image. Additional imagery sourced from Maxar. Drinking water source protection area derived from the Kunawarritij Drinking Water Source Protection Plan May 2019, commissioned by the Dept. of Planning, Lands and Heritage.

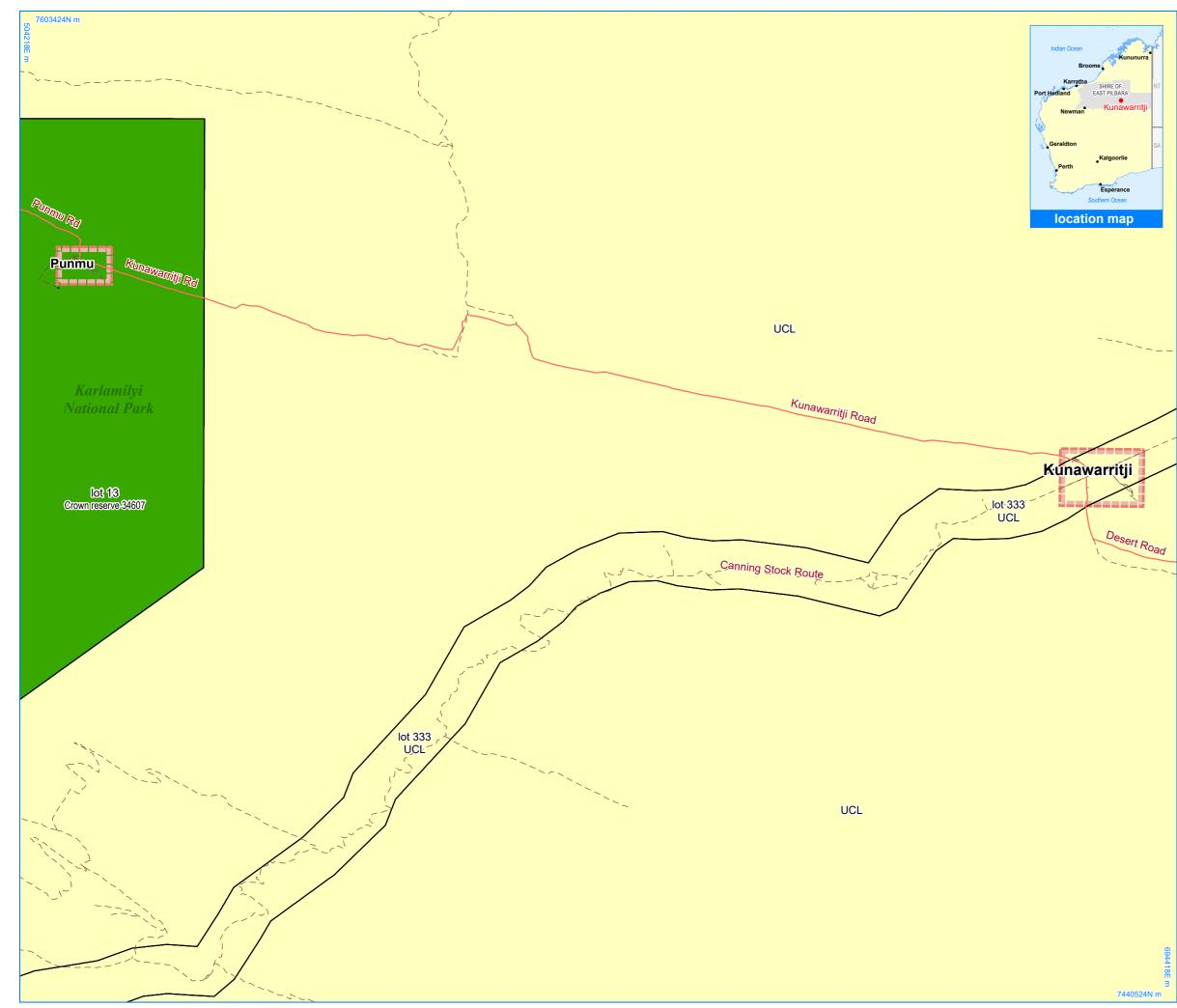
Settlement layout lots are not derived from calculated dimensions.

Settlement layout lots are not derived from calculated dimensions. Map document : KunawarritjiLP1_Amd10.aprx Produced by Data Analytics, Department of Planning, Lands & Heritage on behalf of the Western Australian Planning Commission. © Western Australian Planning Commission 2023





Layout Plan 1 endorsement				
19 March 204				
18 May 2004				
-				
4 May 2004				
Amendment 7 endorsement				
23 June 2023				



Kunawarritji Layout Plan 1 - Land Tenure **Amendment 10**

crown reserve		
crown reserve	- Aboriginal Lands Trust	
Department of B	iodiversity, Conservation & Attractions managed	
freehold		
leasehold		
other		
pastoral lease		
pastoral lease	- Aboriginal Lands Trust	
unallocated crov	vn land	
water reserve		
and Administration		
	cadastre	

La

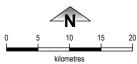
parameters.
Second Second
Lange and
l]

lodged cadastre private lease recommended settlement zone settlement zone settlement layout (SL) lot

Roads

•	
	 i

national highway state highway major road minor road track



projection : MGA zone 51, GDA 94

This Layout Plan does not constitute development approval. It is the responsibility of the developer to ensure that all relevant consents, approvals, licences and clearances are in place prior to commencing physical works on the site. Organisations responsible for such matters may include land owner, local government, incorporated community council, native title representative body, native title prescribed body corporate, Aboriginal Cultural Materials Committee, Environmental Protection Authority, state and federal government departments, and other relevant regulatory authorities. Go to the <u>PlanWA interactive planning map</u> to view Layout Plans with other spatial layers.

Base information supplied by the Western Australian Land Information Authority SLIP 1180-2020-1. Cadastre date July 2023. Settlement layout lots are not derived from calculated dimensions. Map document: KunawarritjiLP1_Amd10.aprx Produced by Data Analytics. Department of Planning, Lands & Heritage on behalf of the Western Australian Planning Commission. © Western Australian Planning Commission 2023



Layout Plan 1 endorsement				
Community	19 March 204			
Local Government	18 May 2004			
Traditional Owners	-			
WAPC	4 May 2004			
Amendment 7 endorsement				
WAPC	23 June 2023			

α