

GOVERNMENT OF WESTERN AUSTRALIA

Lands and Heritage

available for public inspection by the Western Australian Department of Planning, Planning Commission pursuant to section 267B of the Planning and Development Act 2005. Whilst all care has been taken to accurately portray the original map, spatial data can be subject to modification over time. If you wish to use a copy of this map in any proceedings, a copy certified by the Commission (or its delegates) under section 267C is evidence Base Information Supplied by the Western Australian of the contents of the electronic map or a part of the map.

This electronic planning map has been prepared and made

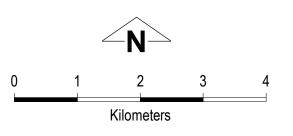
If you have questions about the publication or certification of a map, or suspect any omissions or errors in this electronic planning map, please advise the Department of Planning, Lands and Heritage at spatialdata@dplh.wa.gov.au


Produced by Data Analytics, Department of Planning, Lands and Heritage. Land Information Authority, SLIP 1180-2020-1

# Shire of Cranbrook

Town Planning Scheme No. 4

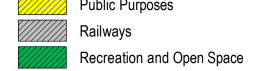
(District Scheme)





## LEGEND

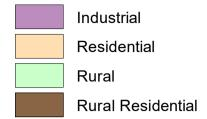




Public Purposes

Road State Forest

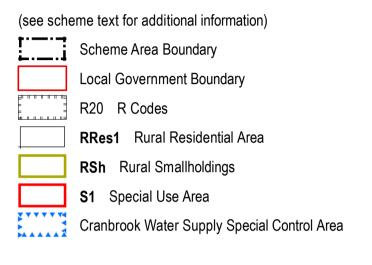
#### LOCAL SCHEME ZONES



Residential Rural



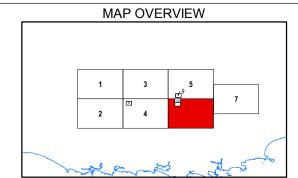
### OTHER CATEGORIES



VERSION No 1

## Shire of Cranbrook

Town Planning Scheme No. 4 (District Scheme)



Authorised: T.Servaas

Plot Date: 07 December 2018

G.Gazette: Tuesday, 6 July 2004

Town Planning Scheme Map No. 6 of 11 MAP: Cranbrook Locality South

Wastewater Treatment Plant Buffer SCA

No Zone