



Department of **Planning**, Lands and Heritage

This electronic planning map has been prepared and made available for public inspection by the Western Australian Planning Commission pursuant to section 267B of the Planning and Development Act 2005. Whilst all care has been taken to accurately portray the original map, spatial data can be subject to modification over time. If you wish to use a copy of this map in any proceedings, a copy certified by the Commission (or its delegates) under section 267C is evidence of the contents of the electronic map or a part of the map.

If you have questions about the publication or certification of a map, or suspect any omissions or errors in this electronic planning map, please advise the Department of Planning, Lands and Heritage at spatialdata@dplh.wa.gov.au

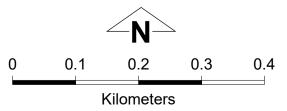
Produced by Data Analytics,

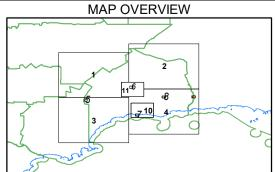
Department of Planning, Lands and Heritage. Base Information Supplied by the Western Australian Land Information Authority, SLIP 1180-2020-1



Shire of Ravensthorpe

Local Planning Scheme No. 6 (District Scheme)





Authorised: T.Servaas

Plot Date: 09 August 2023

G.Gazette: Tuesday, 11 July 2017

Local Planning Scheme Map No. 9 of 11 MAP: Munglinup Townsite

LEGEND

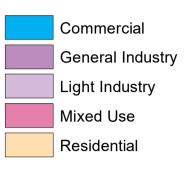
LOCAL SCHEME RESERVES



Environmental Conservation

CP//	Pι
CE/	Ρι
Æ	Pι
ÆS	Ρι
GS	Ρι
XS	Pι
M	Pι
	St

LOCAL SCHEME ZONES



Rural Rural Residential Rural Smallholdings Special Use Tourism

OTHER CATEGORIES

<u> </u>	Scheme Area Boundary	
	Local Government Boundary	
	R20 F	R Codes
	A1 A	dditional Uses
	SU1 Special Use Area	
	SCA1	Special Control Area - Infrastructure
	SCA2	Special Control Area - Development Control A
	SCA3	Special Control Area - Basic Raw Material
	SCA5	Special Control Area - General

No Zone

VERSION No 1

Shire of Ravensthorpe

Local Planning Scheme No. 6 (District Scheme)

Public Purposes : Car Park Public Purposes : Cemetery Public Purposes : Education Public Purposes : Emergency Services Public Purposes : Government Services Public Purposes : Infrastructure Services Public Purposes : Medical Services Strategic Infrastructure

Area/Plan