







Department of **Planning**, Lands and Heritage

This electronic planning map has been prepared and made available for public inspection by the Western Australian Planning Commission pursuant to section 267B of the Planning and Development Act 2005. Whilst all care has been taken to accurately portray the original map, spatial data can be subject to modification over time. If you wish to use a copy of this map in any proceedings, a copy certified by the Commission (or its delegates) under section 267C is evidence of the contents of the electronic map or a part of the map.

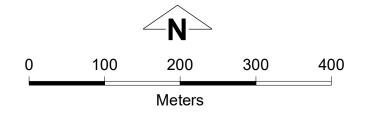
If you have questions about the publication or certification of a map, or suspect any omissions or errors in this electronic planning map, please advise the Department of Planning, Lands and Heritage at spatialdata@dplh.wa.gov.au

Produced by Data Analytics, Department of Planning, Lands and Heritage. Base Information Supplied by the Western Australian Land Information Authority, SLIP 1180-2020-1

# \_\_\_\_

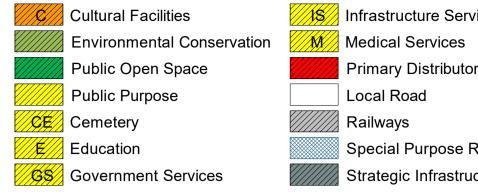
# Shire of Menzies

Local Planning Scheme No. 2 (District Scheme)



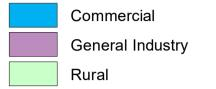
# LEGEND





## 18 Infrastructure Services Primary Distributor Road Local Road Railways Special Purpose Reserve Strategic Infrastructure

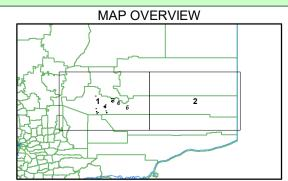
### LOCAL SCHEME ZONES



Rural Townsite Settlement Tourism

#### OTHER CATEGORIES

heme text for additional information)
Scheme Area Boundary
Local Government Boundary
R20 R Codes
A1 Additional Uses
SCA1 Special Control Area - Power Station
SCA2 Special Control Area - Water Supply Catchme
No Zone
Waterbodies



Authorised: T.Servaas

Plot Date: 10 August 2023

G.Gazette: Wednesday, 24 May 2023

Local Planning Scheme Map No. 15 of 16 MAP: Mulline Townsite

Shire of Menzies

Local Planning Scheme No. 2 (District Scheme)

ment