

Shire of Menzies



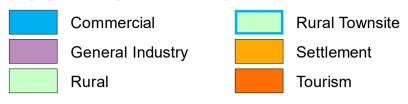
LOCAL SCHEME RESERVES

Cultural Facilities Infrastructure Services Environmental Conservation Medical Services Public Open Space Primary Distributor Road Public Purpose Local Road /////// Railways CE Cemetery

Education **GS** Government Services

Special Purpose Reserve Strategic Infrastructure

LOCAL SCHEME ZONES



OTHER CATEGORIES

(see scheme text for additional information) Scheme Area Boundary Local Government Boundary

R20 R Codes

A1 Additional Uses

SCA1 Special Control Area - Power Station

SCA2 Special Control Area - Water Supply Catchment

No Zone

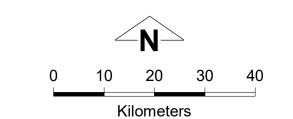
Waterbodies

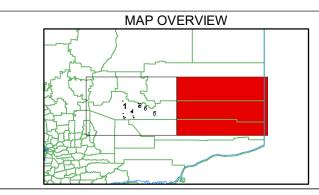


This electronic planning map has been prepared and made available for public inspection by the Western Australian Planning Commission pursuant to section 267B of the Planning and Development Act 2005. Whilst all care has been Heritage at spatialdata@dplh.wa.gov.au taken to accurately portray the original map, spatial data can be subject to modification over time. If you wish to use a copy of this map in any proceedings, a copy certified by the Commission (or its delegates) under section 267C is evidence of the contents of the electronic map or a part of the map.

If you have questions about the publication or certification of a map, or suspect any omissions or errors in this electronic planning map, please advise the Department of Planning, Lands and

Local Planning Scheme No. 2 Produced by Data Analytics, Department of Planning, Lands and Heritage. Base Information Supplied by the Western Australian (District Scheme) Land Information Authority, SLIP 1180-2020-1





Authorised: T.Servaas Plot Date: 10 August 2023

G.Gazette: Wednesday, 24 May 2023

Local Planning Scheme Map No. 2 of 16 MAP: Menzies East

Shire of Menzies

Local Planning Scheme No. 2

(District Scheme)