

Parnngurr Layout Plan 2 - Living Area **Amendment 7**

Features

production bore

Land Administration

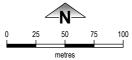
63 settlement layout (SL) lot & SL-lot number

Exclusion Boundary (see Aboriginal Settlements Guideline)

 chlorine gas storage
 drinking water source wellhead protection zone
 fuel storage
industry
 no-go area
 power station
 utility

I and I so

Land Use	
road reserve	road, essential service distribution network
residential	house, residential quarters
visitor camping	camping ground, traditional law and culture
community	child care premises, civic use, corrective institution, educational establishment, health care centre, worship building
open space	agriculture - extensive, essential service distribution network, traditional law and culture
rural	rural pursuit, agriculture - extensive, animal husbandry - intensive, agriculture - intensive, essential service distribution network
recreation	recreation, essential service distribution network
pedestrian access way	essential service distribution network, pedestrian access way
drinking water source protection area	any use permitted under the Drinking Water Source Protection Plan
waterway	agriculture - extensive, agriculture - intensive, traditional law and culture
commercial	art centre, caravan park, motel, office, service station, shop, tourism accommodation
industrial	fuel depot, industry, motor vehicle repair, storage, vehicle wrecking
public utility	electricity supply, essential service distribution network, drinking water supply, wastewater disposal, telecommunications, rubbish disposal



projection : MGA zone 51, GDA 94

This Layout Plan does not constitute development approval. It is the responsibility of the developer to ensure that all relevant consents, approvals, licences and clearances are in place prior to commencing physical works on the site. Organisations responsible for such matters may include land owner, local government, incorporated community council, native title representative body, native title prescribed body corporate, Aboriginal Cultural Materials Committee, Environmental Protection Authority, state and federal government departments, and other relevant regulatory authorities. Go to the <u>PlanWA interactive planning map</u> to view Layout Plans with other spatial layers.

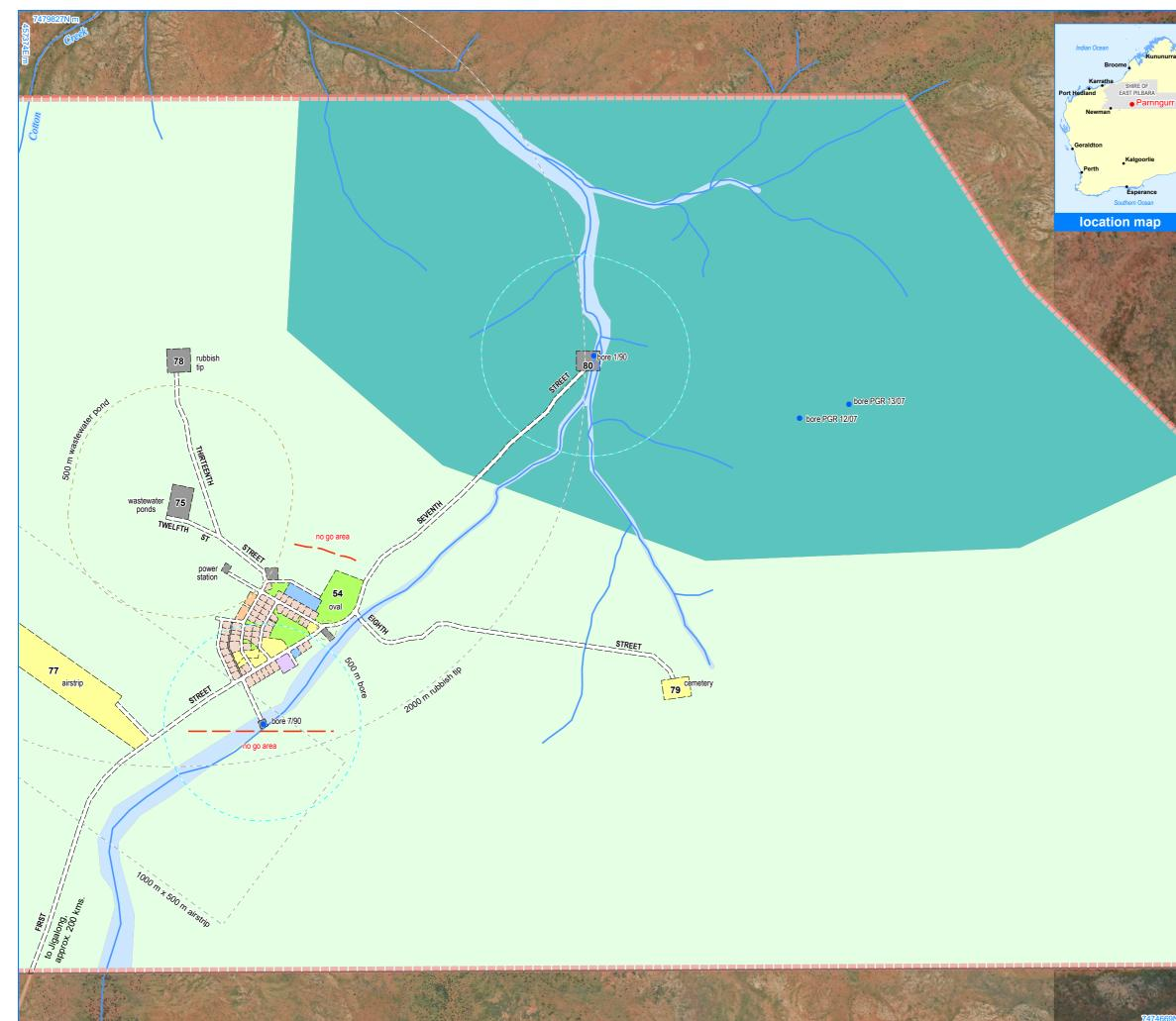
Base information and aerial imagery supplied by the Western Australian Land Information Authority SLIP 1180-2020-1. Cadastre date July 2023. March 2018 aerial image. Drinking water source protection area derived from the Parnngur Drinking Water Source Protection Plan May 2019, commissioned by the Dept of Planning, Lands and Heritage. Settlement layout lots are not derived from calculated dimensions.

Map document : ParingurtLP2_And7.aprx Produced by Data Analytics, Department of Planning, Lands & Heritage on behalf of the Western Australian Planning Commission. © Western Australian Planning Commission 2023



Parnngurr Layout Plan 2 Background Report

Layout Plan 2 endorsement			
Community	18 April 2007		
Local Government	30 March 2007		
Traditional Owners	-		
WAPC	4 December 2007		
Amendment 7	endorsement		
WAPC	23 June 2023		



Parnngurr Layout Plan 2 - Context Amendment 7

Features

production bore watercourse

Land Administration

a na
63

cadastre settlement zone settlement layout (SL) lot & SL-lot number

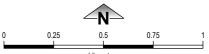
Exclusion Boundary

-	-	-	-	-	—	-
-		-	-	-	-	_
_	-	_	_	-		-
_	-	_	_	-		-

drinking water source wellhead protection zone no-go area utility wastewater

Land Use

road reserve	road, essential service distribution network
residential	house, residential quarters
visitor camping	camping ground, traditional law and culture
community	child care premises, civic use, corrective institution, educational establishment, health care centre, worship building
open space	agriculture - extensive, essential service distribution network, traditional law and culture
rural	rural pursuit, agriculture - extensive, animal husbandry - intensive, agriculture - intensive, essential service distribution network
recreation	recreation, essential service distribution network
pedestrian access way	essential service distribution network, pedestrian access way
drinking water source protection area	any use permitted under the Drinking Water Source Protection Plan
waterway	agriculture - extensive, agriculture - intensive, traditional law and culture
commercial	art centre, caravan park, motel, office, service station, shop, tourism accommodation
industrial	fuel depot, industry, motor vehicle repair, storage, vehicle wrecking
public utility	electricity supply, essential service distribution network, drinking water supply, wastewater disposal, telecommunications, rubbish disposal



kilometres

projection : MGA zone 51, GDA 94

This Layout Plan does not constitute development approval. It is the responsibility of the developer to ensure that all relevant consents, approvals, licences and clearances are in place prior to commencing physical works on the site. Organisations responsible for such matters may include land owner, local government, incorporated community council, native title representative body, native title prescribed body corporate, Aboriginal Cultural Materials Committee, Environmental Protection Authority, state and federal government departments, and other relevant regulatory authorities. Go to the <u>PlanWA interactive planning map</u> to view Layout Plans with other spatial layers.

Base information and aerial imagery supplied by the Western Australian Land Information Authority SLIP 1180-2020-1. Cadastre date July 2023. March 2018 aerial image. Additional imagery sourced from Esri, DigitalGlobe, Geoeye, Earthstar Geographics, AeroGRID, CNES/Airbus DS, and IGN. Drinking water source protection area derived from the Parnngurr Drinking Water Source

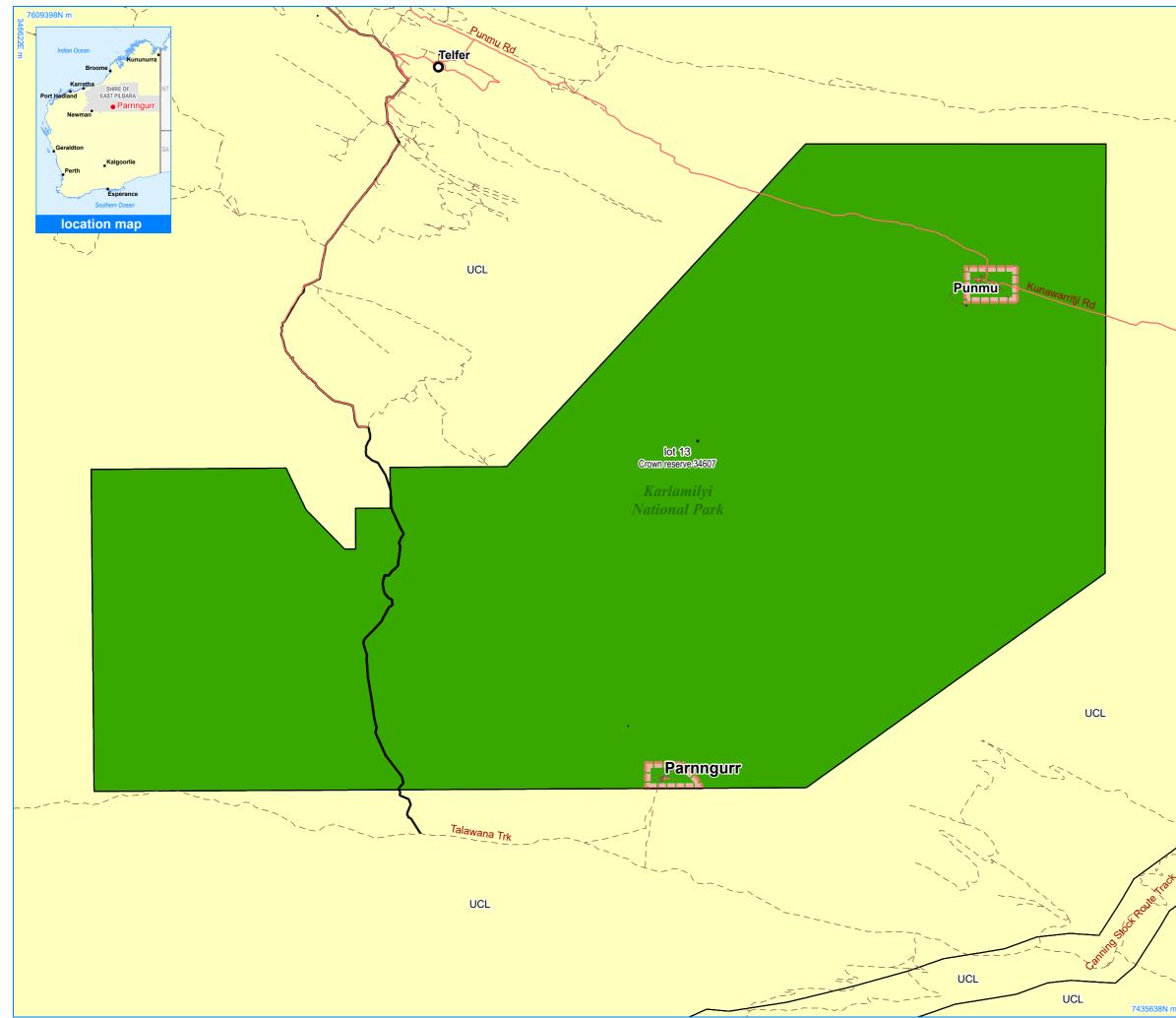
Dinking water source protection area derived from the Parnngurr Drinking Water Source Protection Plan May 2019, commissioned by the Dept of Planning, Lands and Heritage. Settlement layout lots are not derived from calculated dimensions. Man document: Demonsult P2, 2007

Map document : Parnngurt.P2_Amd7.aprx Produced by Data Analytics, Department of Planning, Lands & Heritage on behalf of the Western Australian Planning Commission. © Western Australian Planning Commission 2023

> Western Australian Planning Commission

Layout Plan 2 endorsement			
Community	18 April 2007		
Local Government	30 March 2007		
Traditional Owners	-		
WAPC	4 December 2007		
Amendment 7 endorsement			
WAPC	23 June 2023		





Parnngurr Layout Plan 2 - Land Tenure Amendment 7

l and '	Tenure			
	own reserve			
cro	own reserve	- Aboriginal I	_ands Trust	
De	epartment of B	iodiversity, Co	nservation & Attractions r	nanaged
fre	ehold			
lea	asehold			
oth	ner			
pa	storal lease			
	storal lease	- Aboriginal I	ande Truet	
	allocated crow	-		
		/n land		
Wa	ater reserve			
and	Administra	tion		
	Aunimistra	cadastre		
1		lodged cada	stre	
1		private lease		
- ē	7775	recommend	ed settlement zone	
Ē.	1222	settlement z	one	
[]	settlement la	ayout (SL) lot	
Roads	\$	national high	way	
		state highwa	•	
_		major road	-)	
_		, minor road		
_		track		
			\rightarrow	
	0	5 10	0 15 20	
		kilom		
		projection : MGA	zone 51, GDA 94	
It is the and cle Organis incorpor body co state a	earances are in ations responsible rated community o prorate, Aboriginal nd federal govern	developer to ensur place prior to for such matters council, native title Cultural Materials iment departments	ment approval. e that all relevant consents, approv commencing physical works o may include land owner, local representative body, native title Committee, Environmental Protecti s, and other relevant regulatory to view Layout Plans with other spa	n the site. government, e prescribed on Authority, authorities.
			tralian Land Information Authority alculated dimensions.	
Produce the Wes	cument : Parnngurrl ed by Data Analytics stern Australian Plar ern Australian Plann	s, Department of Planning Commission.	anning, Lands & Heritage on behalf 123	of
			sterin	
		NE Pla	stralian nning mmission	
Layout Plan 2 endorsement				
	Com	munity	18 April 2007	
		overnment	30 March 2007	
		al Owners	- 4 December 2007	
			endorsement	

23 June 2023

WAPC