



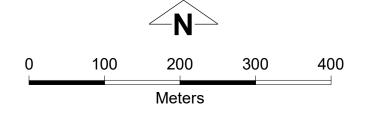
Department of Planning, Lands and Heritage This electronic planning map has been prepared and made available for public inspection by the Western Australian Planning Commission pursuant to section 267B of the *Planning and Development Act 2005.* Whilst all care has been taken to accurately portray the original map, spatial data can be subject to modification over time. If you wish to use a copy of this map in any proceedings, a copy certified by the Commission (or its delegates) under section 267C is evidence of the contents of the electronic map or a part of the map. If you have questions about the publication or certification of a map, or suspect any omissions or errors in this electronic planning map, please advise the Department of Planning, Lands and Heritage at spatialdata@dplh.wa.gov.au


© 2023 Western Australian Land Information Authority Location information data licensed from Western Australian Land Information Authority (WALIA) trading as Landgate. Copyright in the location information data remains with WALIA. WALIA does not warrant the accuracy or completeness of the location information data or its suitability for any particular purpose.

Produced by Data Analytics, Department of Planning, Lands and Heritage.

Shire of Broome

Local Planning Scheme No. 7 (District Scheme)






LEGEND

LOCAL SCHEME RESERVES





LOCAL SCHEME ZONES





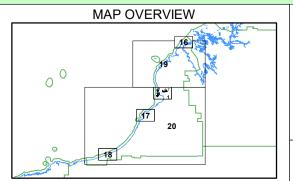
OTHER CATEGORIES (see scheme text for additional information)

(
	Scheme Boundary
	Local Government Boundary
A1	Additional uses
R1	Restricted uses
SU1	Special use area
R20	R Codes
SCA1	Existing Broome international airport environs
SCA2	Future Broome international airport environs
SCA3	Essential service buffer area
SCA4	Flood prone land
SCA5	Public drinking water protection area
SCA6	Drainage aquifer recharge areas
SCA7	Landscape protection areas
SCA8	Aboriginal communities
SCA9	Coastal hazard risk area
	Oceans/Waterways

VERSION No 1

Shire of Broome

Local Planning Scheme No. 7 (District Scheme)



Authorised: T.Servaas

Plot Date: 20 October 2023

G.Gazette: Thursday, 28 September 2023

Local Planning Scheme Map No. 5 of 20 MAP: Skuthorpe Roebuck Locality