

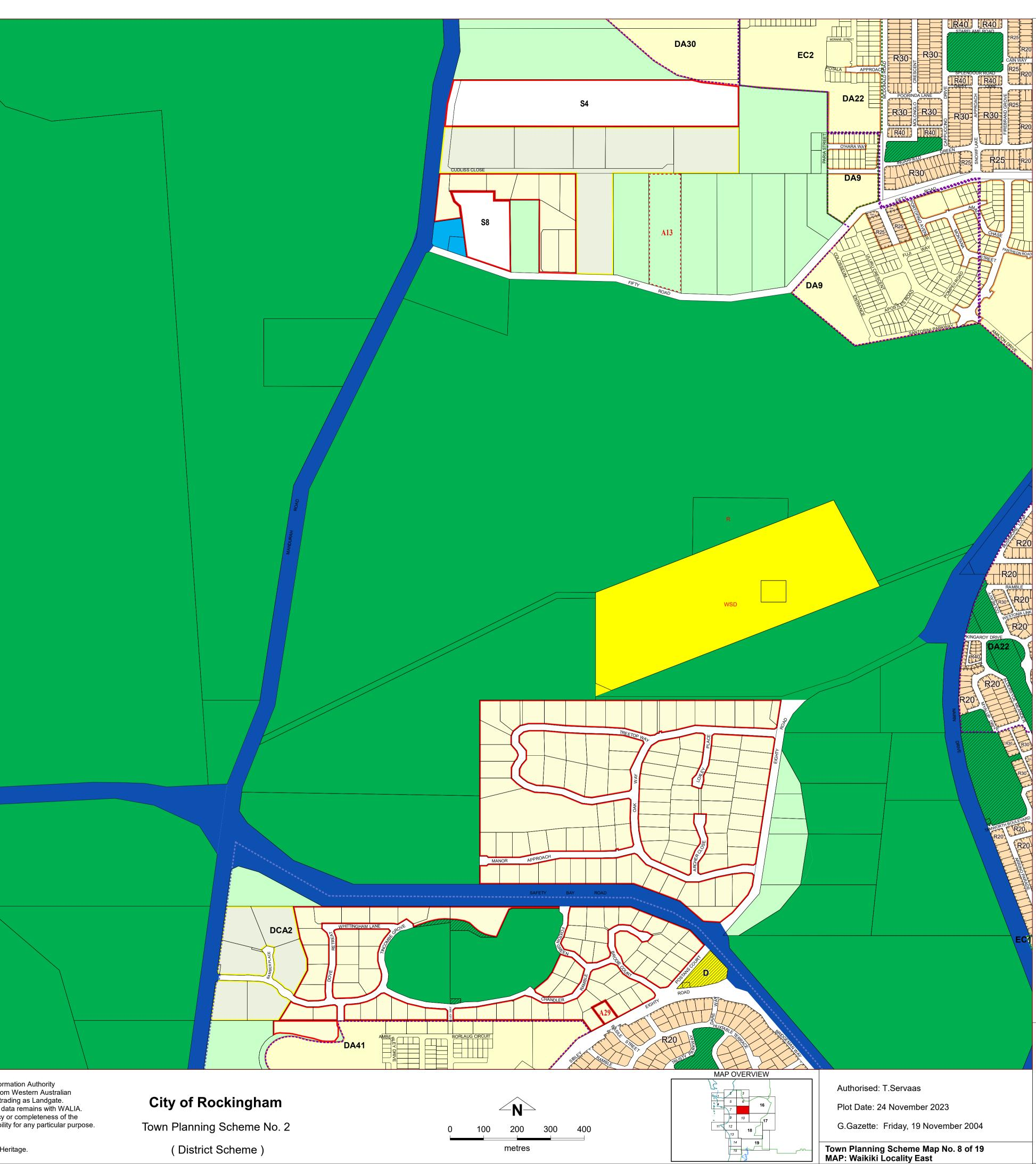
SAFETY BAY ROAD

12 GOVERNMENT OF WESTERN AUSTRALIA

Department of Planning, Lands and Heritage This electronic planning map has been prepared and made available for public inspection by the Western Australian Planning Commission pursuant to section 267B of the *Planning and Development Act 2005.* Whilst all care has been taken to accurately portray the original map, spatial data can be subject to modification over time. If you wish to use a copy of this map in any proceedings, a copy certified by the Commission (or its delegates) under section 267C is evidence of the contents of the electronic map or a part of the map. If you have questions about the publication or certification of a map, or suspect any omissions or errors in this electronic planning map, please advise the Department of Planning, Lands and Heritage at spatialdata@dplh.wa.gov.au

© 2023 Western Australian Land Information Authority Location information data licensed from Western Australian Land Information Authority (WALIA) trading as Landgate. Copyright in the location information data remains with WALIA. WALIA does not warrant the accuracy or completeness of the location information data or its suitability for any particular purpose.

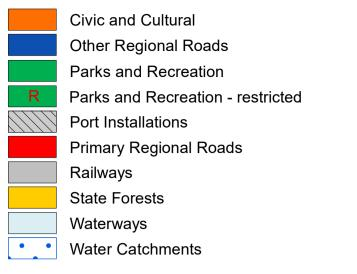
Produced by Data Analytics, Department of Planning, Lands and Heritage.

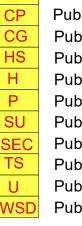




# LEGEND

### **REGION SCHEME RESERVES (MRS)**





## LOCAL SCHEME RESERVES

Civic and Cultural	
Civic and Cultural : Community Buildings	
Civic and Cultural : Family Centre	
Civic and Cultural : Hall	
Civic and Cultural : Infant Health Clinic	
Civic and Cultural : Library	WST
Local Roads	
	Civic and Cultural : Community Buildings Civic and Cultural : Family Centre Civic and Cultural : Hall Civic and Cultural : Infant Health Clinic Civic and Cultural : Library

#### LOCAL SCHEME ZONES

LOCAL SCHEME ZONES				
	Commercial			
	Community purposes			
AP	Community Purposes : Aged Persons Accommodations			
СМ	Community Purposes : Child Minding Centre			
СН	Community Purposes : Church			
FS	Community Purposes : Fire Station			
HI	Community Purposes : Historical Site			
H	Community Purposes : Hospital			
NH	Community Purposes : Nursing Home			
	Community Purposes : Nursing Home/Aged Persons Accommodation			
PS	Community Purposes : Primary School			
PS/HS	Community Purposes : Primary School/High School			
RI	Community Purposes : Religious Institution			
su	Community Purposes : Special Use			
YC	Community Purposes : Youth Camp			
	Development			
	District Town Centre			

### OTHER CATEGORIES

<u> </u>	Scheme Area Boundary		
	Local Government Boundary		
	R20	R Codes	
	A1	Additional Uses	
	S1	Special Use Area	
	DA1	Development Area	
	DCA1	Development Contribution Area No.1	
	DCA2	Development Contribution Area No.2	
	EC1	Environmental Conditions	
	Primar	y Centre Boundary	
	No Zor	ie	

VERSION No 1

# City of Rockingham

Town Planning Scheme No. 2 (District Scheme)

	Public Purposes
CP	Public Purposes - Car Park
CG	Public Purposes - Commonwealth Government
HS	Public Purposes - High School
Н	Public Purposes - Hospital
Р	Public Purposes - Prison
SU	Public Purposes - Special Uses
SEC	Public Purposes - State Energy Commission
TS	Public Purposes - Technical School
U	Public Purposes - University
WSD	Public Purposes - Water Authority of WA

Public Open Space

- Public purposes Public Purposes : Cemetery Public Purposes : Drain
- Public Purposes : Primary School
- Public Purposes : Telecom
- Public Purposes : Water Corporation

General Industry Light Industry Port Kennedy Business Enterprise Primary Centre Campus Primary Centre City Centre Primary Centre City Living Primary Centre Urban Living Primary Centre Urban Village Primary Centre Waterfront Village Residential Rural Service Commercial Special Commercial Special Industry Special Residential Special Rural Special Use