

This Layout Plan does not constitute development approval. It is the responsibility of the developer to ensure that all relevant consents, approvals, licences and clearances are in place prior to commencing physical works on the site. Organisations responsible for such matters may include land owner, local government, incorporated community council, native title representative body, native title prescribed body corporate, Aboriginal Cultural Materials Committee, Environmental Protection Authority, state and federal government departments, and other Authority, state and federal government departments, and other relevant regulatory authorities.

Go to the PlanWA interactive planning map to view

Layout Plan 1 endorsement		
Community	8 September 2023	
Local Government	25 July 2023	
Traditional Owners	8 September 2023	
WAPC:	24 November 2023	

## metres projection: MGA zone 52, GDA 94

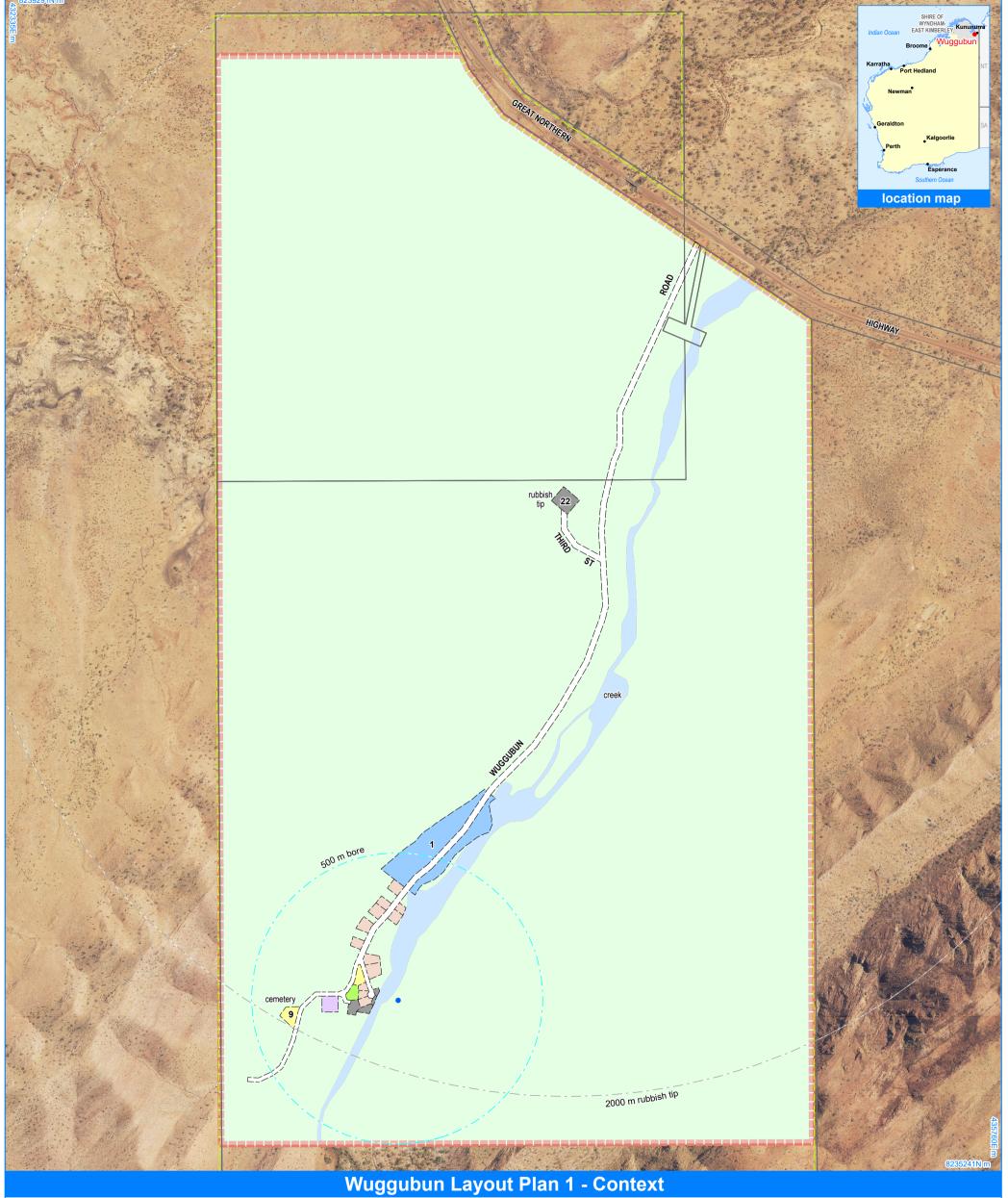
### Wuggubun Layout Plan 1 Background Report

© 2023 Western Australian Land Information Authority Location information data licensed from Western Australian Land Information Authority (WALIA) trading as Landgate. Copyright in the location information data remains with WALIA. WALIA does not warrant the accuracy or completeness of the location information and aerial imagery supplied by the Western Australian Land Information Authority SLIP 1447-2023-1.
Cadastre, November 2023. Aerial image, October 2019.
Settlement layout lots are not derived from calculated dimensions.
Map document: 'WuggubunLP1.aprx
Produced by Data Analytics, Department of Planning, Lands & Heritage on behalf of the Western Australian Planning Commission.

© Western Australian Planning Commission 2023

visitor camping	visitor camping camping ground, traditional law and culture	
community	child care premises, civic use, corrective institution, educational establishment, health care centre, worship building	
open space	agriculture - extensive, essential service distribution network, traditional law and culture	
rural	rural pursuit, agriculture - extensive, animal husbandry - intensive, agriculture - intensive, essential service distribution network	
recreation	recreation, essential service distribution network	
pedestrian access way	essential service distribution network, pedestrian access way	
drinking water source protection area		
waterway	agriculture – extensive, agriculture – intensive, traditional law and culture	
commercial	art centre, caravan park, motel, office, service station, shop, tourism accommodation	
industrial	fuel depot, industry, motor vehicle repair, storage, vehicle wrecking	
public utility	electricity supply, essential service distribution network, drinking water supply, wastewater disposal, telecommunications, rubbish disposal	

	bore			
Land Administration				
	cadastre			
	lodged cadastre			
	private lease			
77775	recommended settlement zone			
0.0000	settlement zone			
63	settlement layout (SL) lot & SL-lot number			
Exclusion Boundary (see Aboriginal Settlements Guideline)				
	drinking water source wellhead protection zone			
	industry			
	power station			
	utility			



Land Use

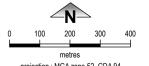


This Layout Plan does not constitute development approval. Inis Layout Plan does not constitute development approval. It is the responsibility of the developer to ensure that all relevant consents, approvals, licences and clearances are in place prior to commencing physical works on the site. Organisations responsible for such matters may include land owner, local government, incorporated community council, native title representative body, native title prescribed body corporate, Aboriginal Cultural Materials Committee, Environmental Protection Authority, etche and federal government departments, and other Authority, state and federal government departments, and other relevant regulatory authorities.

Go to the PlanWA interactive planning map to view

Layout Plans with other spatial layers.

Layout Plan 1	endorsement
Community	8 September 2023
Local Government	25 July 2023
Traditional Owners	8 September 2023
WAPC.	24 November 2023



© 2023 Western Australian Land Information Authority Location information data licensed from Western Australian Land Information Authority (WALIA) data licensed from Western Australian Land Information Authority (WALIA) trading as Landgate. Copyright in the location information data remains with WALIA. WALIA does not warrant the accuracy or completeness of the location information data or its suitability for any particular purpose. Base information and aerial imagery supplied by the Western Australian Land Information Authority SLIP 1447-2023-1. Cadastre, November 2023. Aerial image, Cotober 2019. Settlement Layut Ids are not derived from calculated dimensions.

Settlement layout lots are not derived from calculated dimensions. Map document: WuggubunLP1.aprv. Produced by Data Analytics, Department of Planning, Lands & Heritage on behalf of the Western Australian Planning Commission. © Western Australian Planning Commission 2023

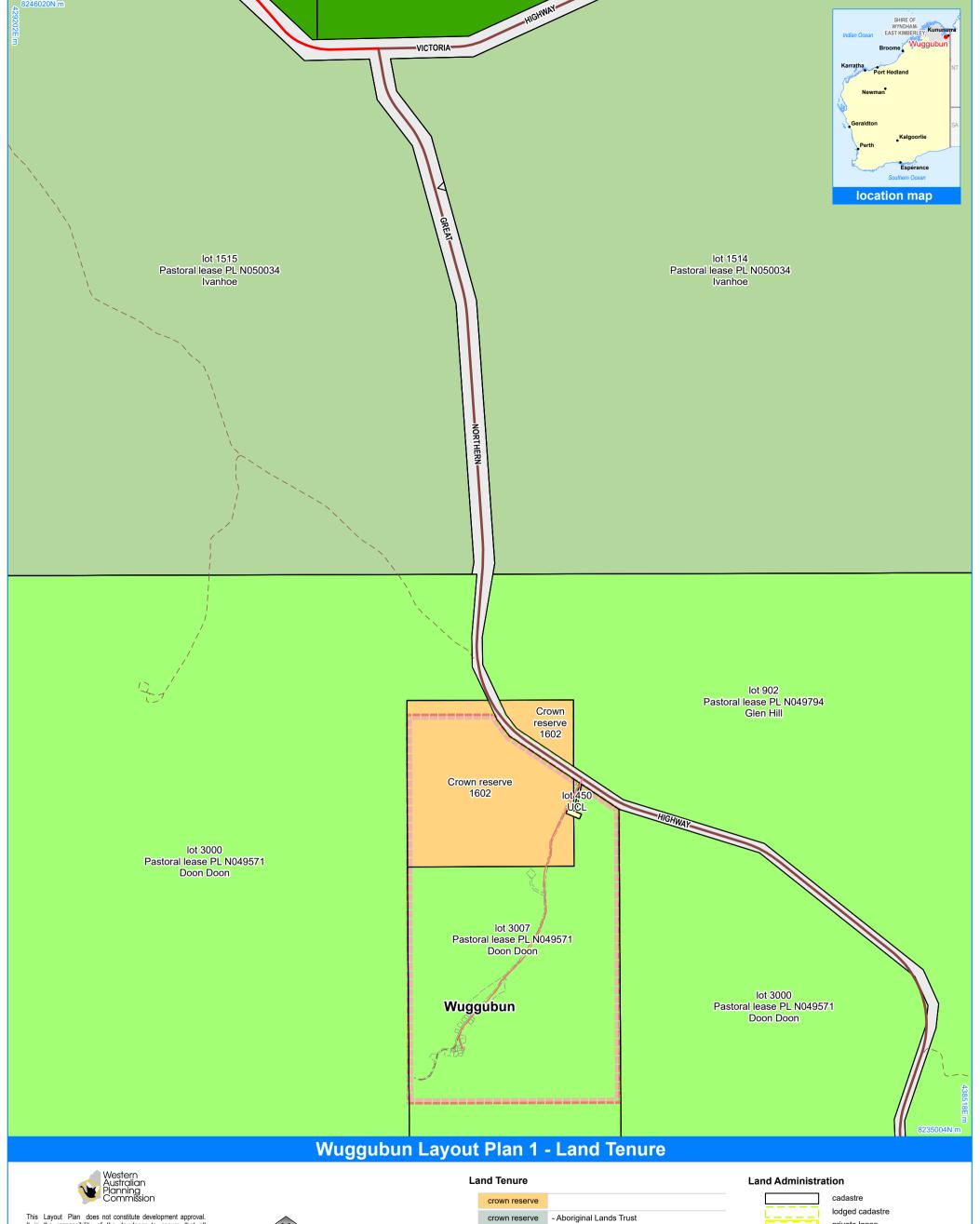
### road reserve road, essential service distribution network residential house, residential quarters visitor camping camping ground, traditional law and culture community child care premises, civic use, corrective institution, educational establishment, health care centre, worship building open space agriculture - extensive, essential service distribution network, traditional law and culture rural pursuit, agriculture - extensive, animal husbandry - intensive, agriculture - intensive, essential service distribution network rural recreation, essential service distribution network pedestrian access way essential service distribution network, pedestrian access way any use permitted under the Drinking Water Source Protection Plan waterway agriculture – extensive, agriculture – intensive, traditional law and culture art centre, caravan park, motel, office, service station, shop, tourism accommodation industrial fuel depot, industry, motor vehicle repair, storage, vehicle wrecking public utility electricity supply, essential service distribution network, drinking water supply, wastewater disposal, telecommunications, rubbish disposal

# Land Exclus

**Features** 

•	Dole			
Administration				
	cadastre			
	lodged cadastre			
	private lease			
	recommended settlement zone			
	settlement zone			
63	settlement layout (SL) lot & SL-lot number			
sion Boundary				
	drinking water source wellhead protection a			

utility

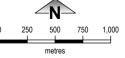




This Layout Plan does not constitute development approval. It is the responsibility of the developer to ensure that all relevant consents, approvals, licences and clearances are in place prior to commencing physical works on the site. Organisations responsible for such matters may include land owner, local government, incorporated community council, native title representative body, native title prescribed body corporate, Aboriginal Cultural Materials Committee, Environmental Protection Authority, state and federal government departments, and other Authority, state and federal government departments, and other relevant regulatory authorities.

Go to the PlanWA interactive planning map to view

Layout Plan 1	endorsement
Community	8 September 2023
Local Government	25 July 2023
Traditional Owners	8 September 2023
WAPC	24 November 2023



© 2023 Western Australian Land Information Authority Location information data licensed from Western Australian Land Information Authority (WALIA) trading as Landgate. Copyright in the location information data remains with WALIA. WALIA does not warrant the accuracy or completeness of the location information data or its suitability for any particular purpose.

Base information and aerial imagery supplied by the Western Australian Land Information Authority SLIP 1447-2023-1. Cadastre, November 2023.

Settlement Layut Ids are not derived from calculated dimensions.

Settlement layout lots are not derived from calculated dime

Map document : WuggubunLP1.aprx
Produced by Data Analytics, Department of Planning, Lands & Heritage on behalf of the Western Australian Planning Commission. © Western Australian Planning Commission 2023

### Department of Biodiversity, Conservation & Attractions managed leasehold other pastoral lease pastoral lease - Aboriginal Lands Trust unallocated crown land water reserve



private lease recommended settlement zone settlement zone settlement layout (SL) lot

### Roads



national highway state highway major road minor road track