

Department of **Planning**, Lands and Heritage

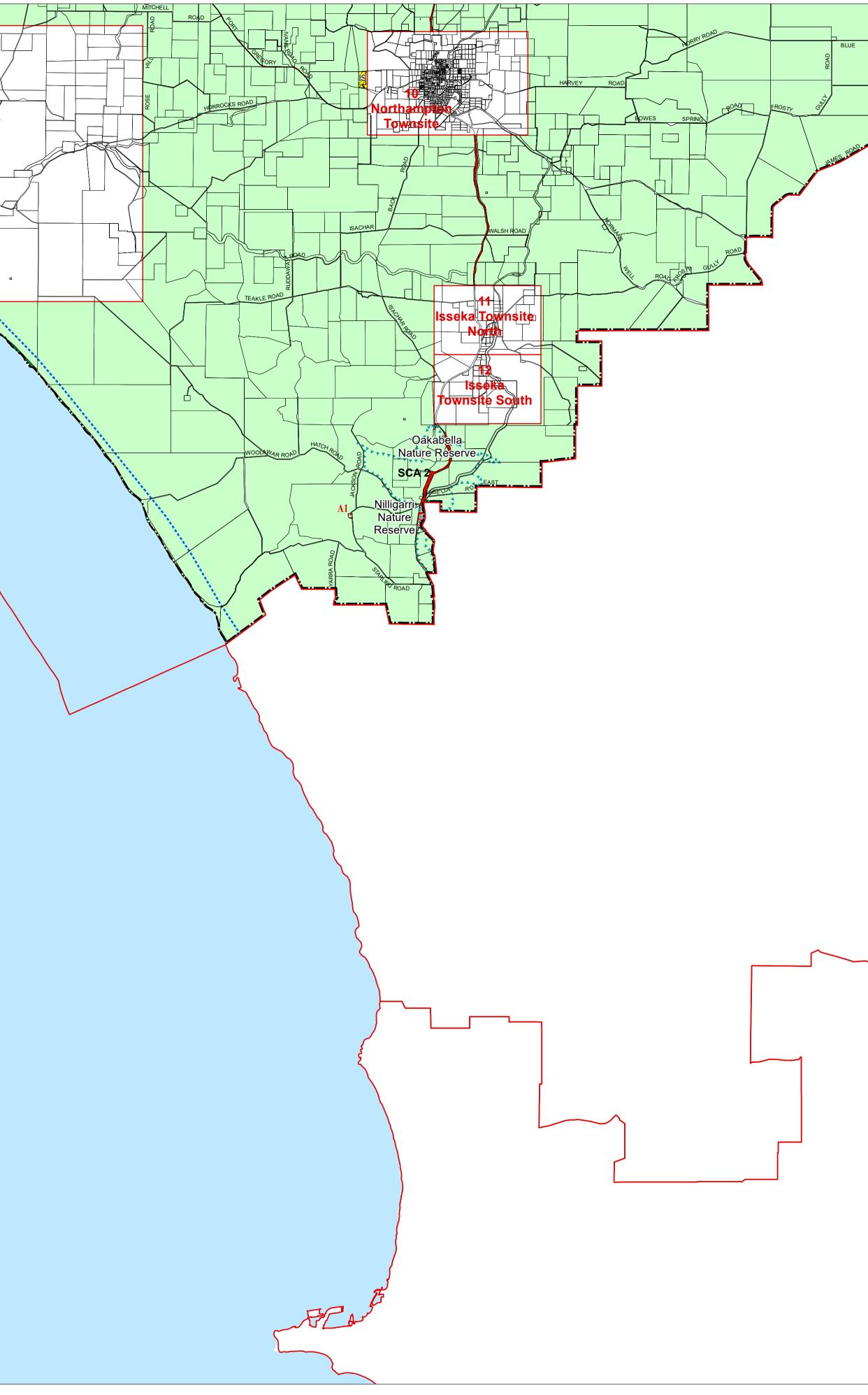
This electronic planning map has been prepared and made available for public inspection by the Western Australian Planning Commission pursuant to section 267B of the *Planning and Development Act 2005.* Whilst all care has been taken to accurately portray the original map, spatial data can be subject to modification over time. If you wish to use a copy of this map in any proceedings, a copy certified by the Commission (or its delegates) under section 267C is evidence of the contents of the electronic map or a part of the map. If you have questions about the publication or certification of a map, or suspect any omissions or errors in this electronic planning map, please advise the Department of Planning, Lands and Heritage at spatialdata@dplh.wa.gov.au

© 2023 Western Australian Land Information Authority Location information data licensed from Western Australian Land Information Authority (WALIA) trading as Landgate. Copyright in the location information data remains with WALIA. WALIA does not warrant the accuracy or completeness of the location information data or its suitability for any particular purpose.

SCA 3

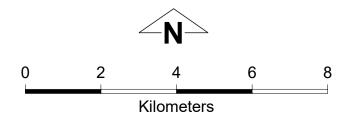
14 Horrocks Locality Surrounds

Produced by Data Analytics, Department of Planning, Lands and Heritage.



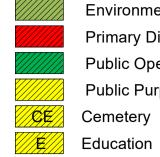
Shire of Northampton

Local Planning Scheme No. 10 (District Scheme)



LEGEND

LOCAL SCHEME RESERVES




Environmental Conservation Reserve Primary Distributor Road Public Open Space Public Purposes CE Cemetery



LOCAL SCHEME ZONES



Caravan, Camping and Cabin Commercial General industry Residential



OTHER CATEGORIES

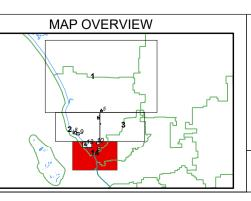
(see sc	heme text for additional information)
[]	Scheme Area Boundary
	Local Government Boundary
	R20 R Codes
	A1 Additional Uses
	S1 Special Use Area
	SCA1 Coastal Planning and Management

SCA6 Horrocks Development Area SCA2 Moresby Range Landscape Protection SCA3 Public Drinking Water Source Protection **SCA4** Town Centre Conservation SCA5 Wastewater Treatment Plant - Buffer No Zone Waterbodies

VERSION No 1

Shire of Northampton

Local Planning Scheme No. 10 (District Scheme)



Authorised: T.Servaas

Plot Date: 05 January 2024

G.Gazette: Friday, 6 January 2012

Local Planning Scheme Map No. 4 of 14 MAP: Northampton Locality South

Emergency Services **GS** Government Services Heritage

Infrastructure Services Medical Services