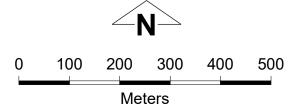
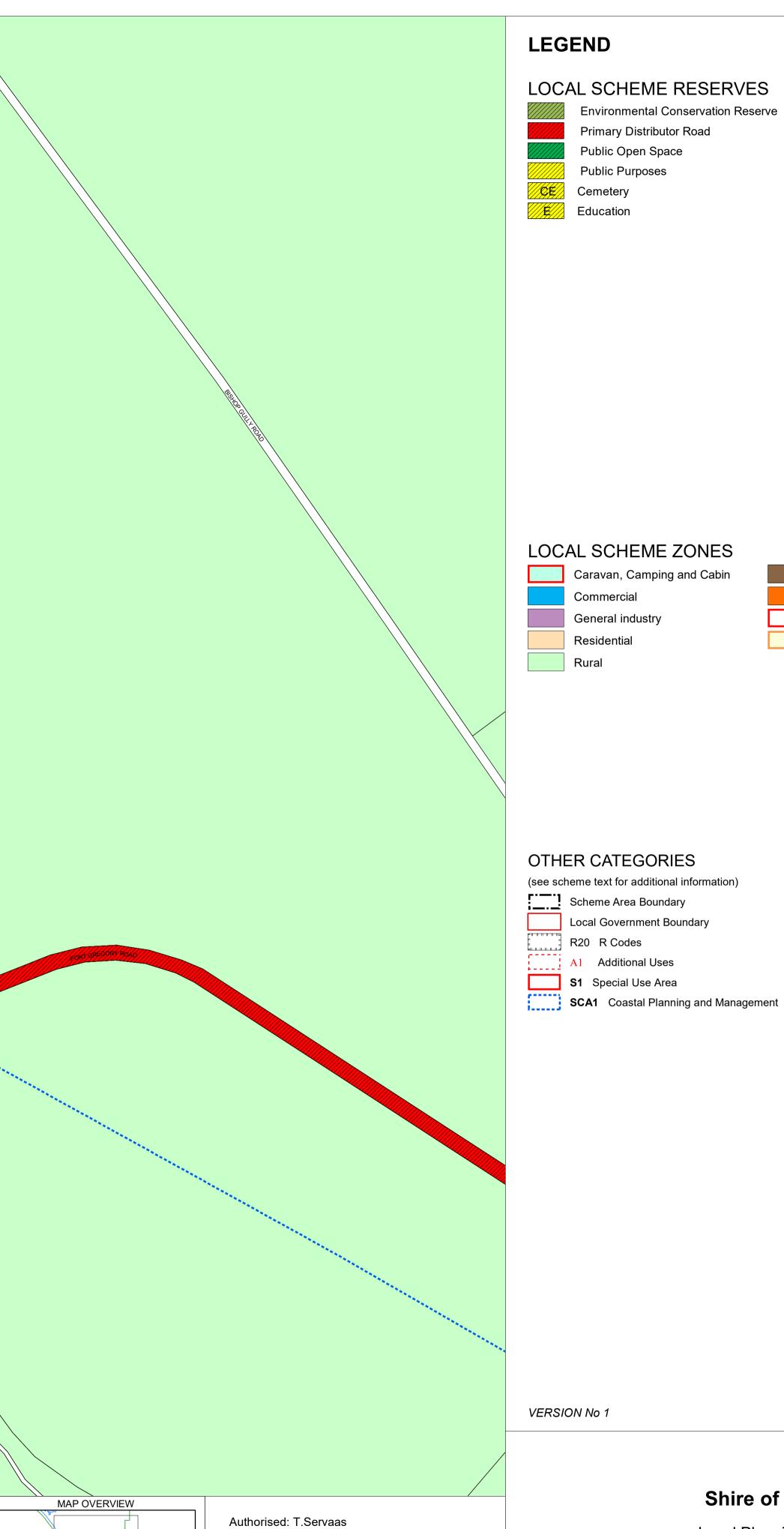


Produced by Data Analytics, Department of Planning, Lands and Heritage.

Shire of Northampton

Local Planning Scheme No. 10 (District Scheme)




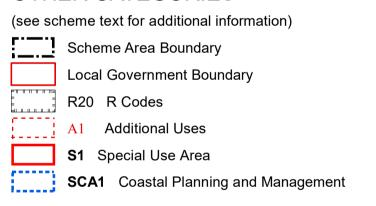



LOCAL SCHEME RESERVES

Primary Distributor Road









Shire of Northampton

Local Planning Scheme No. 10 (District Scheme)

G.Gazette: Friday, 6 January 2012 Local Planning Scheme Map No. 9 of 14 MAP: Port Gregory Townsite Locality East

Plot Date: 02 January 2024

Emergency Services Government Services Heritage

Infrastructure Services Medical Services

SCA6 Horrocks Development Area **SCA2** Moresby Range Landscape Protection **SCA3** Public Drinking Water Source Protection **SCA4** Town Centre Conservation SCA5 Wastewater Treatment Plant - Buffer

> No Zone Waterbodies