



Department of **Planning**, Lands and Heritage

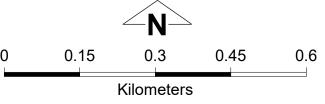
This electronic planning map has been prepared and made available for public inspection by the Western Australian Planning Commission pursuant to section 267B of the *Planning and Development Act 2005.* Whilst all care has been taken to accurately portray the original map, spatial data can be subject to modification over time. If you wish to use a copy of this map in any proceedings, a copy certified by the Commission (or its delegates) under section 267C is evidence of the contents of the electronic map or a part of the map. If you have questions about the publication or certification of a map, or suspect any omissions or errors in this electronic planning map, please advise the Department of Planning, Lands and Heritage at spatialdata@dplh.wa.gov.au

Land Information Authority (WALIA) trading as Landgate. Copyright in the location information data remains with WALIA. WALIA does not warrant the accuracy or completeness of the location information data or its suitability for any particular purpose.

Produced by Data Analytics, Department of Planning, Lands and Heritage.

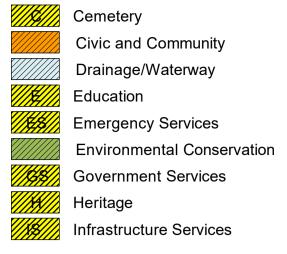
Shire of Esperance

Local Planning Scheme No. 24 (District Scheme)



LEGEND


LOCAL SCHEME RESERVES





LOCAL SCHEME ZONES

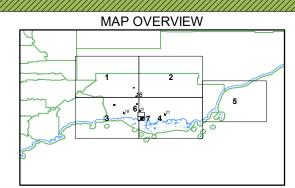




OTHER CATEGORIES

(see scheme text for additional information)
Scheme Area Boundary
Local Government Boundary
R20 R Codes
A1 Additional Uses
R1 Restricted Uses
RR1 Rural Residential Area
RS1 Rural Smallholdings
SU1 Special Use Area
SCA4 Special Control Area - Environment
SCA1 Special Control Area - General
No Zone
Waterbodies

VERSION No 1



Authorised: T.Servaas Plot Date: 01 March 2024

G.Gazette: Wednesday, 2 August 2017

Local Planning Scheme Map No. 17 of 21 MAP: Cascade Townsite

Shire of Esperance Local Planning Scheme No. 24

(District Scheme)

Local Distributor Road Primary Distributor Road Public Open Space

Rural Residential

Rural Smallholding