

Produced by Data Analytics, Department of Planning, Lands and Heritage.

If you have questions about the publication or certification of a map, or suspect any omissions or errors in this electronic planning map, please advise the Department of Planning, Lands and Heritage at spatialdata@dplh.wa.gov.au

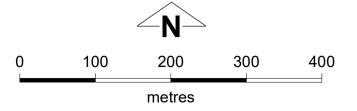




City of Cockburn

Town Planning Scheme No. 3

(District Scheme)



HOPE VALLEY - WATTLEUP **REDEVELOPMENT AREA**

MAP OVERVIEW
 10
 11
 12
 13
 18

 14
 15
 16
 17
 18
 21 22 23

Authorised: T.Servaas

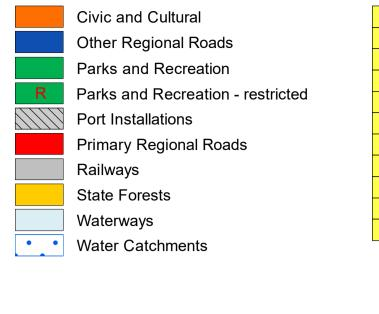
Plot Date: 22 April 2024

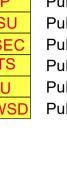
G.Gazette: Friday, 20 December 2002

Town Planning Scheme Map No. 20 of 23 MAP: Henderson Locality South

LEGEND

REGION SCHEME RESERVES (MRS)






LOCAL SCHEME RESERVES


	Lakes and Drainage	
	Local Road	
	Parks and Recreation	
	Public Purposes : Civic	
AG	Public Purposes : Dept of Agriculture	
X S	Public Purposes : Fire Station	
<u>/\$\$/</u>	Public Purposes : Gas Pipeline	

LOCAL SCHEME ZONES



Regional Cen
Residential
Resource
Rural
Rural Living
Special Use
Strategic indu

OTHER CATEGORIES



VERSION No 1

City of Cockburn

Town Planning Scheme No. 3 (District Scheme)

```
Public Purposes
      Public Purposes - Car Park
     Public Purposes - Commonwealth Government
     Public Purposes - High School
      Public Purposes - Hospital
     Public Purposes - Prison
     Public Purposes - Special Uses
     Public Purposes - State Energy Commission
     Public Purposes - Technical School
     Public Purposes - University
WSD Public Purposes - Water Authority of WA
```

```
OP Public Purposes : Oil Pipeline
            Revealed the second sec
            PS Public Purposes : Primary School
            WC Public Purposes : Water Corporation
            WP Public Purposes : Western Power
TE Public Purposes : Telstra
```

Centre

ndustry